# Cadastre 2014 A Vision on Future Cadastral Systems

# **CONTENTS**

- ABOUT FIG
- ENVIRONMENT FOR THE DEVELOPMENT OF CADASTRE 2014
- DEVELOPMENT OF CADASTRE 2014
- PRINCIPLES OF CADASTRE 2014
- EFFECTS OF CADASTRE 2014
- CONCLUSION

### ABOUT FIG

- founded in 1878 in Paris
- federation of > 100 national associations representing surveying disciplines
- UN-recognised NGO
- focus on the surveyors ability to response to social, economic, technological and environmental change and to meet the needs of society and environment

Level	General Business	Global Development Business
Strategic (goal setting)	Sound economic development	Sustainable development
Management (measures to meet strategy)	Company management	Land management (ressource management)
Administrative (business processes)	Administrative unit	Land administration
Operation (tools for documenting and monitoring)	<ul> <li>Accounting system</li> <li>accepted principles of bookkeeping</li> <li>reliable</li> <li>complete</li> <li>appropriate to needs</li> <li>adaptable to development</li> </ul>	<ul> <li>Cadastre</li> <li>accepted principles of documentation of rights/restr.</li> <li>reliable</li> <li>systematic</li> <li>approriate to needs and laws</li> <li>adaptable to development</li> <li>public</li> </ul>



#### A VISION FOR A FUTURE CADASTRAL SYSTEM

Jürg Kaufmann • Daniel Steudler

with the Working Group 1 of FIG Commission 7



July 1998

# Design of Modern Cadastral Systems

#### Modern cadastres are to:

- give reliable and complete information on the legal situation of land by taking into consideration all legal impacts on land;
- adapt to the changing needs of societies by flexible organizations and well defined information structures and data models;
- work straight forward and efficiently by making use of appropriate technology;
- achieve best practice and flexibility by bundling the strengths of the public and private stakeholders;
- be run at minimum cost for citizens and communities.

#### **Traditional Definition**

#### **Land Parcel**

A land parcel is a piece of land with defined boundaries, on which a property right of an individual person or a legal entity applies.

#### **Definition of Cadastre 2014**

# **Land Object**

A land object is a piece of land in which homogeneous conditions exist within its outlines. The legal land objects are described by the legal content of a right or restriction and the boundaries which demarcate where the right or restriction applies.

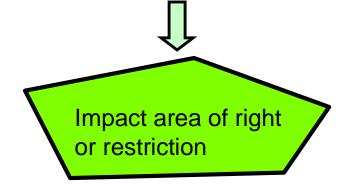
## The coming into being of a Land Object

#### **Process:**

A law defines the contents of rights or restrictions



According to the law, the outlines of the effect of the right or restriction is defined (usually on a map)

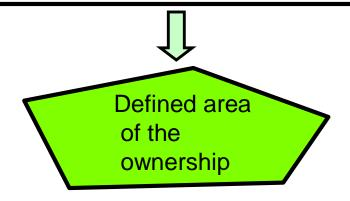


#### Example:

The right to own land is defined by the land code



The piece of land, where the right of an owner is in effect is fixed by an agreement between owners



# Relation man/land in Cadastre 2014 parcel object legal land object legal relation right Man/humankind subject rightful claimant

#### **Traditional Definition**

#### **Cadastre**

Cadastre is a methodically arranged public inventory of data concerning **properties** within a certain country or district, based on a survey of their boundaries.

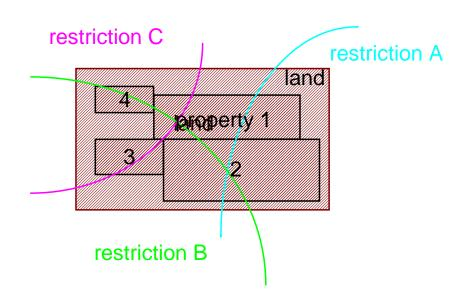
#### **Definition of Cadastre 2014**

#### Cadastre 2014

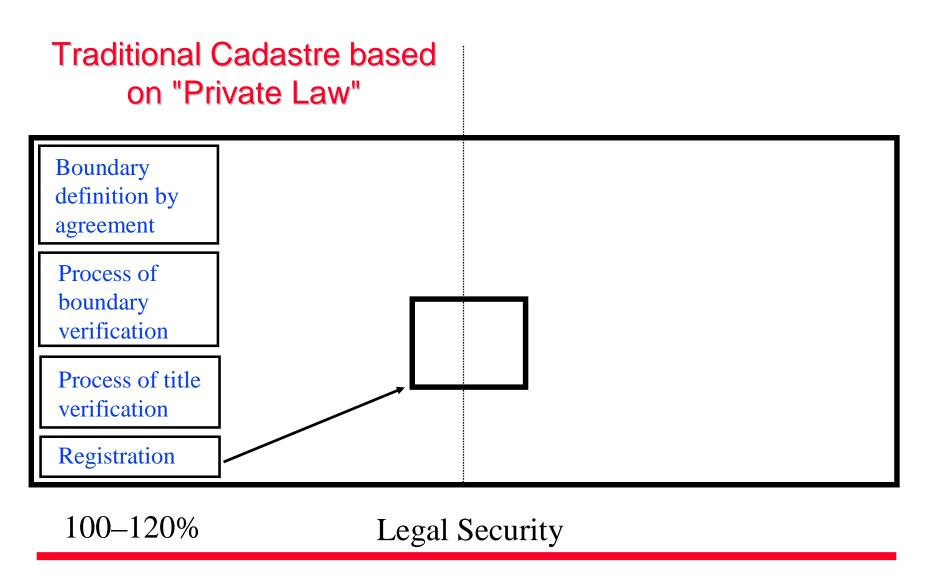
Cadastre 2014 is a methodically arranged public inventory of data concerning all **legal land objects** in a certain country or district, based on a survey of their bounda -ries

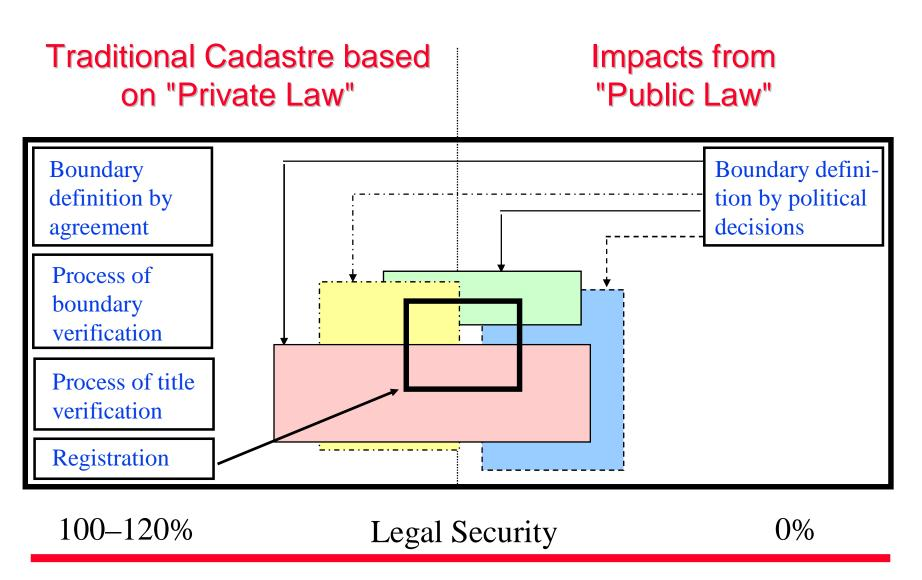
## Statement 1 on Cadastre 2014

Cadastre 2014 will show the complete legal

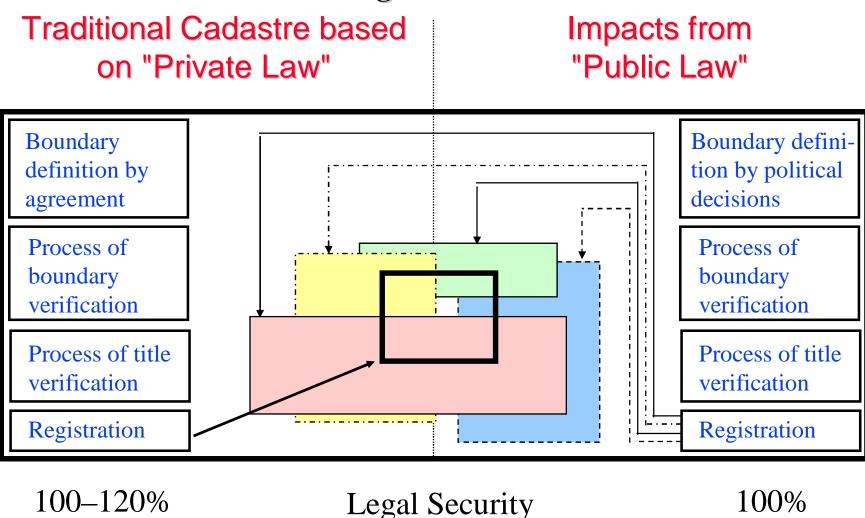


situation of land, including public rights and restrictions!

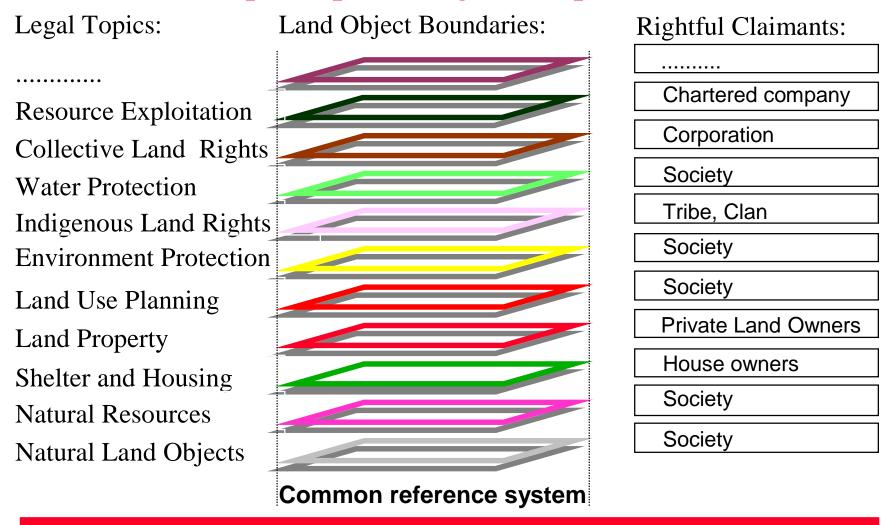




# Cadastre 2014 documenting "Private Law" and "Public Law"



# The principle of legal independence



# The effects of polygon overlaying

Building 24 is a land object in the information layer 'Constructions'

Parcel 125 is a land object of information layer 'Private Property'

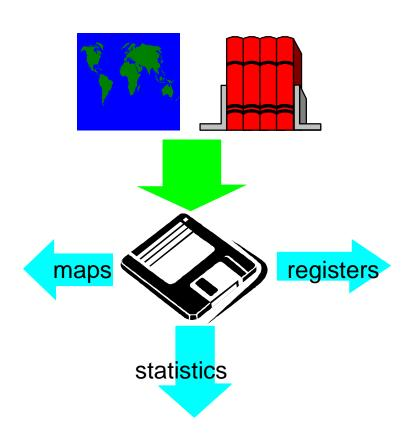
The relation between parcel 125 and building 24 is

found by 'cutting' the layers 'Private Property with 'Constructions'

725

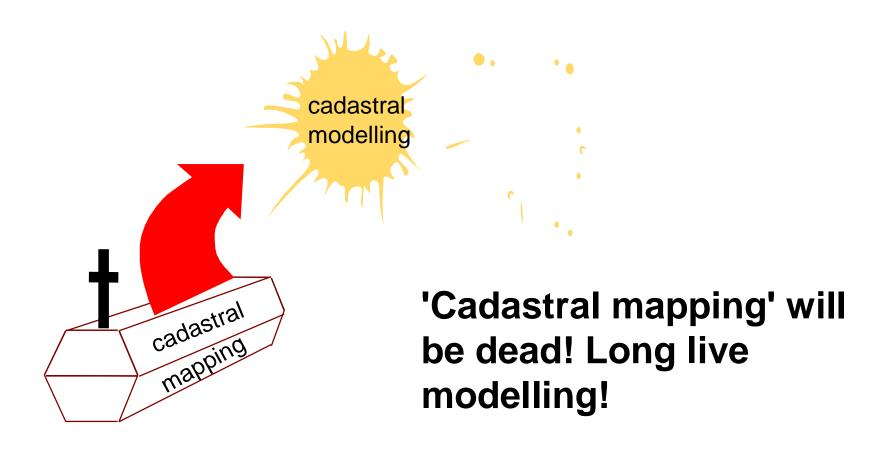
24

# Statement 2 on Cadastre 2014

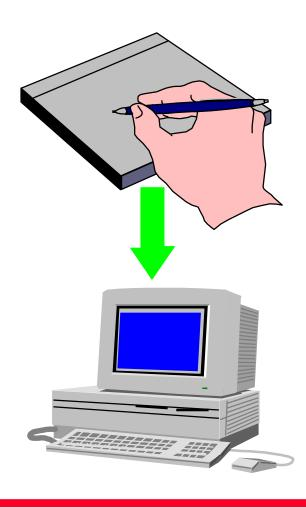


The separation between 'maps' and 'registers' will be abolished!

# Statement 3 on Cadastre 2014



# Statement 4 on Cadastre 2014

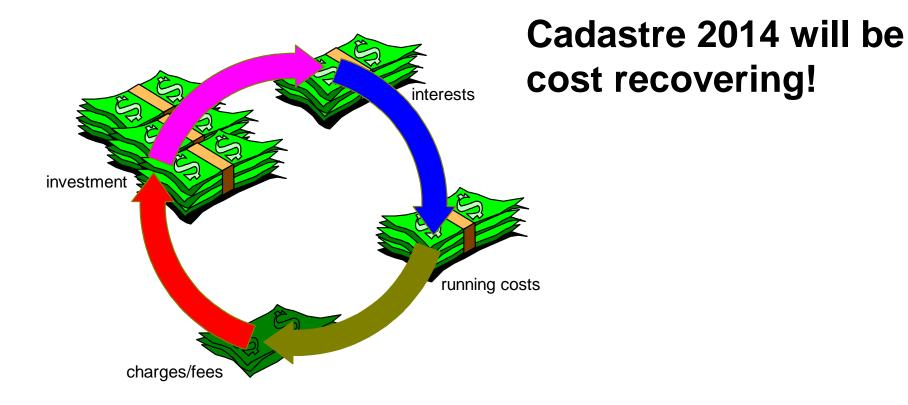


'Paper and pencil cadastre' will be gone!

# Statement 5 on Cadastre 2014




# Statement 6 on Cadastre 2014



# Contributions of Cadastres to Sustainable Development



Indisputable facts avoid fruitless discussions



Complete and reliable information prevents time consuming data acquisition exercises



Planned measures tested in the model prevent erroneous decisions

# Cadastre 2014 A Vision on Future Cadastral Systems

More information: www.swisstopo.ch/fig-wg71 or www.fig.net

Thank you for your attention!