

#### Contents

- 1. Concept of boundary registration.
- 2. City fire in Bergen in 2008
- 3. How to better meet the needs?

# Concept of boundary registration in Norway

#### The 1800s

• While neighbouring countries and elsewhere in central Europe made nationwide cadastral maps in the 1800s, this did not take place in Norway


# Boundary registration up to 1980


#### Rural areas

- Written descriptions by laymen
- Land consolidation maps

#### Cities and towns

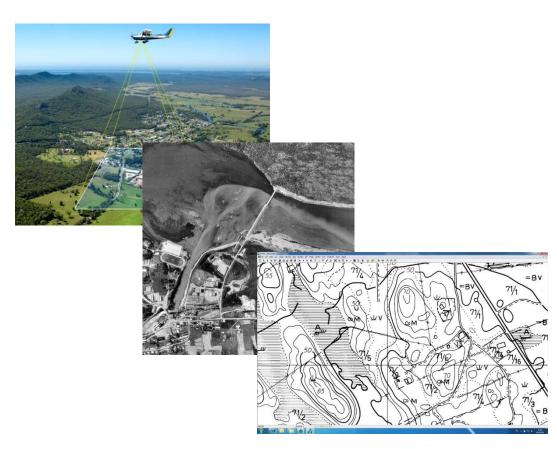
- Cadastral mapping
- Coordinates from latter 1920s





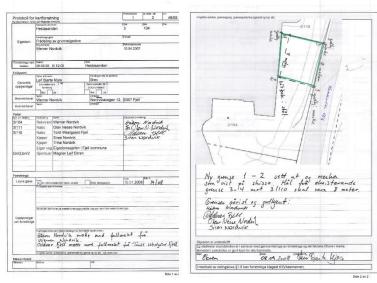
# Economic mapping project

- Cadastral mapping in rural areas firstly from 1960 in Norway
  - the Economic mapping project
  - triggered by the needs for land planning and control
  - Areal photogrammetry




### Cadastral reform1980

- Triggered by the economic mapping project
- Municipal surveying
- No authorization of municipal surveyors
- Strong focus on coordinates



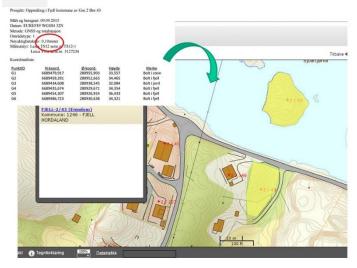
Village of the last of the las	1246	Fjell		MÅLE Om.		mecgre	vre jun
<b>Residence</b>				ल किस्तु का 7102 ह ब सका	ne. North (n.), de	70, ref. <b>u</b> .	
Málebrev	over						
Eigetorn	3	113	Fodow:	"Homms forest re for A app prompt of	og registrer nette register nutio og isens	lyse målebrev, ingstrev, som v keltener i grund ut når idags krit	trabar trabar
	Endoreme (ac Hest as a rece			Dat sam det com	ne gjelder mi odd i kolffor	Mateuvisch ge etningen er kr eglene art gier	HENNE Strik
dreed	72	n <sup>2</sup>			P 19 1111	against an yea	*20100
I samsvar	med delings	lova av 23.	juni 1978 er	det halde følg	jande for	rretning	
Dato for forced range	08.09.2008						
Décises	Womer Ners	bic.					
Shine	Leiv Bjaste N	jus					
Landing	Kart og deli	ngstanesing	ioren perser	ae grio, uni ori			
Underskri			or en persen				
		in seem	IOI EN SEISE	pussi			
Underskri			ioi en persei		,		
Underskri 883	RE (E-950 06.11,2008	Unavsair	o en pase	h ass	e ojes	sore § 4.2	
Underskri Boti Fjel GAB Region nger	RE (E-950 06.11,2008	Ursesatt Sge Osheri	or en paren	proces Let figs Tingly sing	e ojes	soreš 4.2	
Underskri Boti Fjel GAB Region nger	(C000 (C000 (6.11.2008	Ursesatt Sge Osheri	or en parea	proces Let figs Tingly sing	e ojes	Sove 5 4-2	1)
Underskri Boti Fjel GAB Region nger	(C000 (C000 (6.11.2008	Ursesatt Sge Osheri	or en parea	proces Let figs Tingly sing	e ojes	కరాజక్ష 4.5	0)




### Cadastral «renewal» from 2010


- Nationwide cadastral map
- Further strong focus on coordinates
- Delivery from municipal surveyor to registrar normally a list of coordinates
  - «External reliability 0,1 m»

rotokoli for	oppmålingsforretning	Prototots its 1	3 15/1823-1	Foreigninges gang: Inngátic arcalar, grennegung, grennejustering (gamal og my) elo	Side 2
gesticeloming	gelf frighted: Marikovinskup:			/ +2/1 /	23.0
	Africantination Trendereidvector	2	43		1
	5382 Skogeråg	-		Helen	The same
	Favor 2 at cond former inger				
tomái	Oppmälingsforretning over 2/43	Fireddfonder		Spelo	1
	Arne Kallestad	30.07.2016		9	
				1	
				16/10/10/10	
orretninga vart	07.09.2015/10.09.00 På stedet				
helden	97:39:2015:10:09:00 Palsiedet				
	Landricke: Marriaganid	lo Espaturo	Out of the same sweet	The state of the s	-
Varsting till partane	Leiv Bjarte Mjøs Brev Keineler i		20.08.2016	The state of the s	0.17
	Medicade 8 Vinitings:			2/46 16 1/10	1
Vedtak om utsatt Somræker				+21111	Na.
forsie nader oc	comete				
Des Day Japaner	Fortx# Ing tom:	Formos (Missi	actestad	- 1 - 1 - 1 - 1 - 1 - 1 - 1 - 1 - 1 - 1	
/43 /148	Rekvirent Arme Kallestad Nato Else Riegler	64. 0	i-C		
140	Nabo Arve Káre Tirevoll	y par pe	cyce		
1	Nato Kirsten Jorunn Tirevoll	Tirenol	- I.	7	100
4	Nabo Leif Johan Tirevall	The A	Everall	11.1.1.1.1.1.1.1.1.1.1.1.1.1.1.1.1.1.1.1	
/220	Nabo Statens Vegvesen	., ,		Urderkiken partar var ved formetning	a einig
				at grennene for gov. 2 box 43 foly	
				1-2-3-4-5-6-7-1, som vist po st	usse eve
				I problet 2.4 of 5 out det funce obs	
				kirs. Punkta Leg 7 vact rehenstmen	+ otter
ikje versta perte	E Retrible   Guingsving			i shylddelengs forme fran g. Punket 3 dan	det ska
nc. cer ,wesaw	Juliana Garagiana			von merhestern vart age selementer	
				mol. Punteta 1, 2, 3, 4, 5 of 6 shall	merbust
					Lemmas +
Delingslayva	- · · · · · · · · · · · · · · · · · · ·		Sisk re	retigiol for pun let 6. Holma: Sign hos	in falsier
gjeve	An prieristroskoldut Busic schulict (Etter delleg Promingre-delument (pokurpentagor ser hilmakter og Eksonolik)			0. 1.1.	1 87
	Fullmaret for Arra Travall	tol heif lineve	u	Grenser gothyurt: Acre Kallertal	
				100 m. 500 mll	
				Octor M Windrall	
				Ober Russe	
Forenvirga				Styraren si underskoft	
				Fig stadfestar at protokolien or I samsvar med discromfanting by tomotolising on delifektivker	Share make
				og seniflutter, er undersete for del benerte sessio. Inmeddet i protokolten er gjort kjent for all flag	e frammatie
				Transported 7.92015 Ventrant	1921
	regista untura, processora, greezerantidos spessos op ny aktor	çii meste sido		I medheld av matrikkellova §46 kan oppmälingsforretninga påklegast til fylkesmann	J
				ground at the second and the second	m.



#### Case Skuteviksboder






#### Skuteviksboden













# Agreements on reconstruction are entered, based on survey certificates from 1914 and 1920



\*\* NY BETEGNELSE:

\*\*SKUTEVIK5BOD Nº 13.\*\*

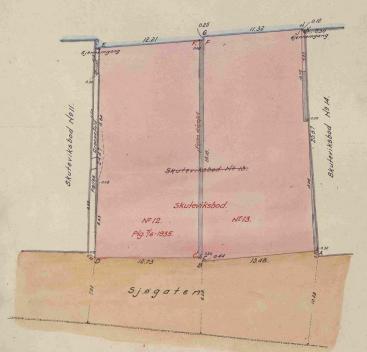
\*\*GNR. 167.\*\*

1:200

\*\*SNR 187.\*\*

\*\*Metar:

Skuteviksbugten.



Star 1920 don 28th Ollaber blev ifalge Varlangente as to west keyer whalf hartfarehing over Thulisiksbal 1014, der that intskilled fre etulevikeleat 10 10, 11. 12 mg 14. Carelingen sharinistrenetes as mig of Carollestel from lagded i becament of forky not of and saily dende ... Ved tuckningen mothe theoremen Tooks Obvald, der pomer the tertforchning as 4/3 1897 over Theteviks boder of 10. 11. 14, 14 ag 15 wed habymager as 1/2 1/08 m 1/6 1914 Sand chartfurthing or % 19, 4 over Thiswiksbod 12 13 idel hand applyshe om, at dischmanche minen skjotet til den northe That. Jan Everen as Chaleviks book 1216 mothe Mils tilsen som premoviste Kartfarnehung as 4/10 18to, ifalge horlken Drapefaltet wellow No Hay to the work falled me don't det ej som normere vorenche Imit behover 1216 Limen bioneme er folgonde: In osthige Take mot Jogahan fra 4 hil B 1326 - hellen Meter, bik og lyve Embrueter, fre B hi C 0.85= for ig offi Continueler of for Child 8.12" alle Meler, Ido Gentimeter Von sydlige Tiste mot Kinteriks bad 1º13 fra Dhil E 16.49= echo ag you Meter after ag ferte Continueder. Vin vestige The motogon for E he F 908" in here offe Continueder fra Fhil G O. 26 - Sicht og goe Continueder og for 6 he H 12.05 - balo Maker, Jun Centimater En nardlige Site mot det Knhovikbort 1:16 hilhorande duit my det med No 16 Falles Droapsefald for Hhl A 24. 04fire up have blefer fire og alli Continueter. Jaraving honvised he has Saamde that hoorpaa jo galon's Regularing on 12 1910 er indbegnet. Countourner, huis heal integior 543,80 - few hindre de he ay futr. atti d'indresedels tradualmeter be. holder Benowelson Tentevik 6 bad et 14.

NY BETEGNELSE: GNR. 167 BNR. 882 Kart 1. 10. 1985 SKUTEVIKSBOD Nº14. 1:200 SiGEM Skuteriksbod Nº 14. sjögaten

Intel Silvationskart.

#### Se eiendom

ra matrikkelen og grunnboken

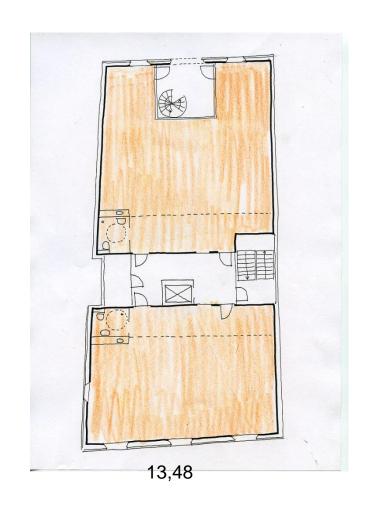


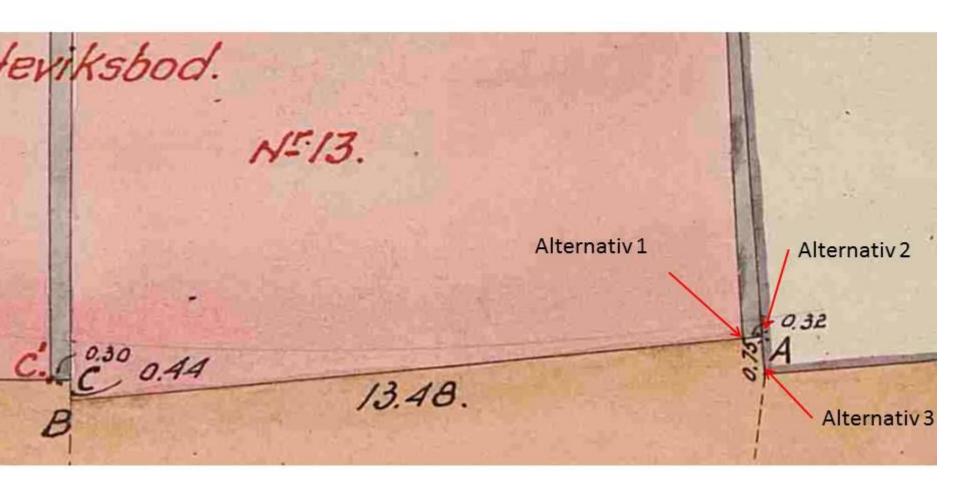
#### There are discussions



## New building planned on no. 13

- Disagreements occurs about how the building shall be positioned
- How «unravel the tangle» ?

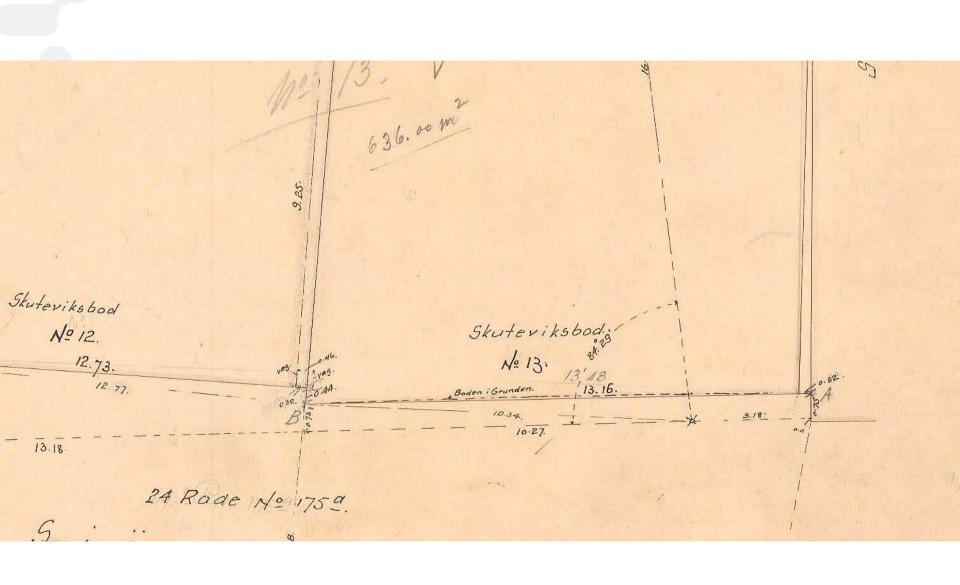


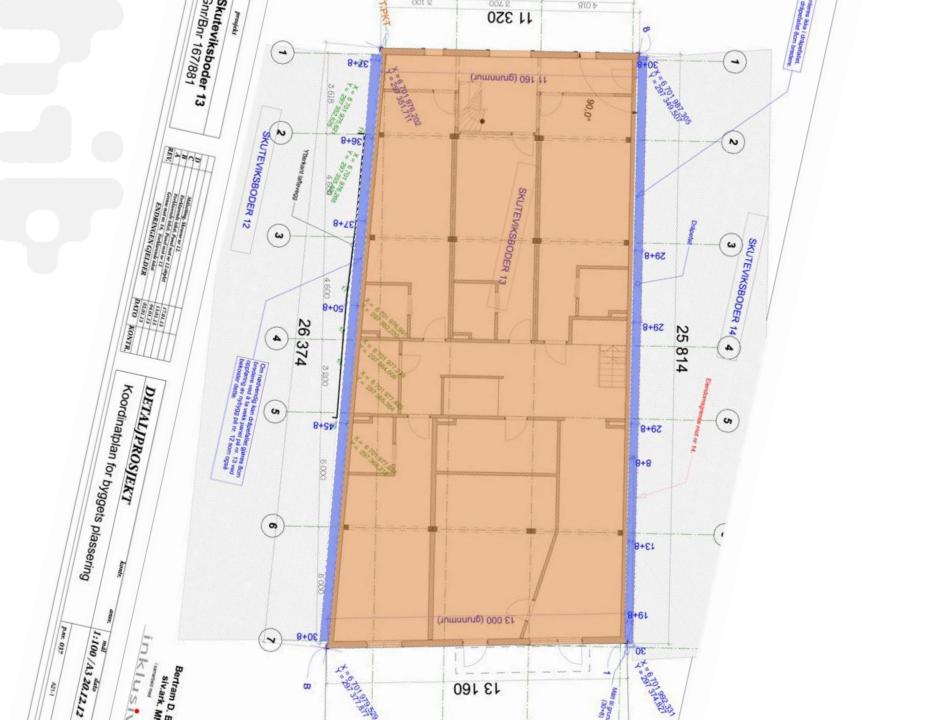


Kva er egentlig A – B?

# Bergen City Archives are searched for more detailed information







# There are new discussions about the widht of the plot towards the sea







#### The solution

# THE PARTIES AGREES ABOUT THE REBUILDING OG THE NEW BUILDING ON SKUTEVIKSBODER 13



Alternative: the courts

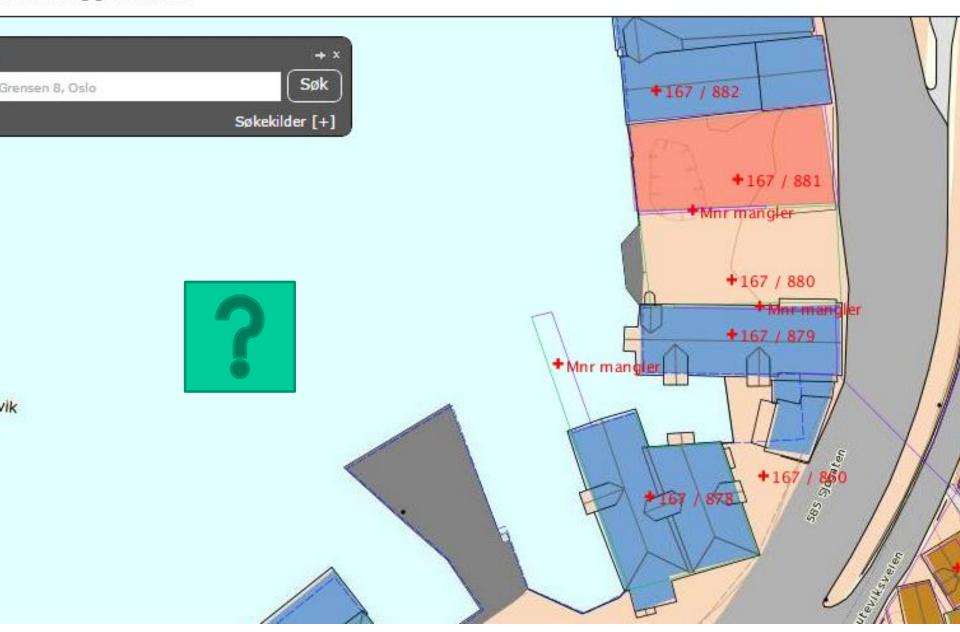


## 12.3.2014 – Recovered



#### Se eiendom

trikkelen og grunnboken



### How better meet the challenges



#### Discussion

- The case highlights the strong standing of the freedom to enter into contracts in Norway
- The solution was found in professional attitude and negotiations
- The cadastral map and its coordinates does not have sufficient quality for reconstruction of boundaries and positioning of buildings after fires in dense built areas
- Normally coordinates with accuracy 0,1 m will have sufficient quality in rural areas
  - But what if the coordinates are not correct?
- Coordinates as boundary evidence have clear limitations
  - There are no regulations in Norwegian law giving coordinates any legal significance, and coordinates have low evidentiary value in court; Rt-2000-1325
  - Accuracy of 10 cm is anyway not good enough where it is cramped for space and land values are very high (eg. in city centers)

# Finally

- We can better meet the challenges in the Norwegian cadastral system by strengthening the role of the surveyor, more than only to handle coordinates
- Is there also a need to return to the old ways of boundary documentation, by distances to local points like corners of houses, walls and other fixed points?

# Thank you!