







22-26 April, Hanoi, Vietnam





Report from Commissions

Winnie SHIU ACCO Representative (2019-2020)









22-26 April, Hanoi, Vietnam







ORGANISED BY











22-26 April, Hanoi, Vietnam





Commission 1 Professional Standards and Practice

Chair: Winnie SHIU









22-26 April, Hanoi, Vietnam

"Geospatial Information for a Smarter Life and Environmental Resilience"



WG1.1 International Ethical Standards

WG1.3 International Boundaries Making & Demarcation

- Review the Implementation of IES
- Work together with Task Force on SDGs, **UNSDG 16 Peace and Justice**













22-26 April, Hanoi, Vietnam

"Geospatial Information for a Smarter Life and Environmental Resilience"



WG1.2 Women in Surveying

- Link up the Women in Surveying Networks

Divarcity



Work together with Task Force on SDGs UNSDG 5 Gender















22-26 April, Hanoi, Vietnam

"Geospatial Information for a Smarter Life and Environmental Resilience"



Commission 1 Annual Meeting



Planning a
Workshop
on IES along
the Belt and
Road
Countries in
China 2019















22-26 April, Hanoi, Vietnam

"Geospatial Information for a Smarter Life and Environmental Resilience"



Commission 2 Professional Education

Chair: David Mitchell

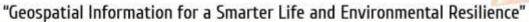








22–26 April, Hanoi, Vietnam





Commission 2 - Effective professional education builds the knowledge needed to achieve the SDG targets:

- New Strategic Alignment with UN-GGIM Academic Network on shared Research, Teaching, Training, and Learning activities.
- Innovative learning and teaching
 - Working Group WG2.2 Innovative Learning and Teaching presentations on the best examples in curriculum development, core
 competencies, teaching methods, and the use of technologies.
- Understanding different student learning styles and strategies
 - Young Surveyors Network / WG2.3 Learning styles in surveying education – GLOBAL questionnaire to Young Surveyors & students.









22-26 April, Hanoi, Vietnam

"Geospatial Information for a Smarter Life and Environmental Resilience"



Commission 2 and capacity building

- Working Group 2.1 Developing Academic Networks (Dimo Todorovski).
- WG2.1 and the FIG Capacity Development Networks, working together to support regional knowledge sharing
- By strengthening academic networks to share knowledge and experiences.
- Working with other Commissions and Organisations (FAO, GLTN, UN-GGIM).
- Bringing the best of FIG events and knowledge to regional







22-26 April, Hanoi, Vietnam

"Geospatial Information for a Smarter Life and Environmental Resilience"



Commission 2 activities

- Commission 2 sessions:
 - FAO/FIG Academic Forum on the VGGTs continued this important partnership.
 - TS04B: Enhancing Surveying Academic Networks high level of interest.
 - TS05B: Innovation in Surveying Pedagogy and Curriculum really nice presentations on innovative teaching.
 - TS06B: Professional Development Experiences and Pathways exploring the big issues facing our professionals.
- **Commission 2 meeting** great discussion on our teaching experiences.
- **Commission 2 dinner** great discussion on our teaching experiences.
- Lots of sessions and workshops planned for Amsterdam!









22-26 April, Hanoi, Vietnam





Commission 3 Spatial Information Management

Chair: Hartmut Mueller









22-26 April, Hanoi, Vietnam

"Geospatial Information for a Smarter Life and Environmental Resilience"



Commission 3 Launching of FIG Publication no 73 on Crowdsourcing and VGI





- Chaired by Prof Abbas Rajabifard, Chair of UN-GGIM Academic Network Academic Network
- Open discussion with authors
- Great interest of the audience in hardcopies signed by the authors









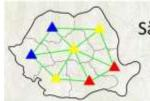




22-26 April, Hanoi, Vietnam

"Geospatial Information for a Smarter Life and Environmental Resilience"





Săptămâna Geodeziei Românești Romanian Geodesy Week

> 23 – 28 September, 2019 Cluj-Napoca, Romania











FIG COMMISSION 3 Annual Workshop 23 – 26 September, 2019



"Advances in Geodata Analytics for Smart Cities and Regions"

together with "Life Sciences for Sustainable Development" 26 - 28 September, 2019, Cluj-Naboca, Romania

"Geodesy, Geomatics and Property Valuation"











22–26 April, Hanoi, Vietnam





Commission 3 Achievements and Opportunities

- Six dedicated Technical Sessions related to Commission 3, several Inspirational and Co-related Sessions, well attended, healthy discussions
- Stronger presence of Commission 3 in the Asia Pacific region, Australian chair of WG 3.1 Kevin McDougall, connection with Surveying & Spatial Science Professions, Australia
- UN-GGIM, identified cooperation in Commission 3 Terms of Reference with Prof Abbas Rajabifard, Chair of UN-GGIM Academic Network
- Cooperation and alignment with new FIG Task Force on achieving the UN SDG's
- Continued Annual Commission Workshops to bring together delegates, to gather information for future publication by FIG Congress 2022









22-26 April, Hanoi, Vietnam

"Geospatial Information for a Smarter Life and Environmental Resilience"



Commission 4 Hydrography

Chair: Mohd Razali Mahmud









22-26 April, Hanoi, Vietnam





FIG Commission 4 (Hydrography)

 Existing collaboration with IHO/IFHS









22-26 April, Hanoi, Vietnam





FIG Commission 4 (Hydrography)

Seminar on Maritime Surveying
 9 May 2020

FIG Working Week 2020, Amsterdam









22-26 April, Hanoi, Vietnam





FIG Commission 4 (Hydrography)

- Invitation to IHO Secretariat as Keynote Speaker
- Joint Technical Session with IHO/IFHS

FIG Working Week 2020, Amsterdam









22-26 April, Hanoi, Vietnam





FIG Commission 4 (Hydrography)

 FIG Commission 4 (& YSN) Annual Meeting and International Seminar, November 2019, Kuala Lumpur, Malaysia









22-26 April, Hanoi, Vietnam





Commission 5 Positioning and Measurement

Chair: Dan Roman









22-26 April, Hanoi, Vietnam

"Geospatial Information for a Smarter Life and Environmental Resilience"



Sessions

- There were six core sessions
- All well attended 40 plus in each
- Inspiring dialogue and questions all reinforcing the importance of positioning and measurement
- NavXperience Award presented for best peer reviewed paper in Commission 5











22-26 April, Hanoi, Vietnam

"Geospatial Information for a Smarter Life and Environmental Resilience"



Collaboration is key to success

- IAG/IGS will implement models and tools of future positioning and measurement
 - Established liaison with IGS
 - IGS meets with future FIG WW
- UN-GGIM/UN-SCoG are defining how these will be implemented in Nations
- FIG must engage with them to understand what comes next













22-26 April, Hanoi, Vietnam









Reference Frames in Practise Seminar and BELS+ Training













RFIP – Working Week 2019:

•39 Attendees – 7 UN-OOSA Sponsorships – 8 Vietnamese Attendees















22-26 April, Hanoi, Vietnam

"Geospatial Information for a Smarter Life and Environmental Resilience"



Commission 6 Engineering Surveys

Chair: Maria Joao Henriques









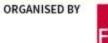
22-26 April, Hanoi, Vietnam















THE SCIENCE OF WHERE





22-26 April, Hanoi, Vietnam

"Geospatial Information for a Smarter Life and Environmental Resilience"



WG 6.3 - UAV in Surveying

UAV in construction sites, visual inspections and displacements monitoring



UAV for boundary detection









22-26 April, Hanoi, Vietnam

"Geospatial Information for a Smarter Life and Environmental Resilience"



WG 6.3 – UAV in Surveying



UAV in construction sites, visual inspections and displacements monitoring



Chair Hans Ni

UAV for boundary detection













22-26 April, Hanoi, Vietnam





3 Technical Sessions

1Joint Technical Session











22-26 April, Hanoi, Vietnam

"Geospatial Information for a Smarter Life and Environmental Resilience"



Commission 7 Cadastre and Land Management

Chair: Daniel Paez









22-26 April, Hanoi, Vietnam

"Geospatial Information for a Smarter Life and Environmental Resilience"



- 10 sessions
- 4 co-hosted sessions with other commissions
- 3 special meetings
- 1 social dinner
- 1 site visit to Hanoi registration office
- Many information discussions













22-26 April, Hanoi, Vietnam

"Geospatial Information for a Smarter Life and Environmental Resilience"









lan

Special invitees of the Commission provided a positive and dynamic environment in Hanoi









22-26 April, Hanoi, Vietnam

"Geospatial Information for a Smarter Life and Environmental Resilience"



Work Plan and proposed implementation strategies

- Sustainable Development goals (SDGs) and the cadastre template
 - work cooperatively with UN, WorldBank and the other efforts
- Digital twin and smart 3D cadastre information:
 - build capacity among FIG members, continue collaboration with Commission 3
- Fit-for-purpose:
 - explain, discuss, consolidate
- Urban challenges
 - explore deeper the issues for low income population, keep cooperating with commission 8 and 9.













- Korea Annual meeting
 - 5-9 August 2019
 - Planning well undergo
 - Significant interest to make it a regional meeting
 - Looking cooperation with regional associations

We are looking forward for our annual meeting in Korea and Amsterdam WW 2020



- Amsterdam 2020 WW
 - Planning a site visit to Kadaster
 - Flag the water topic of the conference to our members
 - Change the format of FFP sessions into more stakeholder discussions and consultation
 - Exploring the possibility of a SDGs land administration Declaration during the working week



22-26 April, Hanoi, Vietnam

"Geospatial Information for a Smarter Life and Environmental Resilience"



Commission 8 Spatial Planning and Development

Chair: Marije Louwsma









22-26 April, Hanoi, Vietnam

"Geospatial Information for a Smarter Life and Environmental Resilience"



Highlights of FIG WW Hanoi – commission 8

- Well attended sessions for example on **SMART** cities and urban-rural continuum (joint session of commissions 7/8/9)
- Fruitful discussion with input from Asian countries in special session with FAO about spatial planning and tenure (VGGT's)
- Field visit to General Department of Land Administration (organised by commission 7)
- First results of Working Group GIS tools for spatial planning were presented at commission meeting













22-26 April, Hanoi, Vietnam





Upcoming events Commission 8

- Sustainable Development Goals: Land Governance for Equivalent Living and Working Conditions in Urban and Rural Areas;
 - Qingzhou, China, 16-17 May 2019
- How can Land Management in Rural Areas can Contribute to Archive SDG's Qingzhou, China, 20-21 May 2019
- Joint workshop with commission 3, Romanian surveying week, and Life Sciences for Sustainable Development conference
 - Cluj-Napoca, Romania, 23-27 September 2019
- Joint workshop with LANDNET about rural development and land mobility Galicia, Spain, November 2019









22–26 April, Hanoi, Vietnam





Cooperating with

- LANDNET
 - a network about rural development and land consolidation with a geographical focus on Europa and Central Asia
- Food and Agriculture Organisation (FAO)
 focus on food security, spatial planning and land policy tools
- Various universities in commissions' working groups
- Global Land Tool Network (GLTN)









22-26 April, Hanoi, Vietnam

"Geospatial Information for a Smarter Life and Environmental Resilience"



Commission 9 Valuation and the Management of Real Estate

Chair:

Ben Elder (represented by Steven Nystrom)









22-26 April, Hanoi, Vietnam

"Geospatial Information for a Smarter Life and Environmental Resilience"



Commission 9 – Valuation & Management Of Real Estate

- Planning stage for Events & Continued Cooperation:
 - Joint FIG Comm 9 / IAAO Conference Copenhagen 2020
 - Cooperation with UNGLTN, UNECE WPLA, & the World Bank
- Strong interest in new WG's such as Mass Valuation, Country Level RE Market Engagement, & Land Value Capture
- Working Groups
 - Working group 9.1 Urban Challenges (joint Working Group with commission 7 and 8)
 - Working group 9.2 Valuation of Informal land & property
 - Working group 9.3 Ensure valuation/appraisal remains relevant through the 4th Industrial Revolution and is key to achievement of UN SDGs

















22-26 April, Hanoi, Vietnam

"Geospatial Information for a Smarter Life and Environmental Resilience"

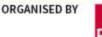


Commission 9 – Valuation & Management of Real Estate

Cooperation with & completion of the GLTN / FIG / UNHABITAT "Valuation of Unregistered Land a Policy Guide" & further expansion of the work to a manual is currently planned and will shortly commence.



- Nearing completion of the UNECE WPLA / FIG "Guidelines for the Formalization of Informal Constructions in the Europe" book.
- This publication is in the final stages before release to our partners for comments, editing, graphics & production.











22-26 April, Hanoi, Vietnam

"Geospatial Information for a Smarter Life and Environmental Resilience"



Commission 9 – Valuation & Management of Real Estate

New Commission 9 Ride Sharing Program & App. in Hanoi !! (not really)

Continued engagement with the challenges & and unique strengths of our member associations makes us strong and keeps us relevant!













22-26 April, Hanoi, Vietnam

"Geospatial Information for a Smarter Life and Environmental Resilience"



Commission 10 Construction Economics and Management

Chair: Alan Muse









22-26 April, Hanoi, Vietnam





Highlights of FIG WW Hanoi – Commission 10

- Well attended sessions, for example, on **Digital** Construction where there was a good debate on the papers presented
- Particularly good liaison with quantity surveying representatives from African member associations including Nigeria and Ghana
- Identified SDG's relevant to commission 10 and held an engaging discussion on the planned workstreams









22-26 April, Hanoi, Vietnam





Upcoming events commission 10

 Planned meeting in London in November 2019 to discuss emerging workstreams



ORGANISED BY







22-26 April, Hanoi, Vietnam





Cooperating with

- International Cost Engineering Council
- Pacific Association of Quantity Surveyors
- Council of Construction Economists in Europe
- African Association of Quantity Surveyors
- World Bank
- United Nations









WORKING WEEK 2020

10-14 MAY

Smart surveyors for land and water management









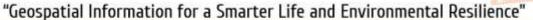








22-26 April, Hanoi, Vietnam





End of Report from Commissions

Thank you for your attention





