FIG WORKING WEEK 2023

28 May - 1 June 2023 Orlando Florida USA

Protecting Our World, Conquering New Frontiers

Management in Indonesia

Refi Rizqi RAMADIAN, Sheilla Ayu RAMADHANI, I Gde Witha ARSANA, Agus Wahyudi KUSHENDRATNO, Virgo Eresta JAYA

Ministry of Agrarian Affairs and Spatial Planning/National Land Agency



G Working Wee

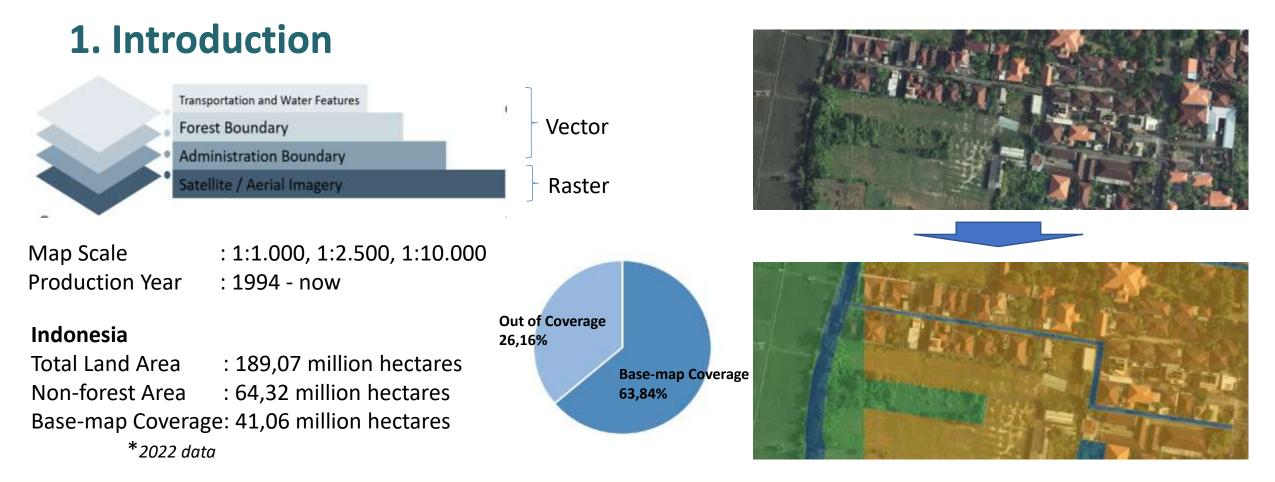




Diamond Sponsors



Protecting Our World, Conquering New Frontiers





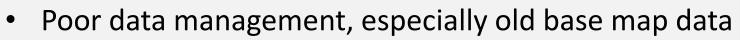




Protecting Our World, Conquering New Frontiers

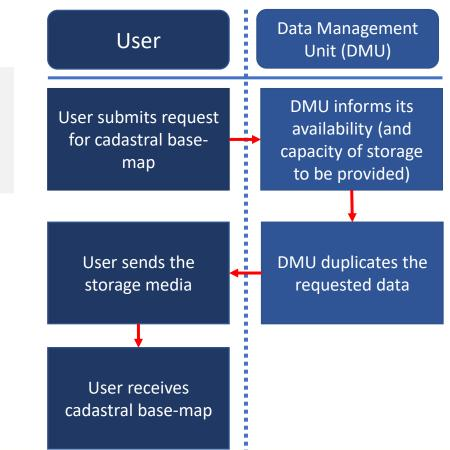
2. The problem

Base-map data exchange



- Many data storages are damaged and lost
- Inefficient data publication and delivery











NTERNATIONAL FEDERATION

FIG WORKING WEEK 2023

28 May - 1 June 2023 Orlando Florida USA

Protecting Our World, Conquering New Frontiers

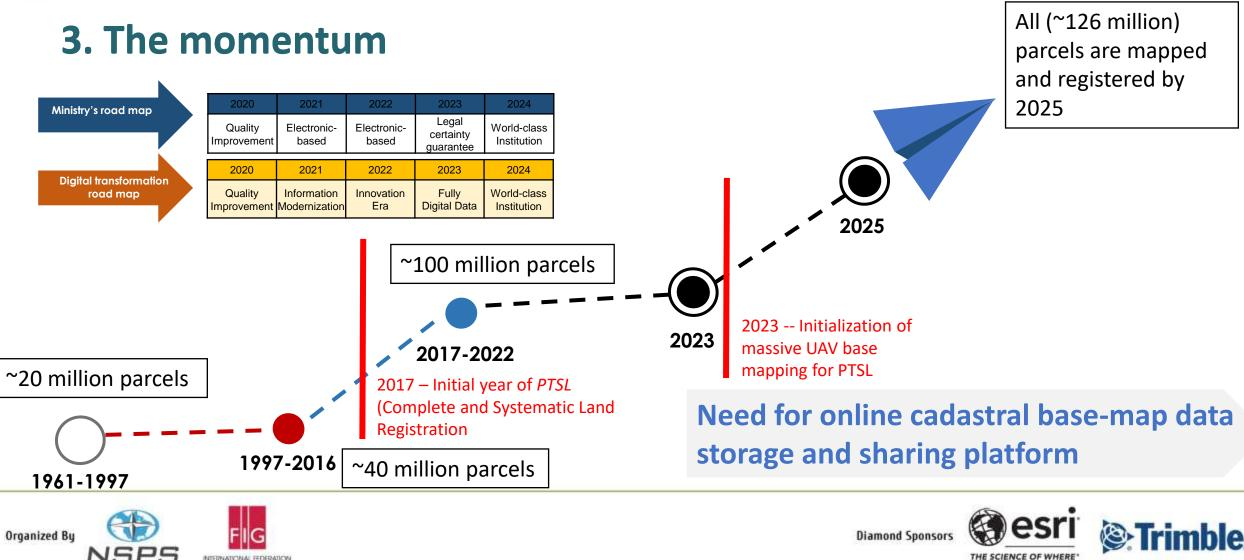




FIG WORKING WEEK 2023

28 May - 1 June 2023 Orlando Florida USA

Protecting Our World, Conquering New Frontiers

4. What we have done

- Build base-map module, along with surveyor, equipment, and forest boundary module, as infrastructure database system
- Serving as data repository, data are stored in their original format (*tiff)

Evaluation

- Data are hardly displayed and accesed
- Low-rate data transfer of storage server
- Handling raster images is difficult as we deal with large data

Redesign database management





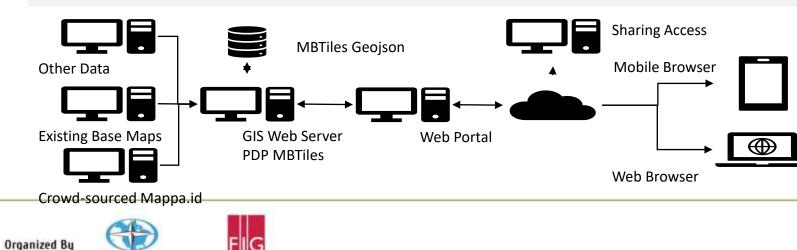


Protecting Our World, Conquering New Frontiers

4. What we have done

- Rebuild the base map module to enhance data rendering and delivery in 2022
- Process base map data into tile images (MBTiles)
- Embedded metadata (year, resolution, accuracy)
- Crowd-sourced map (Mappa.id)

AUTERNATIONAL FEDERATION

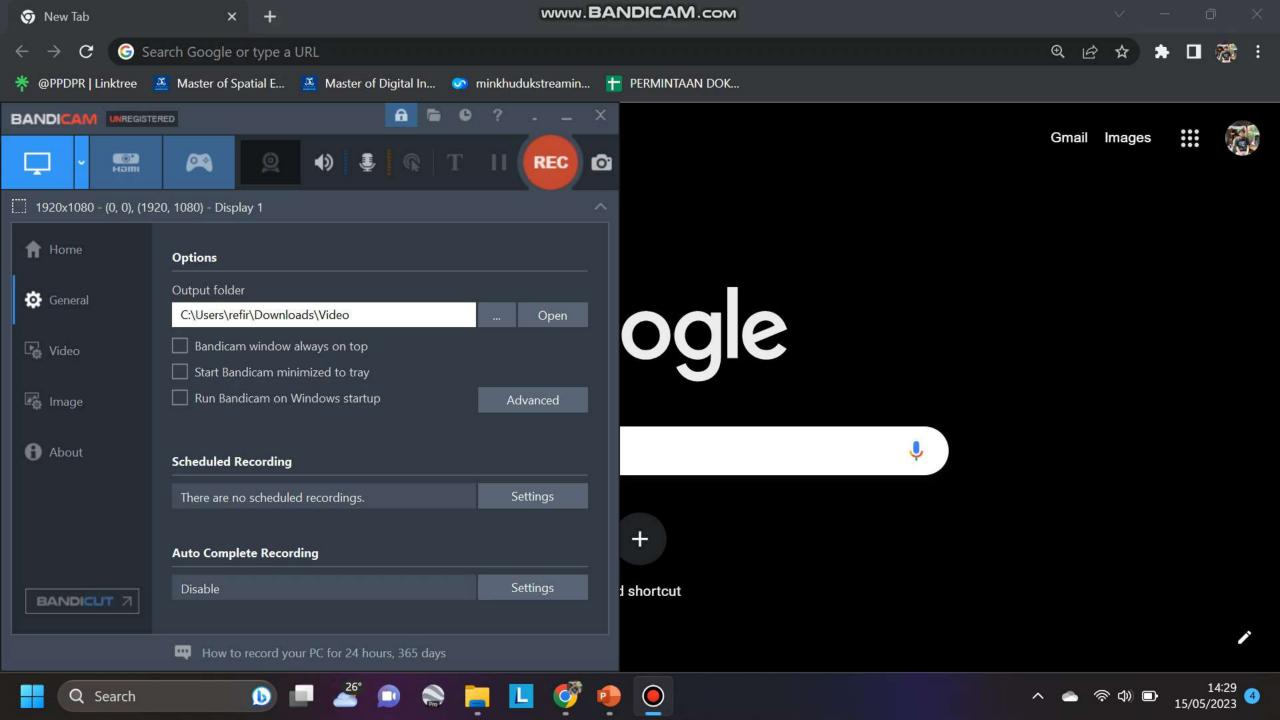


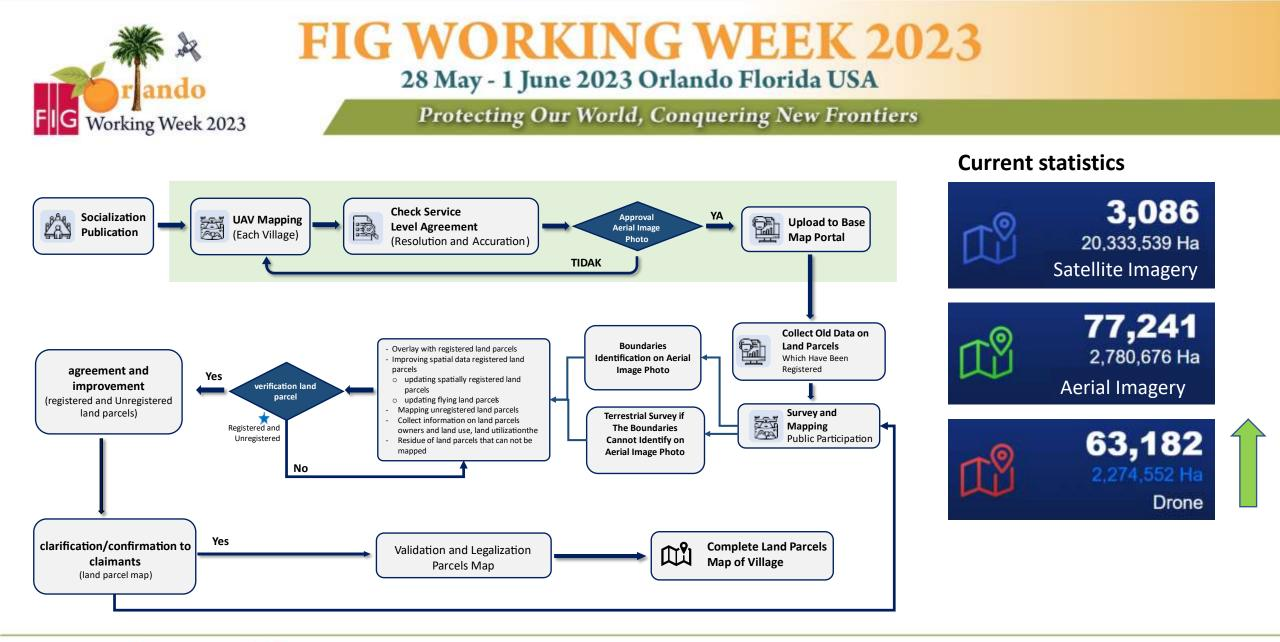
Tile-image specifications

File format	.mbtiles	
Number of		
bands	3 (RGB)	
Mbtiles		
format	.jpg (75%)	
Type of		Zoom
Imagery	Resolution	Level
Imagery Orthophoto	Resolution	Level
• •	Resolution	Level
Orthophoto	<0.25 m	Level 16 – 21
Orthophoto (aerial imagery)		
Orthophoto (aerial		

Diamond Sponsors











Protecting Our World, Conquering New Frontiers

5. Development plan

- Keep the platform running smoothly to support the land registration program
- Continue creating MBTiles for old data
- Deployment of cloud server storage
- Sharing using API service
- 3D visualization







Protecting Our World, Conquering New Frontiers

6. Summary

- Digital transformation has driven many changes in cadastral base map management.
- Digital cadastral base-map management has provided a useful tool to support the acceleration of land registration in Indonesia



