

FIG WORKING WEEK 2023

28 May - 1 June 2023 Orlando Florida USA

Protecting Our World, Conquering **New Frontiers**

Standards update - RICS

Nigel Sellars FRICS James Kavanagh MRICS














FIG WORKING WEEK 2023

28 May - 1 June 2023 Orlando Florida USA

Protecting Our World, Conquering New Frontiers

- Background on RICS approach to standards development
- Update on International Standards
- Update on Land & Valuation Standards
- Update on Geospatial Standards
- Technology
- Liasion with ISO TC211 (UK)











The role of a professional body in the modern day

RICS' work supports **four key objectives**, against a backdrop of unprecedented challenge and opportunity for the built environment:



- Upholding public confidence and maintaining the responsibilities of being a regulator
- Providing support, engagement and advocacy for its members
- Providing valued support to help professionals be the best they can
- Contributing to the advancement of society through thought leadership and expert commentary

These mutually support one other, but can also conflict in certain situations, so critical elements are essential to ensure regulatory role is safeguarded:

- Organisational Culture
- Governance oversight and strategy for core public interest functions
- Operational separation of functions with high sensitivity
- Defined funding model for regulation



What outcomes does our work support?

We equip the profession, in the public interest, to support the following outcomes:



Clients and public have confidence in a well-regulated profession, founded on ethical principles



environmentally sustainable mgt of land & the built environment



optimal asset
value for owners
& occupiers of
real estate



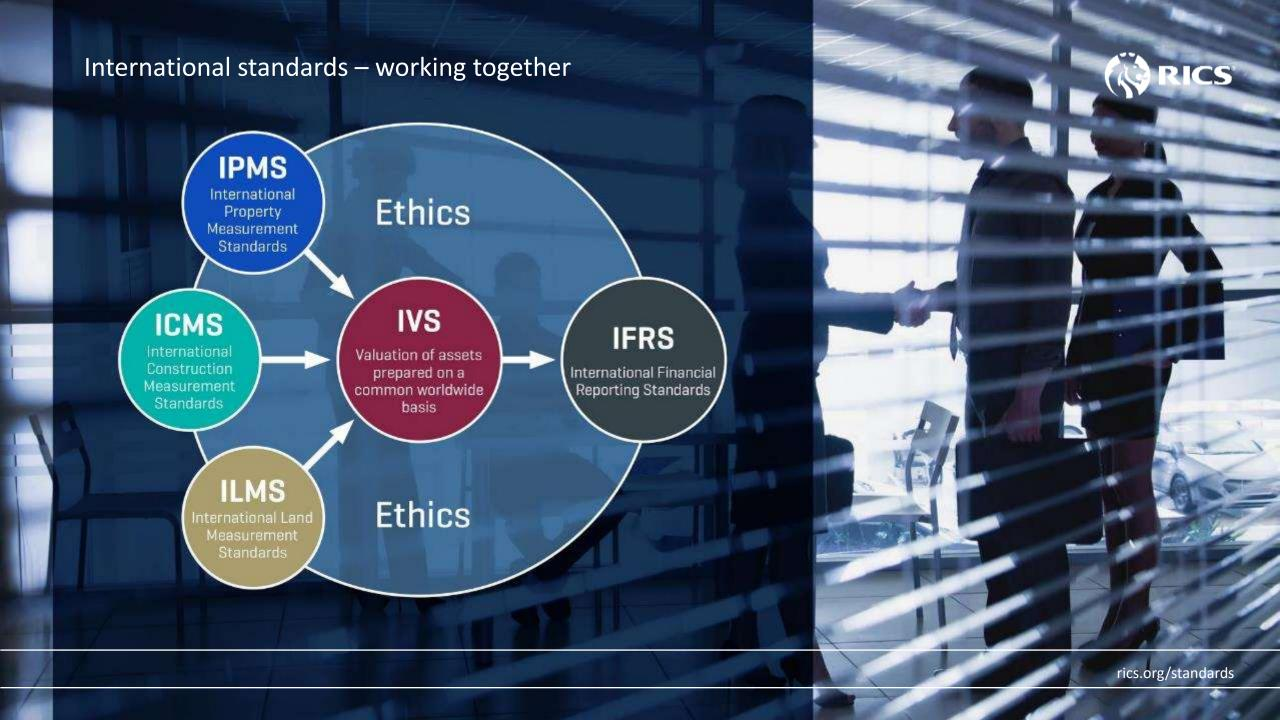
transparent,
efficient, &
informed markets



future-proofed and safe built infrastructure



high quality & inclusive experience for occupiers & users



International standards





International Land Measurement Standard: Due Diligence for Land and Real Property Surveying

International Land Measurement Standard Coalition



ILMS is a framework for:


- ► Enabling the due diligence reporting process on land and property matters to take place for people and legal entities.
- ► Integrated into Unregistered land manual (UN GLTN)


IPMS – RICS Code of Measuring Practice


Fire Safety standards

ICMS 3 – carbon accounting in construction

Valuation of unregistered Land









- Background expert working group, GLTN partners initiative
- Essential collaboration between UN GLTN, RICS, FIG & IVSC
- Current status UN GLTN next phase 2023-26
- French and Spanish translations



A world in which everyone enjoys secure remote rights


















Land & Valuation Standards



- New edition on Valuation of Forests
- ► As with Unregistered Land focus on non-market value, natural capital
- New standard in development on 'Carbon Markets'
- ▶ Update of RICS Red Book
- ▶ Update of IVSC global standards Comm 9 proposals to bring FIG closer
- ► To adoption of IVSC standards
- ▶ De-carbonisation of construction evolution of ICMS





Technology – AI/Blockchain - update





PROPERTY RESEARCH TRUST

Blockchain and Smart technologies in asset, property, and facility management




Judith Callanan Rebecca Leshinsky Dulani Halvitigala


APRIL 2023

Geospatial Standards



- ► Two new releases since FIG Warsaw
- Complete revision and update
- Expert Working group
- Extensive and open consultation
- Endorsement by Geospatial agencies
- Adoption by public and private sector
- Operational best practice
- Referenced to ISO standards





Globa

6th edition, September 2021



Liasion with ISO (UK)



- National Geospatial Data Standards Register <u>UK Geospatial Data Standards Register GOV.UK (www.gov.uk)</u>
- ► The register is owned by the geospatial commission, IST36 is the control body and OS acts as the register manager. We have started discussions on expanding it further. The register has two purposes, provides advice to the geospatial industry for experienced companies and startups and to inform government.
- ► One of the areas we are looking at is data capture. We are adding RICS Imagery & Earth observation 6th ed, GNSS 3rd ed standard and Measured surveys of land, buildings and utilities 3rd ed as industry 'best practice' operational standards. There are a set of guidelines on which open standards will be accepted by government
- Open Standards principles GOV.UK (www.gov.uk)

Contacts



James Kavanagh MRICS C.Geog

Director - Global Land & Resources

ILMS – chair

FIG Comm 9 - vice chair

RICS 12 Great George Street, Parliament Square

Parliament Square, London SW1P 3AD

Web: http://www.rics.org/land

Email: jkavanagh@rics.org

Linkedin: uk.linkedin.com/pub/james-

kavanagh/17/48b/654/

Twitter – @jkavanagh99, #RICSland

Nigel Sellars FRICS

Standards Lead – Valuation and Property

RICS 12 Great George Street, Parliament Square

Parliament Square, London SW1P 3AD

Web: http://www.rics.org

Email: nsellars@rics.org

Linkedin: https://www.linkedin.com/in/nigel-

sellars-b5882661

Twitter – @Nigel_Sellars







