SAIG WORKING WEEK 2023

28 May - 1 June 2023 Orlando Florida USA

Protecting Our World, Conquering **New Frontiers**



Integrating Geospatial Operations into Next Generation Design Processes (12235)

Ted Knaak President



Ted.Knaak@topodot.com www.topodot.com +1 407 248 0160

Organized By

G Working We



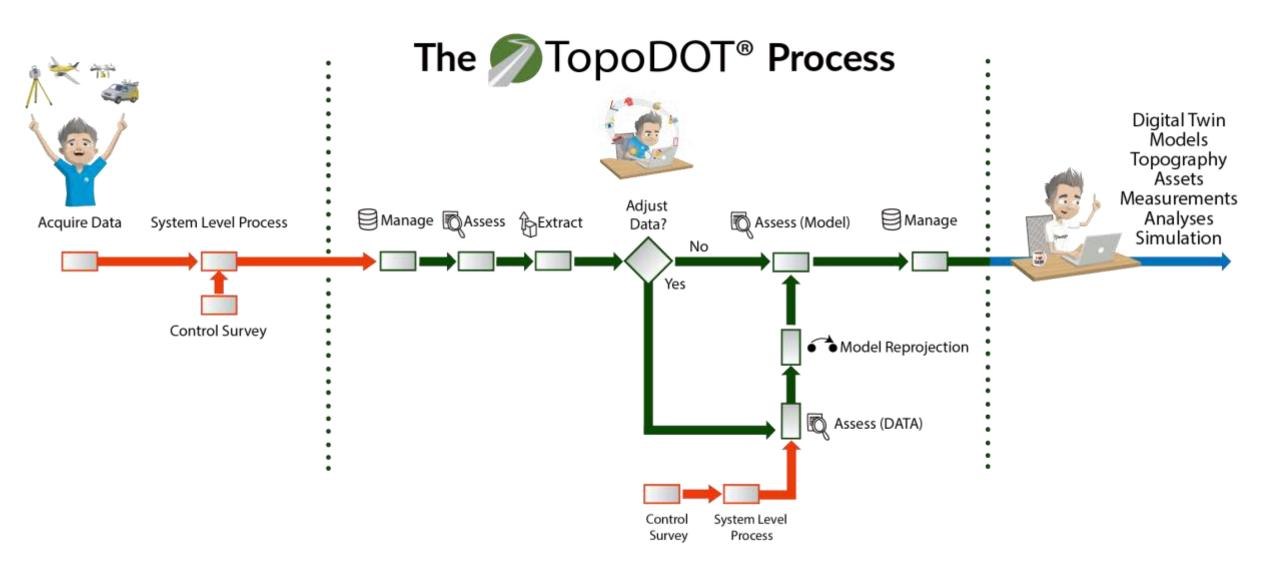


Diamond Sponsors



Worldwide TopoDOT Community + Companies/Agencies 6000+ Users

Headquarters in Winter Garden, Florida



The world's most productive process for extracting transportation Digital Twin deliverables from point cloud project data!






The Challenge of Modern Design Processes

How do we synchronize Digital Twin production frequency with extremely dynamic processes?

How do we optimize Digital Twin fidelity when requirements vary dramatically across operations? Tampa, FL How do we assure quality control of Digital Twin production?

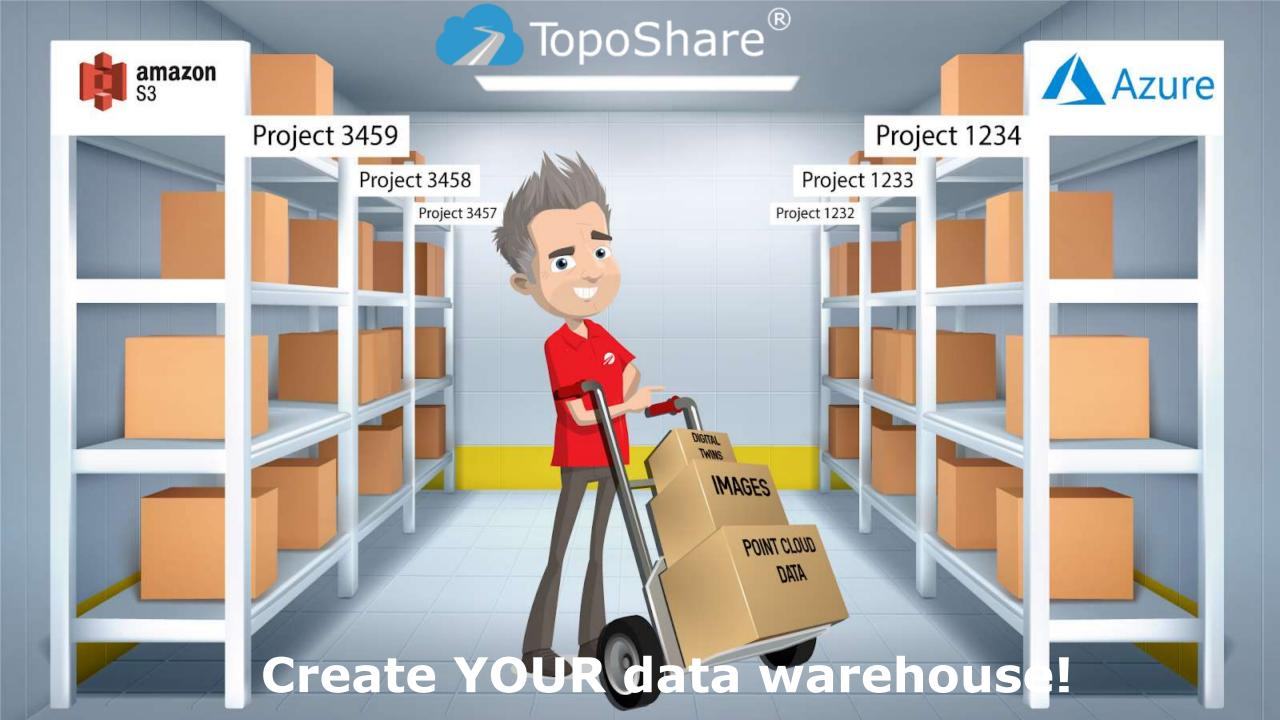
How do optimize schedule and cost?


The first step is to build a firm foundation of data governance!



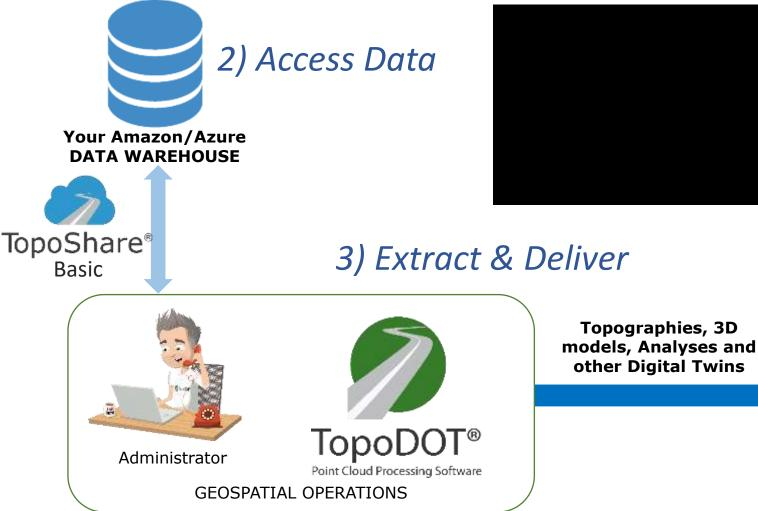
Each geospatial system acquisition is unique—time, accuracy, resolution, reference control, consultant, etc. etc.


015101010





The Basic TopoShare Data Process implements data governance within the TopoDOT® user community. . .



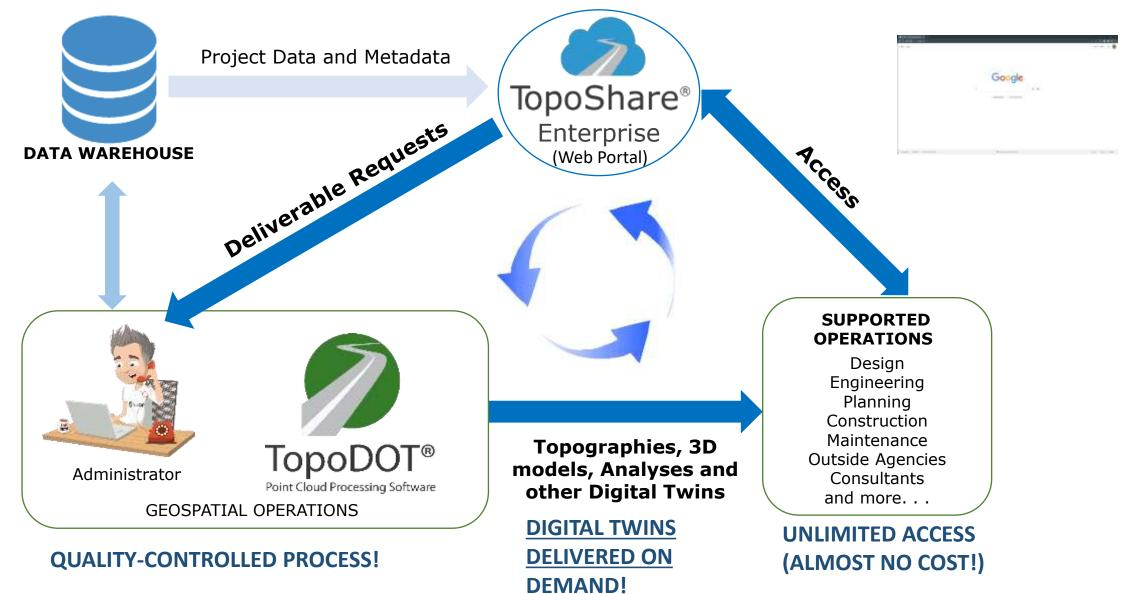


3) Extract & Deliver



1) Deliverable Request

TopoShare Enterprise expands data access across all operations!



TopoShare/TopoDOT process does not "compete" with Immersive Data Viewering Applications!

	TopoShare/TopoDOT Process	Point Cloud Viewing Apps
Comprehensive Data Governance	YES	NO
Support Digital Twin Production	YES	NO
Maintain Provenance of Project Data	YES	NO
Assure Quality Control of Model, Analyses and other Digital Twin Production	YES	ΝΟ
Provide Fast Efficient Access to Original Project Data	YES	NO
Place Data Governance and Digital Twin Production under Geospatial Operations Administration	YES	NO
Implemented and Executed at Low Cost	YES	NO
Provide more "Immersive" Point Cloud/Image Viewing Experience	NO	YES



Map 😽

Dark -

- TopoDOT[®]
- Route 9
- 🕨 🛛 象 Linework
- 🔹 🖳 Overlays
 - O Point Cloud Deviation
 - O Point Cloud Density
 - Intensity
- Project Information
- Assessment Report

image Viewer 🚦



Immersive Data Viewer Applications Typically 100-150x More Expensive than TopoShare® Process!

Immersive Viewer Price

LOCATE Data -- \$2000/year

-- \$2000/year

UPLOAD 10Gb -- \$500

(typical)

MEASURE

10GB will cover about 1 mile of Mobile LiDAR System project data

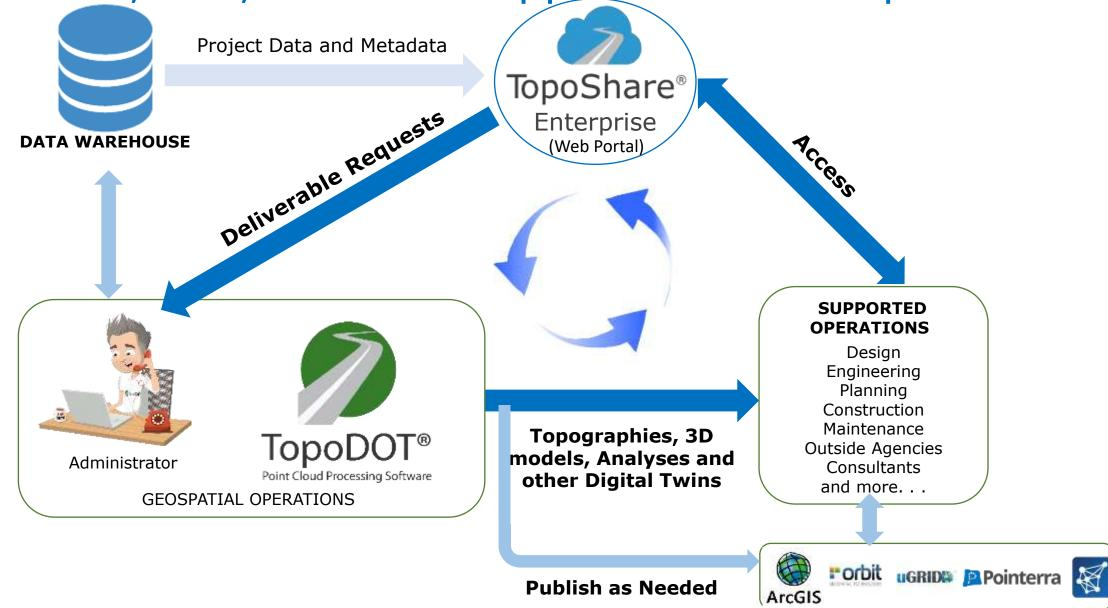
TopoShare®

TopoShare Enterprise -- \$18K unlimited projects Unlimited Access -- \$0 Upload 10Gb -- \$0 Storage 10Gb -- \$3 / year TopoShare Site Visit - \$0.05/instance Download data 10Gb -- \$0.80 +

Keyboard shortcuts Man data @2023

 $\leftarrow \rightarrow$

TopoShare/TopoDOT process supports immersive data viewers, GIS, and other applications as required.



Geospatial Operations Integrated Across Operations!

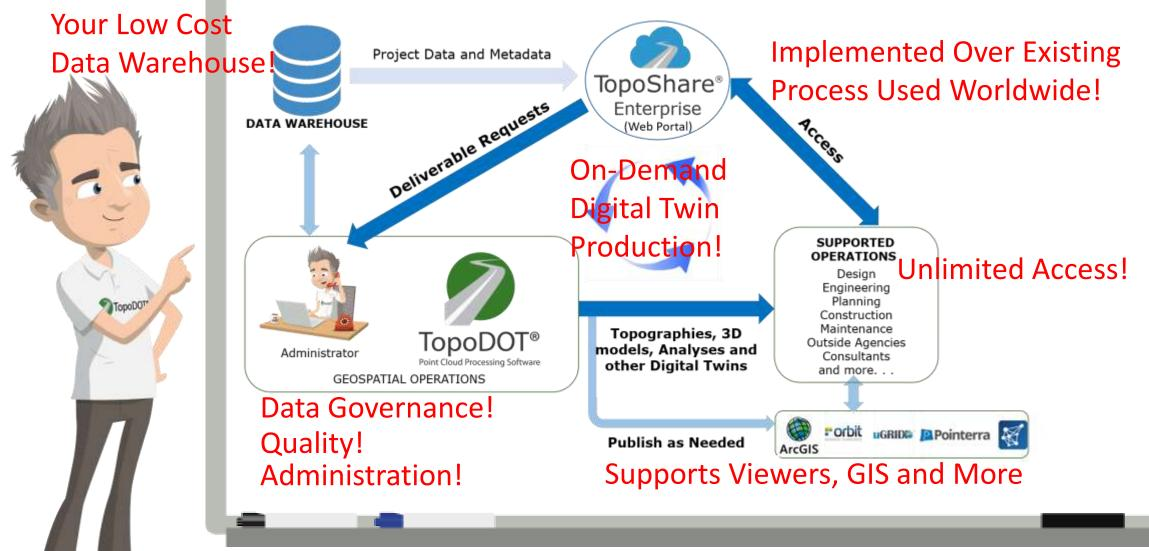




FIG WORKING WEEK 2023 28 May - 1 June 2023 Orlando Florida USA

Protecting Our World, Conquering New Frontiers





