

FIG WORKING WEEK 2023

28 May - 1 June 2023 Orlando Florida USA

Protecting Our World, Conquering **New Frontiers**

Scenario study for future Land Administration

WPLA study

Fredrik Zetterquist, UNECE WPLA Chair 2017–2022

Assistant professor Kirsikka Riekkinen Aalto University/National Land Survey of Finland Vice-chair, UNECE WPLA, FIG Commission 7

Organized Bu











Protecting Our World, Conquering New Frontiers

Megatrends

Define what we do, how we do things and what is possible to do



The Digital

Transformation



Urbanisation

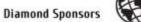
Globalisation



Technological Advancement











28 May - 1 June 2023 Orlando Florida USA

Protecting Our World, Conquering New Frontiers

Expanded role of land authority

- Smart cities
- Integrate planning and building process
- Digital gvrnmt
- Utilisation of UAVs
- 3D/4D and closing the gap between BIM and GIS
- Open data

Requirements for staying relevant

- User-centric but holistic
- Digital trust (digital by default)
- Automation and process improvement
- Interoperability
- Information-oriented
- Authoritative
- Resilience







Protecting Our World, Conquering New Frontiers

Background and objectives

- Understand emerging developments expected to shape the future
- Provide LA authorities with a framework based on scenario analysis and used to explore their future and to facilitate national LA strategies
- A dialogue tool (in-country/global) to identify common challenges and opportunities, share best practices for solutions and risk mitigation measures and to improve preparedness for future disruptive changes
- Contribute with relevant thought leadership to the long-term strategic work of the authorities for them to stay relevant







Protecting Our World, Conquering New Frontiers

Background and objectives

- 1. Identify global megatrends and score their relative importance and anticipated impacts on LA within the next 10 years
- 2. Identify specific drivers/aspects related to the LA domain
- 3. Define future scenarios
- 4. Framework report https://unece.org/info/Housing-and-Land-Management/pub/363124
 - Trends applied (mega/specific)
 - Scenario descriptions
 - Guiding principles 2030
 - Self-assessment framework
- 5. Consultations at the WPLA 12th Session 31 May 1 June 2021







Protecting Our World, Conquering New Frontiers

Megatrend analysis

Megatrend	R1	R2	R3	R4	R5	R6	R7	R8	Average	Ranking
1. Demographic change	4	3	6	6	3	8	7	2	4.9	7
2. Societal disparities	3	2	6	4	6	5	4	3	4.1	8
3. Differentiated Lifeworlds	2	2	2	2	8	2	7	6	3.9	10
4. The digital transformation	10	10	10	10	10	10	8	10	9.8	1
5. Volatile economy	8	6	3	7	8	4	5	3	5.5	6
6. Business Ecosystems	8	7	8	8	10	4	8	10	7.9	3
7. Anthropogenic Environmental										
Damage	5	8	7	7	8	2	8	6	6.4	5
8. Decentralised environments	8	6	5	5	10	6	6	8	6.8	4
9. New political world order	3	5	3	3	3	7	6	2	4.0	9
10. Global/regional power shifts	3	5	5	4	2	-	4	3	3.7	11
11. Urbanisation	7	5	9	8	10	-	8	10	8.1	2
Average	5.5	5.4	5.8	5.8	7.1	5.3	6.5	5.7	5.9	



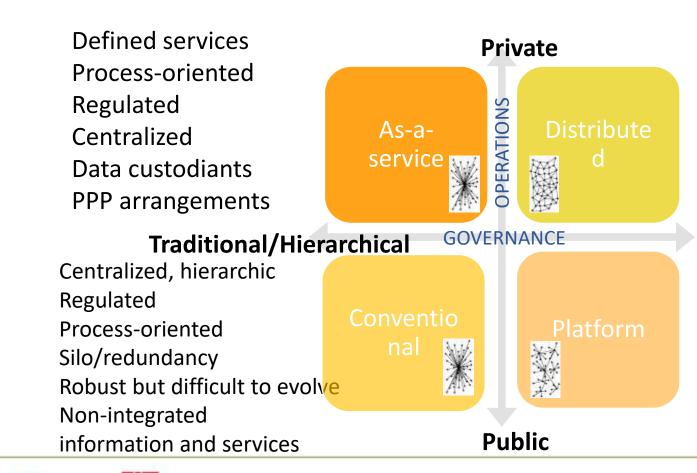




Diamond Sponsors

Land aministration Scenarios KING WEEK 2023 28 May - 1 June 2023 Orlando Florida USA

Protecting Our World, Conquering New Frontiers



Multiple actors and data sets Less or no regulation Open data Automated decisions Distributed value Crowdsourced Organic, evolutionary Interconnected business models

Digitally enabled ecosystem Integrated gvmt data, products and services Information-oriented The once-only-principle Customer-oriented Fundamental data sets Economies of scale



Working Week 2023

Organized Bu





Protecting Our World, Conquering New Frontiers

Interactive poll (1 June 2021)

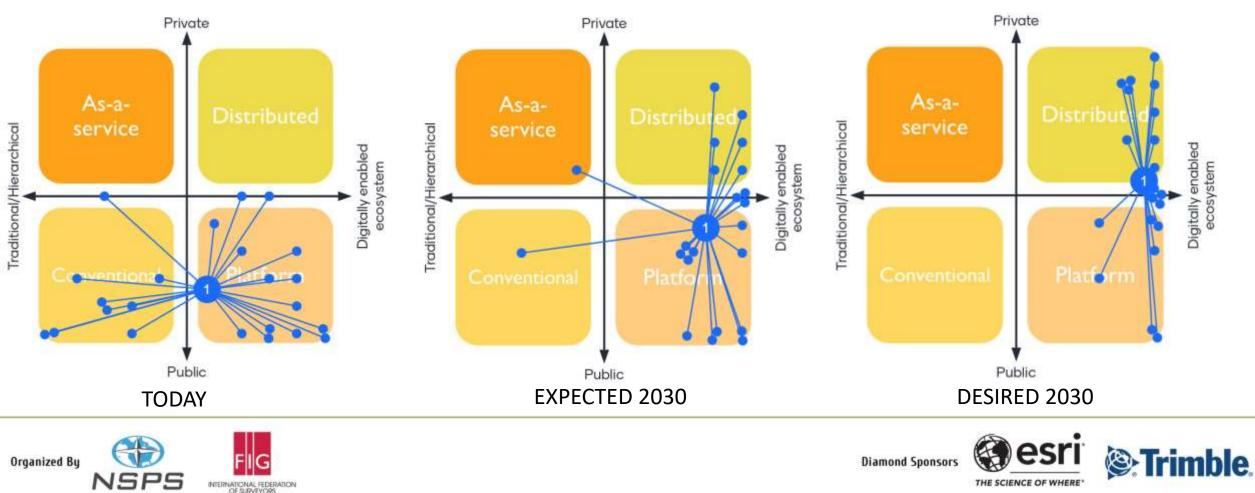




FIG WORKING WEEK 2023

28 May - 1 June 2023 Orlando Florida USA

Protecting Our World, Conquering New Frontiers

Strategies of National Mapping and Cadastral Agencies European experiences

Assistant professor Kirsikka Riekkinen Aalto University/National Land Survey of Finland Vice-chair, FIG Commission 7 and UNECE WPLA







Diamond Sponsors



Protecting Our World, Conquering New Frontiers

Background and objectives

- How do European mapping and land administration organisations prepare for the future with their strategies?
- The purpose was to find out about strategic goals, practices and processes of these target organizations
- Questions and results were divided in 4 categories:
 - Strategy processes
 - Strategic goals
 - Connection between strategy and practice
 - Drivers of strategy work

Hämäläinen , E & Krigsholm , P 2022 , 'Exploring the Strategy Goals and Strategy Drivers of National Mapping, Cadastral, and Land Registry Authorities ', ISPRS International Journal of Geo-Information , vol. 11 , no. 3 , 164 , pp. 1-16 . https://doi.org/10.3390/ijgi11030164







Protecting Our World, Conquering New Frontiers

Participating organisations

- The questionnaire was sent to 28 organizations, • with 18 replies (64% response rate)
- Majority responsible for geospatial activities in land • administration (including mapping, cadastral, and land registration activities)

Country	Agency	Mapping	Responsibilities Cadastre	Land registration
Austria	Federal Office of Metrology and Surveying (BEV)	x	x	
Bulgaria	Geodesy, Cartography and cadastre agency	x	x	x
Croatia	State Geodetic Administration	x	x	
Czech Republic	Czech Office for Surveying, Mapping and Cadastre	x	x	x
Denmark	The Danish Agency for Data Supply and Efficiency	x		
Denmark	The Danish Geodata Agency	x	x	x
Finland	National Land Survey	x	x	x
Germany	Landesamt für Geoinformation und Landesvermessung Niedersachsen (LGLN)*	x	x	
Iceland	The National Land Survey of Iceland	x		
Lithuania	State Enterprise Centre of Registers	x	x	x
Malta	Malta Land Registry			x
The Netherlands	Cadastre, Land Registry and Mapping Agency (Kadaster)	x	x	x
Poland	Head Office of Geodesy and Cartography	x	x	
Portugal	Directorate General for Territory	x	x	
Romania	National Agency for Cadastre and Land Registration of Romania	х	x	x
Sweden	The Swedish mapping, cadastral and land registration agency (Lantmäteriet)	x	x	x
Switzerland	Federal Office of Topography swisstopo	x	x	x
Ukraine	The State Service of Ukraine for Geodesy, Cartography and Cadaste	х	x	x





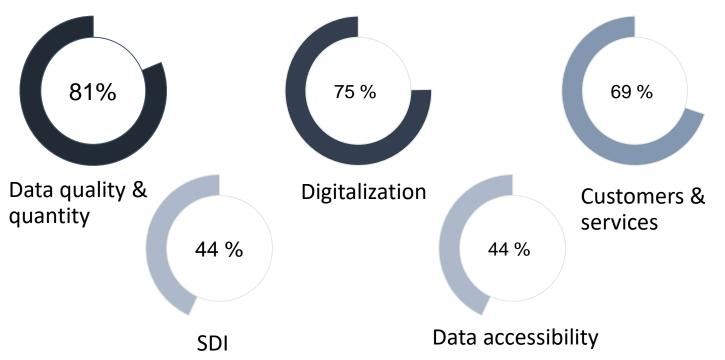
HE SCIENCE OF



Protection Oper World Comparing New Francis

Protecting Our World, Conquering New Frontiers

Most important strategy goals

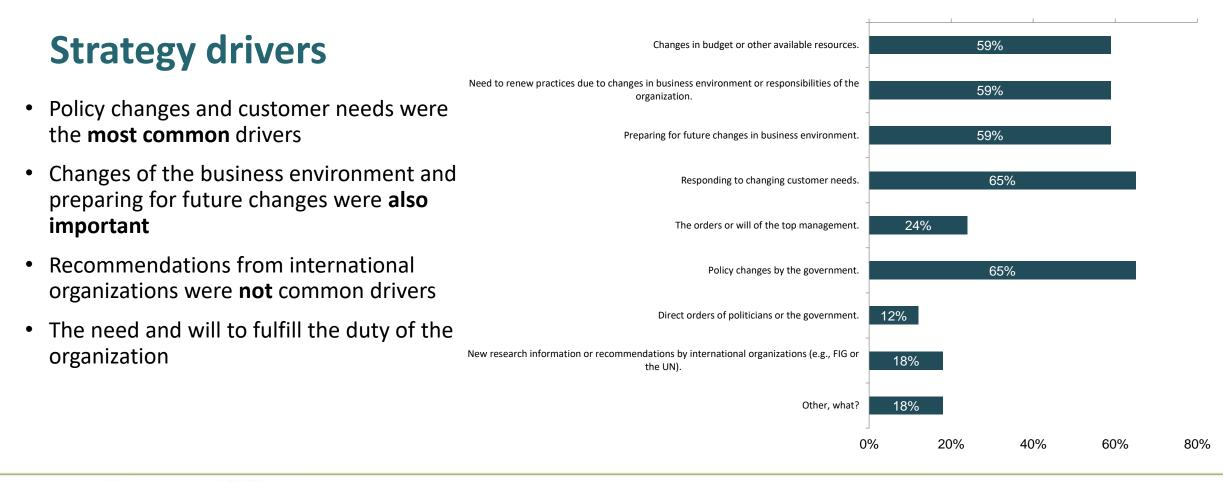








Protecting Our World, Conquering New Frontiers









Protecting Our World, Conquering New Frontiers

Conclusions

- Megatrends do influence the operational environment of mapping and land administration organisations -> creates a need for strategic planning
- Choices of organising activities and processes are of key importance to be able to respond to the changes
 - Digitalisation reshapes the processes of the whole society towards digitally enabled geospatial ecosystem
 - Customer needs are in the core of creating (new) services
 - Cross-sectoral collaboration is needed
 - Striving towards sustainable development
 - Recognizing the pattern of development and making the change
- The whole potential of the geospatial organisations needs to be engaged!







Protecting Our World, Conquering New Frontiers

Stay relevant – prepare for the future!



