# **FIG WORKING WEEK 2023**

28 May - 1 June 2023 Orlando Florida USA

Protecting Our World, Conquering New Frontiers

# - Maps give Power

Leikny GAMMELMO, Janne JOHNSEN, Karsten LIEN and Sidsel KVARTEIG, The Norwegian Mapping Authority

E-mail: <u>leikny.gammelmo@kartverket.no</u>





G Working Wee





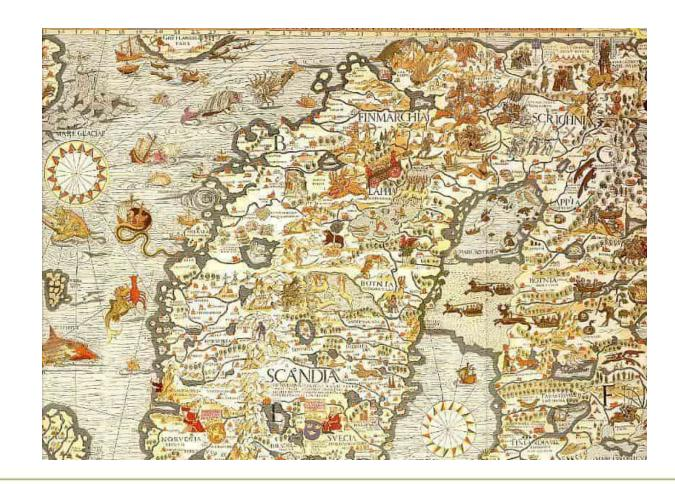
rimble



Protecting Our World, Conquering New Frontiers

# Mapping and driving forces:

- Religion
- Navigation
- Trade
- Knowledge of the world
- Territorial power
- Military power





A section from the first printed map, Carta Marina, of the Nordic countries, by Olaus Magnus 1539. The University Library in Tromsø - 1999. License: Public domain.



Protecting Our World, Conquering New Frontiers

# A map of Norway

... a map that was commissioned, an example of the client's influence



Norvegia Regnum by Joan Blaeu 1662. Accessible from: https://lokalhistoriewiki.no/





## The Norwegian Mapping Authority

From ocean to land, and from outer space to the deepest ocean floors.

The Norwegian Mapping Authority's field of work is extensive and diverse.

It all started with a mission to map the land close to the border with Sweden...



Protecting Our World, Conquering New Frontiers

### Mapping the borders







Land surveying at Golmesaive (Photos from the Norwegian Mapping Authority, probably taken by Mathias Andersen Ween)



# **FIG WORKING WEEK 2023**

28 May - 1 June 2023 Orlando Florida USA

**Protecting Our World, Conquering New Frontiers** 

### The boarderline to day

Imaalemenes Amt. Rochesterrow hale shill dee of randow some does your logge ever or in higger viere horved denne aprils 200.00 Some His Anderstown star



Description of a hart stone and a new heart stone is put into place and the yellow painting is refreshed. (Picture: The Norwegian Mapping Authority 2022).







## The life of the landsurveyors





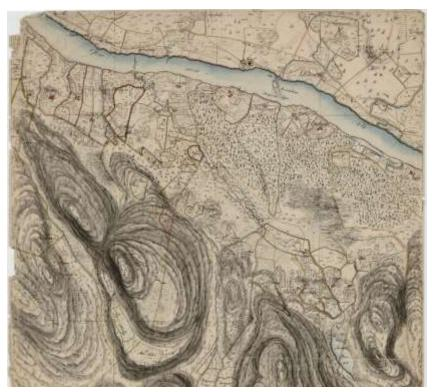


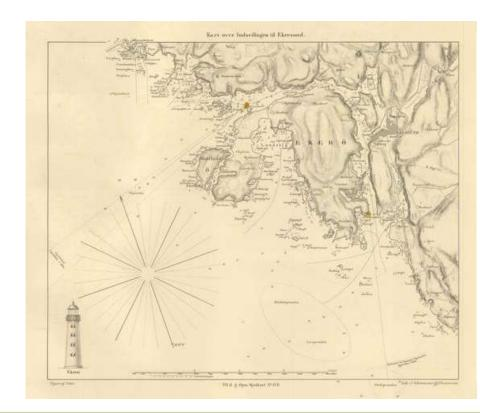
# **FIG WORKING WEEK 2023**

28 May - 1 June 2023 Orlando Florida USA

Protecting Our World, Conquering New Frontiers

### Mapping land and sea





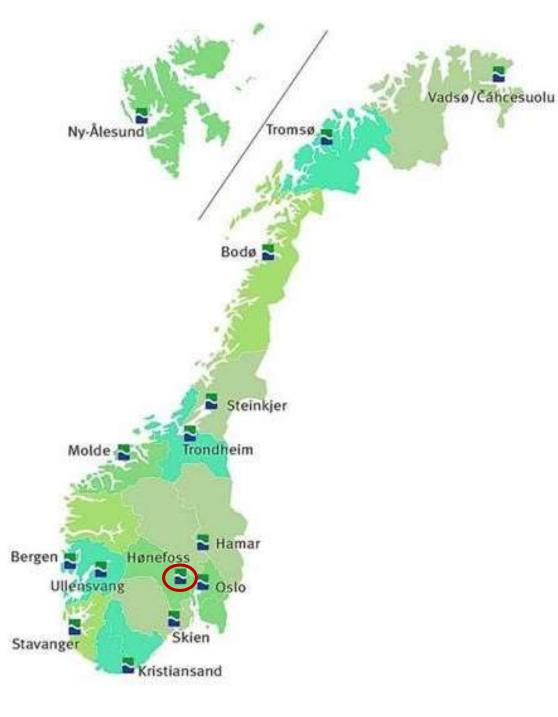
Rectangular measurement with cadastral information, 1805, and entry point for Egersund, by Schie, 1862.

From the Norwegian Mapping Authority's Historical archive.









# Looking forward

From ocean to land, and from outer space to the deepest ocean floors.

The Norwegian Mapping Authority's field of work is extensive and diverse.

Open data and new technology gives new opportunities...



Protecting Our World, Conquering New Frontiers









Protecting Our World, Conquering New Frontiers

#### FIG WW 2027 in Stavanger, Norway?









