

## DE SOTO'S EXPEDITION THE FIRST EUROPEAN TO SIGHT THE MISSISSIPPI RIVER BETWEEN 1541- 42





HERNANDO DE SOTO



ROBERT **CAVALIER STAKED A FLAG** TO CLAIM THE RIVER IN THE NAME OF **SUN KING LOUIS XIV** IN 1682!


# NEW ORLEANS WAS FOUNDED IN 1718 AND NAMED AFTER THE YOUNGER SON OF KING LOUIS XIII PHILLIPE DUC D'ORLEANS



KING LOUIS XIII

PHILLIPE DUC D'ORLEANS





PEWTER COIN SHOWING FOUNDING SURVEYORS OF LOUISIANA IN 1718


**IN 1762 KING LOUIS XV OF** FRANCE CEDED ALL OF **LOUISIANA WEST OF THE MISSISSIPPI TO HIS COUSIN** KING CHARLES III OF SPAIN. **SPAIN HELD THIS LAND UNTIL 1803 WHEN NAPOLEON BONAPARTE PULLED OFF** THE BIGGEST STING OF ALL **TIME IN 1803!** 



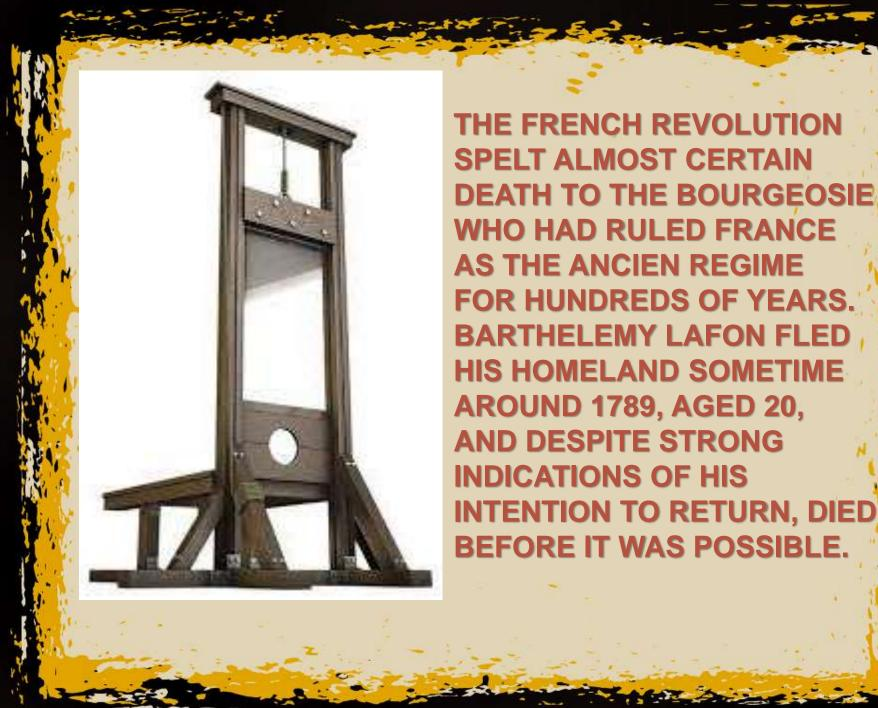
KING CHARLES III
OF SPAIN



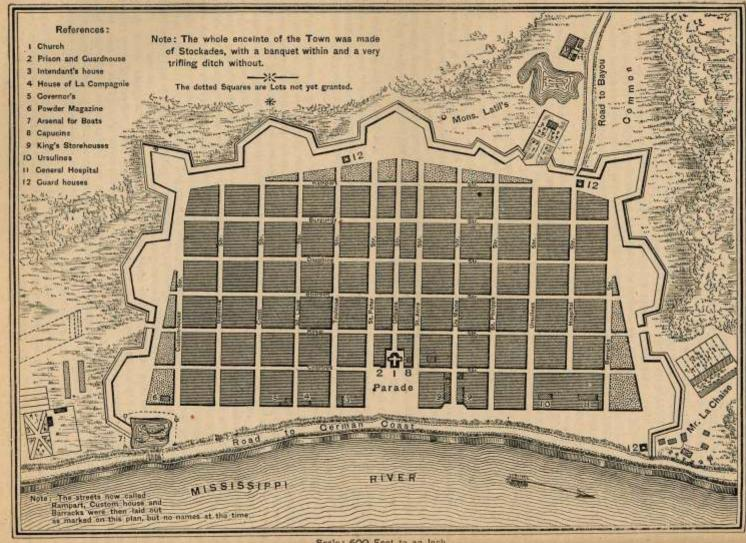
KING LOUIS XV
OF FRANCE



THE STORMING OF THE BASTILLE 14 JULY, 1789



#### PLAN of New Orleans in 1770, by Capt. Pittman of the British Army.



Scale: 600 Feet to an Inch



**GREAT NEW ORLEANS FIRES OF 1788 & 1794** 

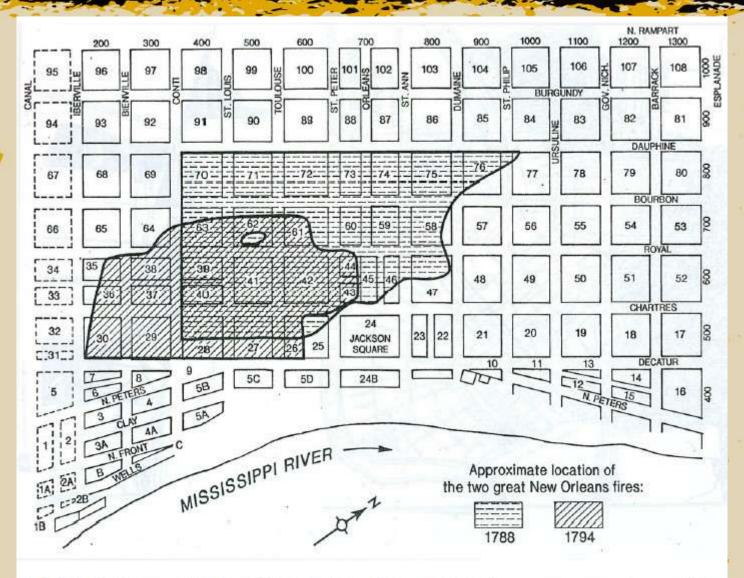




Fig.<sup>7</sup> 5.13. The Squares of the French Quarter of New Orleans with street names, square numbers, and the extent of the two great fires indicated. Map by Jay Edwards and Mary Lee Eggart.





**BARTHELEMY LAFON** 





Fig. 5.9a. Section View: Lafon's plan for the Mlle. Macarty house, to be built at 401 Decatur Street, corner Conti, in 1795. This was a timber frame house raised on brick posts, with front balcony and rear cabinet and loggia rooms. Plan from the Louisiana State Museum, Spanish Colonial Records No. 3361.



PEDESCLAUX-LE MONNIER HOUSE @ 636-642 ROYAL STREET BUILT BY BL IN 1795 AND IN 1805 ADVERTISED HIS OFFICES THERE.




THE MIGUEL **FORTIER HOUSE** @ **517 DECATUR STREET BUILT & DESIGNED B** BL c. 1795



BL c 1795 LOUIS CORNUE HOUSE @ 630-634 ROYAL STREET, NEW ORLEANS PAINTING BY BOYD CRUISE

THE ETIENNE **DEBON STORE-**HOUSE @ 507-511 **DECATUR** STREET **DESIGNED AND CONSTRUCTED BY BL IN 1798.** 

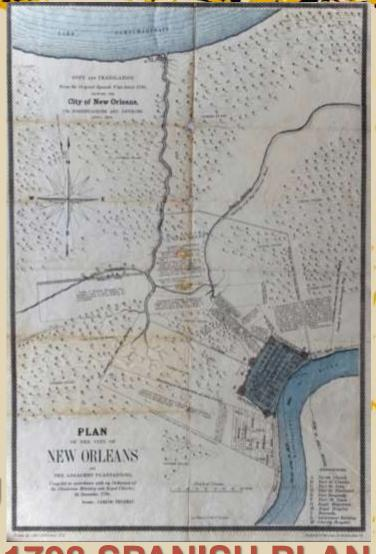




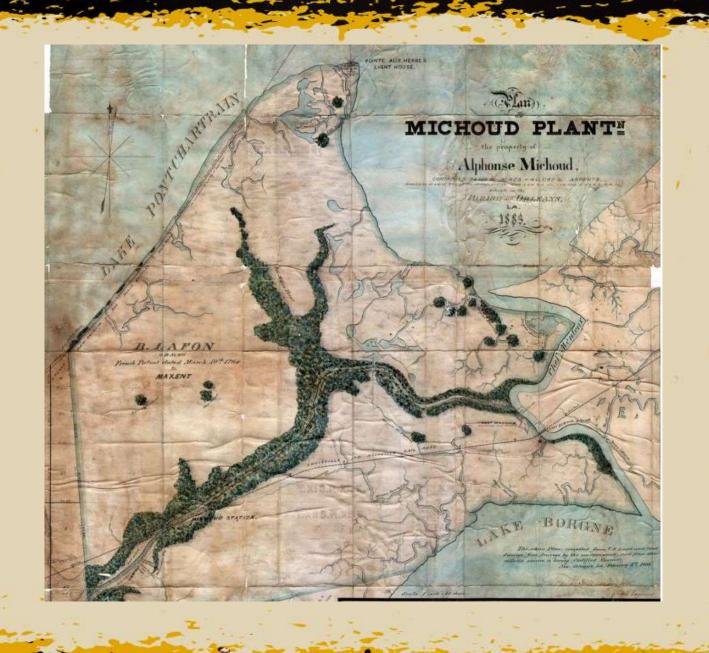
The De La Torre House, 707 Dumaine Street, New Orleans,
Attributed to Barthelemy Lafon ca. 1799. Painting by Boyd Cruise




SPANISH S-G
CARLOS TRUDEAU
aka CHARLES
LAVEAU



1798 SPANISH PLAN OF NO BY TRUDEAU






THIS AREA OF **LAND IN NEW ORLEANS WAS FIRST ACQUIRED BY BL IN 1801 AND USED FOR A** "BRICK **PLANTATION" BUT LOST IT TO CREDITORS** IN 1812.



NAPOLEON BONAPARTE PULLED OFF A MASTER SWINDLE WHEN HE REPOSSESSED THE SPANISH HELD LOUISIANA TERRITORY FOR A FEW MONTHS IN 1803 THEN ONSOLD THE LAND FOR \$ 15 MIL TO THE NEW USA, EFFECTIVELY DOUBLING ITS SIZE!



### PRESIDENT THOMAS JEFFERSON

Engrust

#### Trealy Between the United States of America and the French Republic

The Sunder of the Court Base of Source and the First . Count of the sand Repolle in the own of the trust Pough riving to come all Some of minutespecialing . elector to object of disenfine unationed in the Second wiffel while wifely for the for tymas is relieve to the eights observed by the But State in more of the treaty contained on Maded the 87 of October 1998 hours The fullabe Mayery & the Said World Suite & willing to Sarryheen the union and friendship which we the some of the Said frameter was days gill roll to the hours the to nation has rejectively named this Mazalladain & wis The Bridgen of the United State by and with the white and commen of the Auster of the land State . Robert St. Livingston Minuter Planipolishow of the Build State and James Moure Minuter Plengertending and harry extraordinary after dail Mate was the Government of the Trouch May when; and the Triest finised in the wine of the then I words of ways France Sarber Ruchase Miner of the gubbs trustury who refle having regula why whough their full passes sum upon to the following

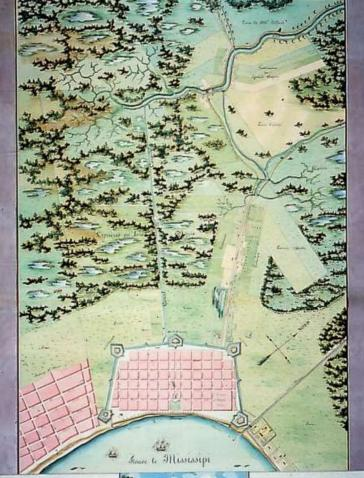


## US MINISTER TO FRANCE ROBERT R. LIVINGSTON

ORIGINAL LOUISIANA
PURCHASE TREATY




US PRESIDENT THOMAS JEFFERSON APPOINTED MARYLAND SURVEYOR ISAAC BRIGGS AS SURVEYOR-GENERAL OF THE LANDS SOUTH OF TENNESSEE ON 24 MAY 1803.



PLAN DE LA
ET DES ENVIRONS
LAUSSAT
ET COMMISSAIRE DE
PAR VINACHE CHEF DE BATT DU GÉNIE SOUS-DIRECTEUI

**1803 VINACHE** MAP OF NEW **ORLEANS TO** COMMEMORATE THE VERY BRIEF **RETURN OF LOUISIANA TO** THE FRENCH!





William Clark (left) and Meriweather Lewis (right) - Leaders of the Corps of Discovery Expedition



I have the honor to send you the Loughan Junery 2000 by me - I wish it may please you. I have indeavoured to remarks fee this Cohamerian word all that wall give an idea of the territory of Orleans - There particularly lived to give a full account of its climete and of refeates peculiar to it - you will find in the preambale, memerous dayly observations made by me. Which. being in an interrupted first, with, Think, water but to fin your opinion upon the Country . Statural philopply Geography, Albonomy and natural highory divide my Leisure and Gall y, in some of these branchy, be of my advertage to you you may depope of my port this, Which s, I prefuse as oughth as any, in what relate, here to they . Sciences - it contains nearly goo into a - Inoly Grown after nature, by myself of , amongt your public occupation you pare mounts to catherite fixen and act; your correspondences would be very precious Receive the warks of often and confideration owner to a distinguished whilespeter and charned administration Bour most obediet and the 15th / 1805 -

LETTER FROM LAFON IN ENGLISH TO PRESIDENT THOMAS **JEFFERSON** WHICH ACCOMPANIED A **PRESENTATION** OF HIS LOUISANA **ALMANAC OF 1805** LETTER DATED 15<sup>TH</sup> JULY, 1805.

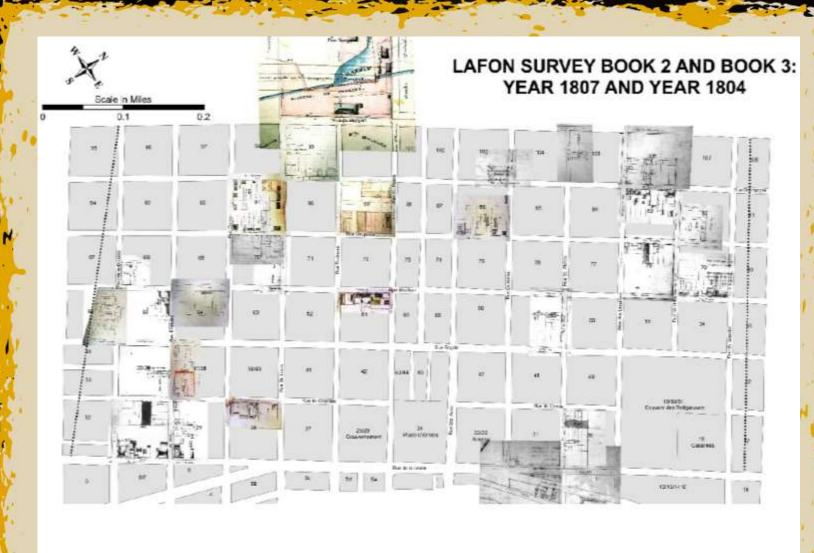


Fig. 4.20. An overview of Lafon's surveys in the Vieux Carré, 1804 - 1810. Gabriele Richardson for the Kniffen Lab, LSU.





JULIE "BETSY"
BRION –
MODESTE
FOUCHER'S
MOTHER

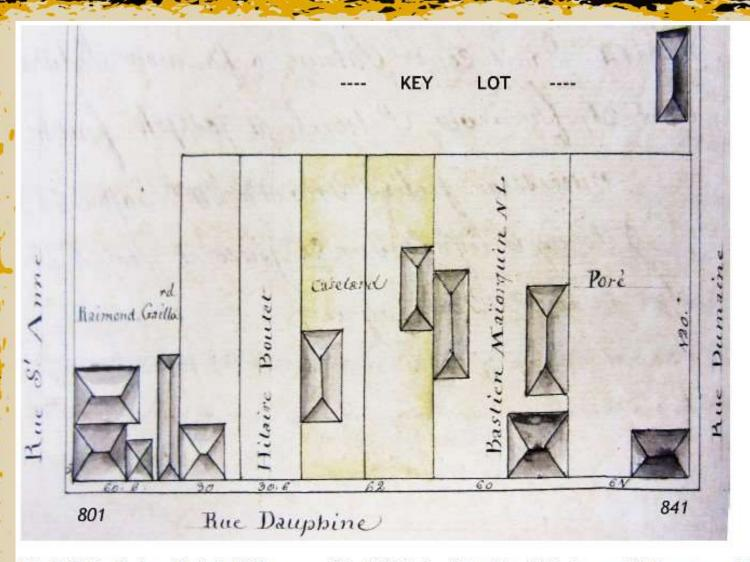


Fig. 5.29. Barthelemy Lafon's 1804 survey of the 800 block of Dauphine (Vol. 1, page 49). Here we see linear cottages mixed together with Creole cottages, mostly set on 30 foot wide half lots.

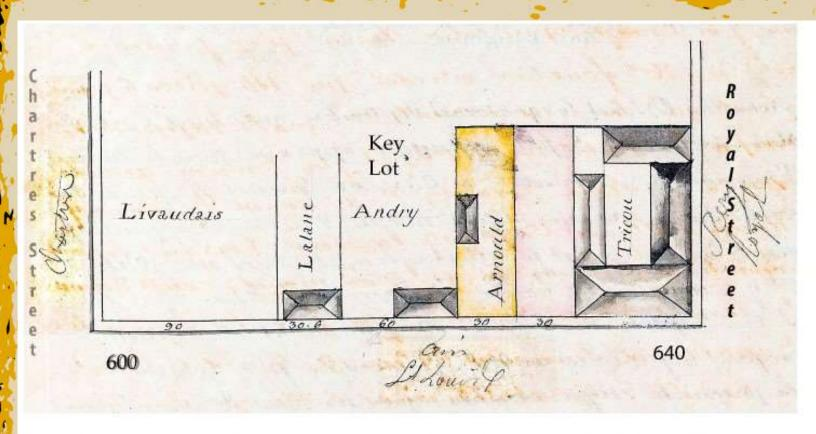


Fig. 5.44. Lafon Survey Book No. 3, p. 45, 1804. Squares No. 39 (right side of plan) and 40 (left side). The Tricou house is in the lower right-hand corner, at what today would be 640 Saint Louis Street. Street names and house number locations have been added to the original Lafon plan, as has an indication of the "key Lot." The lot owned by Mr. Andry would, in the 1830s, be converted into Exchange Alley. In the Twentieth Century the entire square would be used for the home of the Louisiana Supreme Court building. These buildings stand directly across the street from what, today, is the Omni Royal Orleans Hotel.

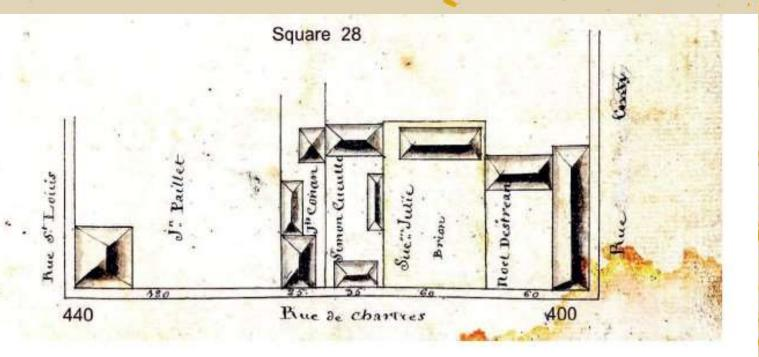


Fig. 2.7. The Buildings along the lake side of Square 28, in the 400 block of Charters Street, as surveyed in 1804. The river is towards the top. This is Page 052.0 of the Lafon Survey Book No. 3 (VOL. I.). The square number and modern street numbers were added by the editor. The future Rising Sun Hotel building at the corner of Conti and Chartres was actually twice the width shown.

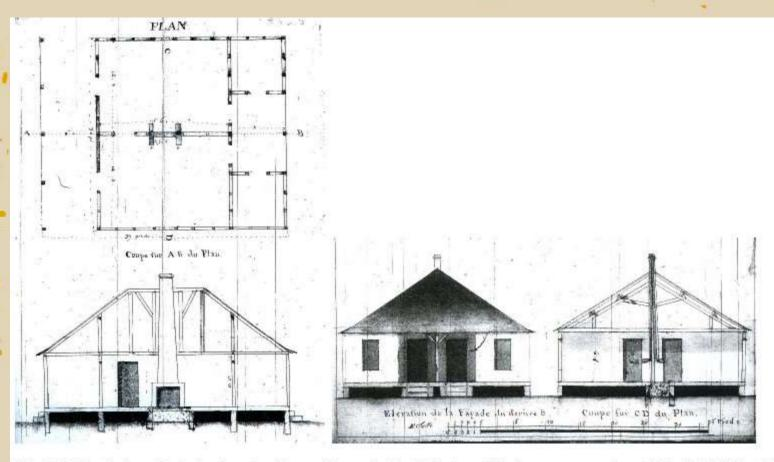
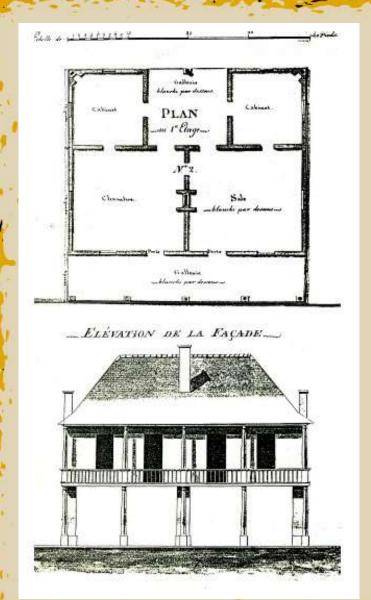
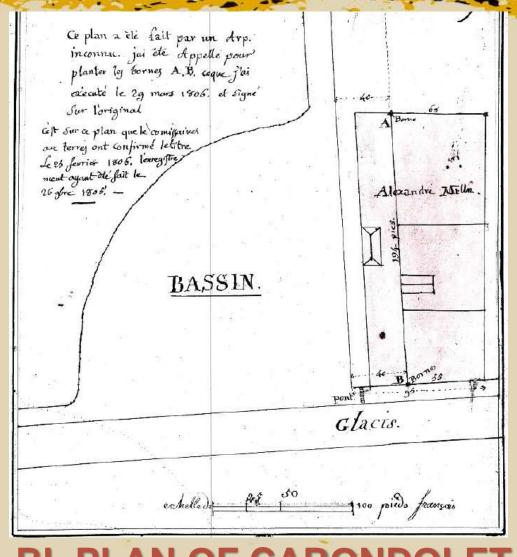


Fig. 5.41. Barthelemy Lafon's plans for his own house in Chef Menteur. The house was constructed in 1806. It lies fully within the Creole Cottage tradition. Images courtesy the Historic New Orleans Collection.



**BL PLANS FOR THE JOSEPH** ZERINGUE **HOUSE BUILT AT 2257 BAYOU ROAD IN 1806.** 



BL PLAN OF CARONDOLET TURNING BASIN MARCH 1806



MOST ACCURATE MAP OF NO BY BL IN 1806.



### ATLAS

or THE 7" MILITARY DISTRICT

Exhibiting the Ceneral map of the States of

#### TENESSEE LOUISIANA & MISSISSIPI TERRITORY

with the

FORTIFICTIONS FORMERLY BUILT, PROJECTED, OR BUILT SINCE THE

Beginne of the War.

Together the politions of every place on a large fcote.

BY

#### B. LAFON.

Topographical Engineer for the 7th military different matth 31," 1814

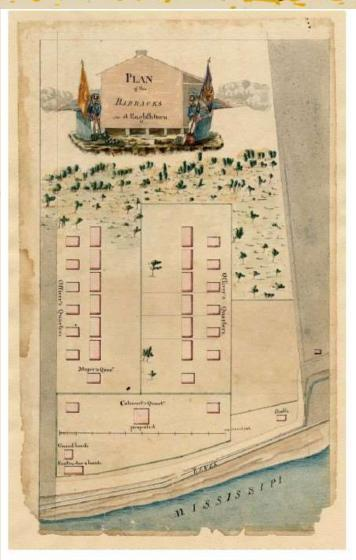
Fig. 6.1. Cover page, Atlas of the 7<sup>th</sup> Military District Exhibiting the General Map of the States of Tennessee. Louisiana & Mississippi, by B. Lafon, Topographical Engineer for the 7<sup>th</sup> Mil. Distr., March 31, 1814.

**BL DREW PLANS FOR** LOUISIANA GOVERNOR CLAIBORNE FOR THE REINFORCEMENT

**GOVERNOR WILLIAM CHARLES** COLE **CLAIBORNE** 



OF THE FORTIFICATIONS IN NEW ORLEANS IN READINESS FOR THE COMING BRITISH **ACTIONS OF 1812 AND 1815.** 



## PLAN OF THE BARRACKS AT ENGLISH TURN BY BL

Fig. 6.7. "Plan of the Barracks at English Turn" shoes the barracks in more detail than as seen in fig. 6.6 including a drawing of American soldiers on guard on top.
[Lafon EnglishTurn.Barracks.1814.HNOC.1970.2.1-26\_008\_.9]

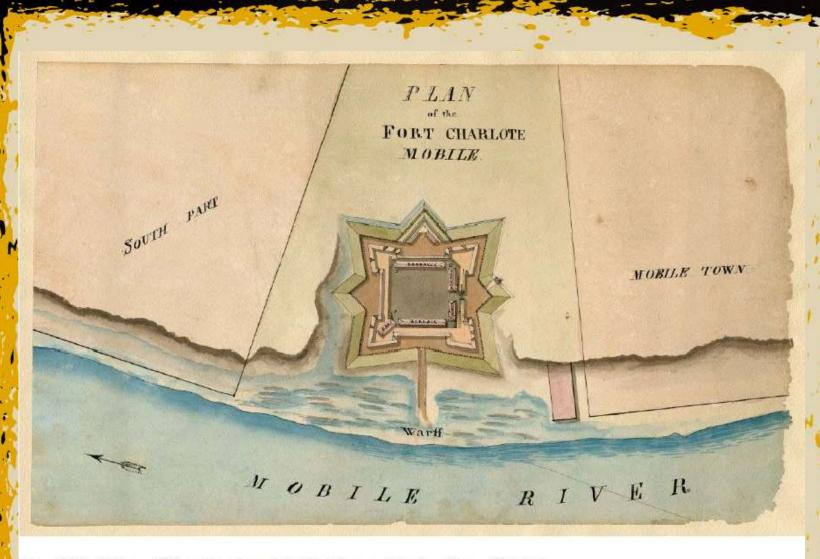


Fig. 6.13. "Plan of Fort Charlotte Mobile" located in the City of Mobile [Lafon.Mobile.FortCharlotte.1814.HNOC.1970.2.1-26\_020\_.21]

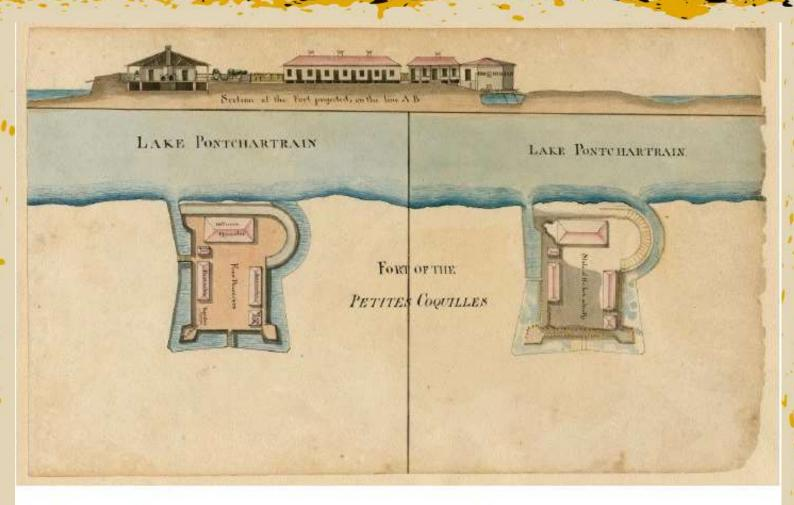


Fig. 6.5. "Fort of the Petites Coquilles," meaning the "Little Shells," here seen in various perspectives and stages of development, served to the defense against enemies entering Lake Pontchartrain coming from Lake Borgne and thus from the Gulf of Mexico. [Lafon.PetitCoquillesFort.Detail.1814.HNOC.1970.2.1-26\_014\_.15]

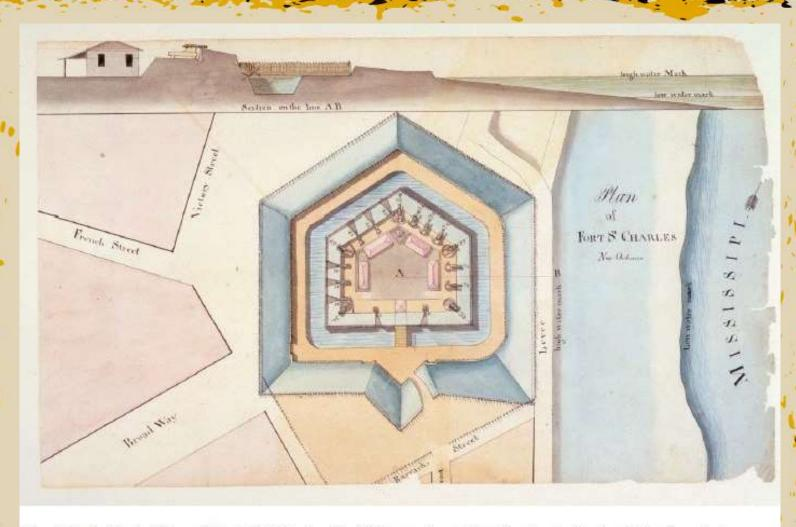


Fig. 6.2. Lafon's "Plan of Fort St. Charles," which was located at the foot of today's Esplanade Avenue [Lafon.FortStCharles.1814.HNOC.]

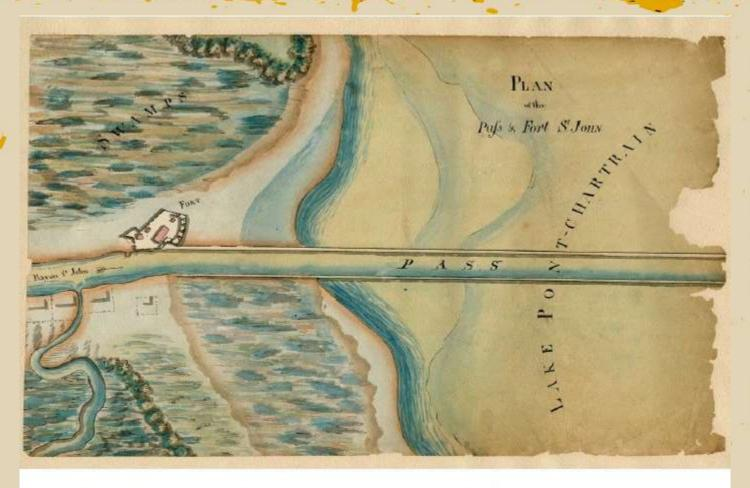


Fig. 6.3. "Plan of Pass and Fort St. John." The entrance from Lake Pontchartrain into Bayou St. John and thus into the city had been a constant concern for New Orleans since the Spanish colonial time. The "Pass" was a waterway dredged into the entrance of the Lake so that vessels would not get stranded in the shallow water near the beach. [Lafon.SpanishFort.BayouSt.John.1814.HNOC.1970.2.1-26\_011\_.12]

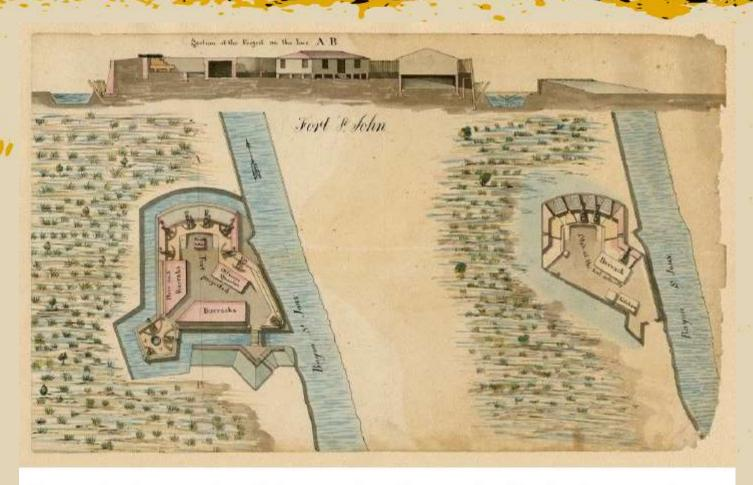


Fig. 6.4. "Plan of Fort St. John" with the proposed Fort (bottom left) and the already constructed Fort (bottom right) and the proposed side perspective on top. It is located on the West side of Bayou St. John shortly before the Bayou reaches Lake Pontchartrain. The ruins of this Fort, now called "Spanish Fort" are still there today, now surrounded by elegant homes in the Lakeview neighborhood of New Orleans. [Lafon.FortSt.John.Detail.B.St.John.1814.HNOC.970.2.1-26\_012\_.13]

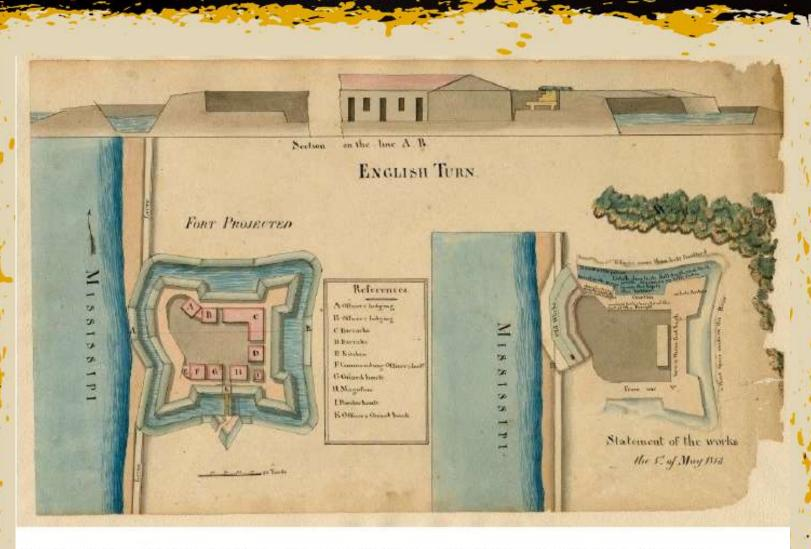


Fig. 6.7. "English Turn" Plan of the projected expansion of Fort St. Leon (left), and status of its construction as of May 1, 1813 (right) [Lafon.EnglishTurnFort.1814.HNOC.1970.2.1-26\_007\_.8]

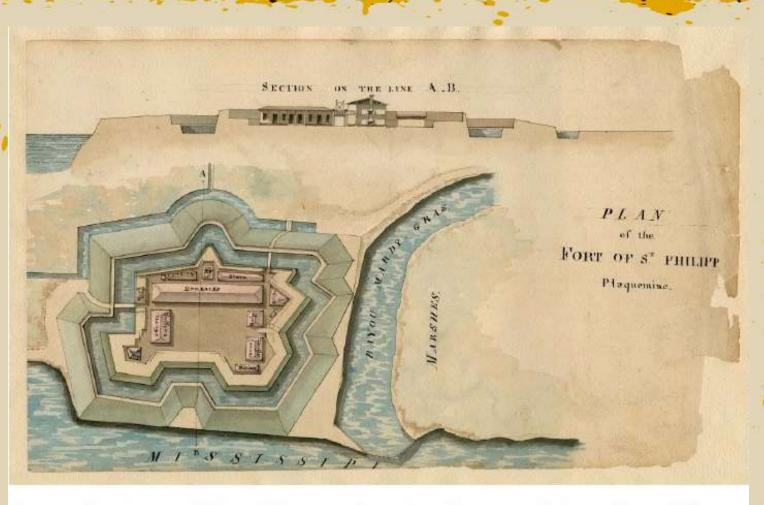


Fig. 6.8. "Plan of Fort St. Philip," which came under attack and siege by retribution-seeking British troops after the main January 8, Battle in Chalmette as they were returning to the Gulf. Their fierce siege on Ft. St. Philip proved Jackson right, who did not lift Martial Law until the Peace Treaty was signed on February 16, 1815. [Lafon.Ft.St.Phillip.Plaquemines1970.1814.HNOC.2.1-26\_005\_.6]



Fig. 6.10. "Plan of the Balise to show the position of the Passes" with defense forts—Overview map

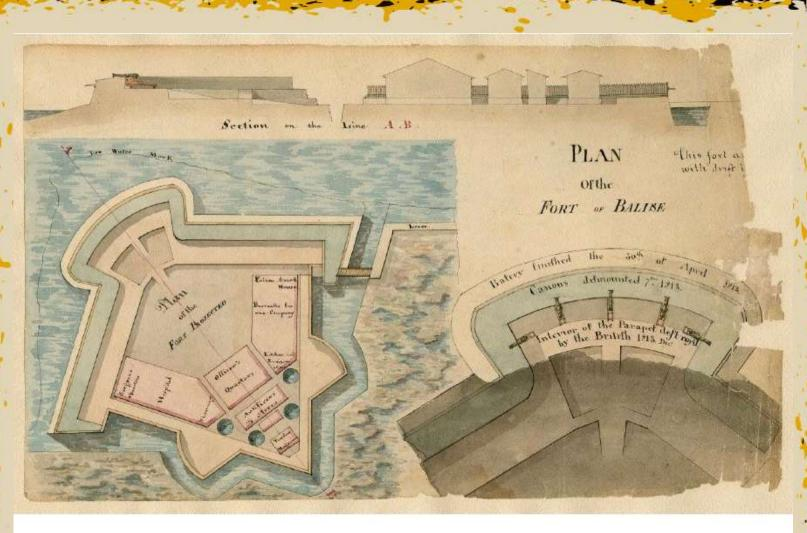


Fig. 6.11. "Plan for the Fort of Balise" with the projected Fort (left) with status report of how far the construction had progressed (right) and side view on top. [Lafon.BaliseFort.1814.HNOC.1970.2.1-



Fig. 6.12 "Plan of the Entrance of the Mobile Bay"—and area view with passes

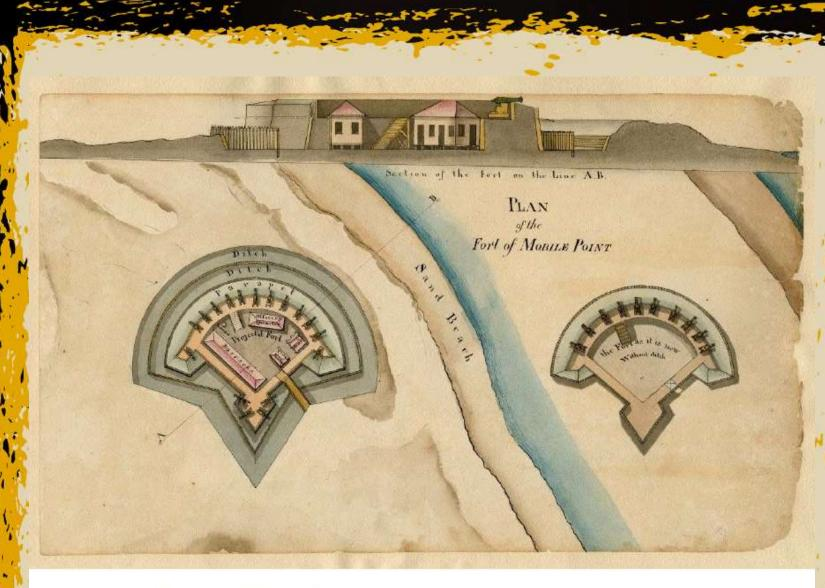


Fig. 6.15. "Plan of the Fort of Mobile Point" shows the projected expansion of Fort Boyer.<sup>25</sup>



Fig. 6.14. "Plan of the Mobile Point with the Barracks Projected" shows Fort Boyer and the projected barracks [Lafon.MobilePointFort.1814.HNOC.1970.2.1-26\_018\_.19]




Fig. 6.6. Lafon's "Plan of the English Turn" with Fort St. Leon on the West bank, its barracks located on the East bank of the Mississippi River, including the neighboring Morgan and Tremés plantations.

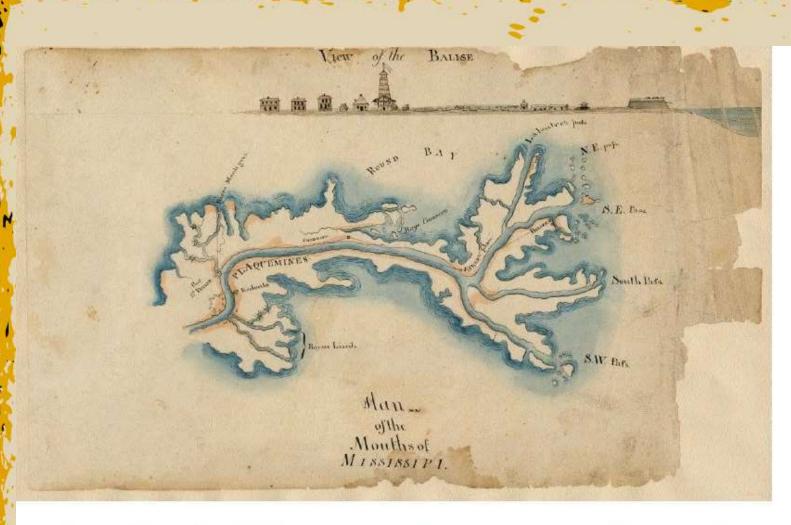


Fig. 6.9. His "Map of the Mouth of the Mississippi" demonstrates why Fort St. Philip in Plaquemines and the Balize were such contested sites. They guarded the entrance into the big river.




## NEW ORLEANS PRIVATEER AND HIS PIRATE DOMAIN OF BARATARIA



# ONE OF LAFITTE'S TOPSAIL SCHOONERS




PRIVATEER COMETA






US PRESIDENT PRIVATEER
ANDREW JACKSON JEAN LAFITTE




**JEAN** LAFITTE WITH **BROTHER** PIERRE & DOMINIQUE **YOU (1813) BY JARVIS** 




THE OLD PLACE D'ARMES.

On the left of the square, now named after the hero of the battle fought January 8th, 1815, is the Cabildo; in the centre, the old St. Louis Cathedral, and on the right the Presbytere. In the centre of the square is the celebrated Clark Mills equestrian statue of Andrew Jackson.

(101)





THIS IS A MAP OF **THE NEW ORLEANS BATTLE-GROUND BY LAFON** 1803.



de l'année 1808, et la 32 année de l'Indépendance des Etats-Unis de l'Amérique.

Je soussigné BARTHELEMY LAFON, Arpenteur député par ISAAC BRIGGS, Arpenteurgénéral des Territoires Sud du Ténnessee, certifie

"I sign, BARTHELEMY LAFON, Deputy Surveyor to ISAAC BRIGGS, Surveyor-General of the Territories South of Tennessee ..."

**ARPENTEUR** is SURVEYOR in French!




Fig. 6.16. A commemorative painting by Hyacinthe Laclotte, of the morning battle at Chalmette, January 8, 2015, in which Jackson's forces (left side) defeat the attacking Brigish (right side). Painting courtesy the New Orleans Museum of Art.




**THE BATTLE OF NEW ORLEANS 1815** 



THE BATTLE OF NEW ORLEANS.

The \$40,000 painting by Eugene Lami, executed in 1838, saved from the fire of the capitol at Baton (189) Rouge, restored and now exhibited in the Louisiana State Museum, New Orleans, La.












**CORSAIR ALLIGATOR** 







ON 29 SEPTEMBER 1820 YELLOW FEVER CLAIMED BARTHELEMY LAFON AGED 51!


THE SAME EPIDEMIC THEN TOOK HIS FATHER PIERRE, HIS 60 YO BROTHER PIERRE JNR. & 54 YO SISTER-IN-LAW JEANNE IN 1822.







BARTHELEMY LAFON'S **VAULT IN** ST. LOUIS **CEMETERY** No. 1 IN NEW **ORLEANS** 



FINAL JUDGEMENT: "THE ENTIRETY OF BARTHELEMY LAFON'S ESTATE WAS WHOLLY INSOLVENT AND UNABLE TO PAY THE LEGACIES AND DEBTS!!!"



PORTRAIT SAID TO BE AN IMAGE OF BARTHELEMY **LAFON WHO WAS** L'ARPENTEUR -**SURVEYOR - OF NEW ORLEANS** AND LOUISIANA WHOSE LEGACY OF PLANS, SURVEYS, **AND BUILDINGS HAVE OUTLIVED HIS ULTIMATE DEMISE AS A PENNILESS** PIRATE!!!



# THANK YOU VERY MUCH FOR YOUR ATTENTION ARETHERE ANY QUESTIONS?