

**FIG WORKING WEEK 2023** 

28 May - 1 June 2023 Orlando Florida USA

Protecting Our World, Conquering **New Frontiers** 

# **FIG and Pacific SIDS** Support

Pacific Geospatial and Surveying Council (PGSC)



### SPC PGSC Partnership Desk – Andrick Lal







**Diamond Sponsors** 





Protecting Our World, Conquering New Frontiers

## What is the PGSC?

- The Pacific Geospatial and Surveying Council
- Independent regional body advancing geospatial and surveying standards and capacity
- Established in the margins of the Pacific GIS/RS User Conference in November 2014
- Governed by the PGSC Charter endorsed by 11 Pacific Island governments
- Implementing and monitoring progress against the PGSC Strategy (2017-2027)
- Supported by PGSC Partnership Desk (GEM Division SPC)













Protecting Our World, Conquering New Frontiers











**Protecting Our World, Conquering New Frontiers** 

The 5<sup>th</sup> Pacific Geospatial & Surveying Council Meeting



11-12 August 2020- Open Participation
• Formal opening

Regional updates and emerging issues

13-14 August 2020- Members Only

PGSC business and governance Invitations, agenda, and details to follow

Contact pgsc\_desk@spc.int with queries













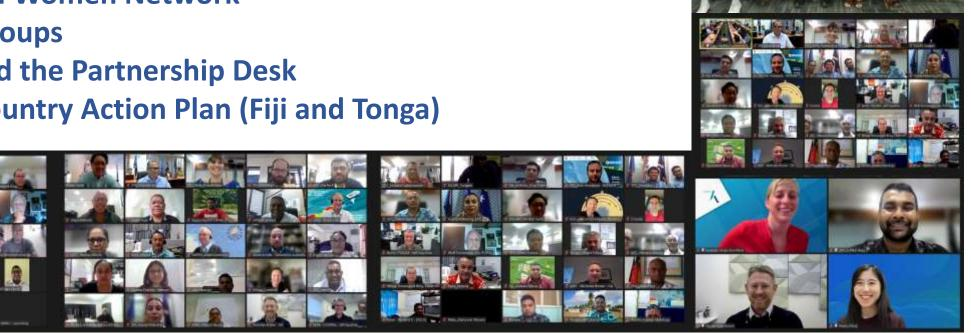


Protecting Our World, Conquering New Frontiers



## **PGSC Plenary Session 2022**

- Mid term Review of PGSC Strategy (2017 2027)
- Pacific Geospatial Women Network
- PGSC Working Groups
- PGSC Support and the Partnership Desk
- UN-GGIM IGIF Country Action Plan (Fiji and Tonga)














Protecting Our World, Conquering New Frontiers

# **PGSC Charter**

- Drafted by committee in 2014 at inaugural PGSC meeting
- Endorsed by 11 Pacific Governments at Ministerial Level in 2015-2016
- Endorsed by Fiji at Cabinet Level in 2016











Protecting Our World, Conquering New Frontiers

## **PGSC Charter**

#### Outlines

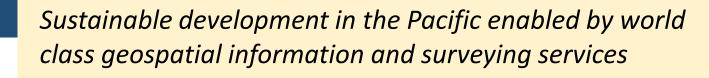
- Membership
  - Core Member (countries lands & survey, geospatial, hydrographic professionals)
  - Observer (organisation, institution)
  - Expert Contributor

#### Meetings

- Every 1-2 years
- Working Groups
  - May be established to address technical issue or conduct specific activity
- Responsibilities of Chair/ Vice Chair
- Administration & Governance
  - Governed by members



#### VISION













Protecting Our World, Conquering New Frontiers

## **PGSC Strategy**

- Workshopped and developed collaboratively at the 2015 PGSC Meeting
- Drafted by the PGSC Strategy Drafting Committee
- Edited and reviewed by MEL consultants
- Content endorsed by the PGSC in November 2016
- Officially launched at PGSC meeting in April 2018











Protecting Our World, Conquering New Frontiers



The late Prime Minister, Hon. Samiuela 'Akilisi Pōhiva launched the world's first regional strategy for surveying & geospatial development on 10 April 2018 in Nuku'alofa, Tonga Also pictured, the Australian High Commissioner, New Zealand High Commissioner, Japanese Consulate, UNGGIM, and the Pacific Community (PGSC Partnership Desk)







Working

Groups

PGSC

#### FIG WORKING WEEK 2023 28 May - 1 June 2023 Orlando Florida USA




Protecting Our World, Conquering New Frontiers

#### Positioning



Supporting countries to modernise their Geodetic Reference Frames and align to the Global model Geospatial Policy & Data Management



Supporting countries to develop policies and tools for improved geospatial information and data management

#### **Capacity Building**



Supporting countries to build existing and future capacity through expanded professional development and educational opportunities









**Protecting Our World, Conquering New Frontiers** 

## **Strategic Partnerships**

- Donor support from AU-DFAT, NZ-MFAT, UN-GGIM
- **Training** and **capacity support** from Geoscience Australia, LINZ, UN-GGIM-AP, FIG, UKHO, USP, UNOOSA, SPC
- **Equipment** and **infrastructure** support from GA, SPC
- MoU signed with S+SNZ (2018) and SSSi (2019) •
- Links with key global and regional frameworks: •
  - SDGs, UN-GGIM Roadmap, Sendai Framework, SAMOA Pathway, FRDP, FIG Suva Statement and Christchurch Declaration



Australian Governmen Geoscience Australia

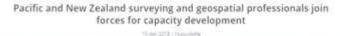
> Land Information New Zealand

> > and Spatial

UNOOSA

UNIVERSITY OF THE

United Kingdom





#### MoU signed with S+SNZ April 2018



MoU signed with SSSi Aug 2019









PGSC Pacific Geospatial and Surveying Council

Protecting Our World, Conquering New Frontiers

# **PGSC Partnership Desk**

- Geological Surveys
- Hydrography
- Oceanography
- Geospatial Data Management
- Surveying and Geospatial
- Remote Sensing
- Maritime Boundaries
- UAV Surveys

- Law and Policy
- Stakeholder engagement
- Training
- Communications Procurement
- Management
- Advocacy
- Capacity Development
- Resource Development



PGSC Partnership Desk receives SPC DG Award for Member Collaboration Dec 2018

Partnership and Collaboration National, Regional & International UNOOSA Workshop, Suva 2019









Protecting Our World, Conquering New Frontiers

## **PGSC Activities**

- Tuvalu Geodetic Surveys, Data Processing, Analysis & Reporting
- GNSS Equipment Pool PGSC Desk
- Geodetic Survey Operations & Data Management
- Datum Modernization Fiji, Tuvalu, Tonga, Vanuatu, PNG (ARoB)
- GNSS Data Processing, Analysis & Reporting
- Virtual Survey Capacity Training Survey Teams
- Fiji Institute of Surveyors Survey Congress and Website
- GNSS CORS Fiji











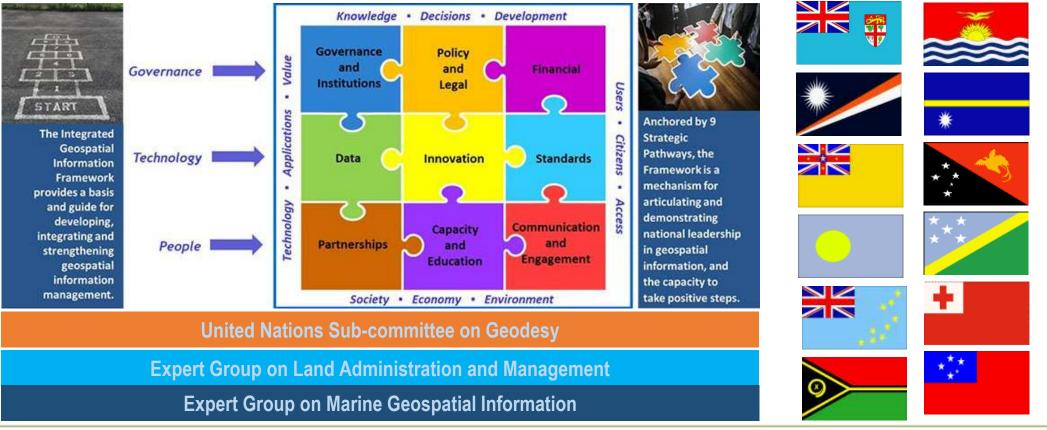


**Protecting Our World, Conquering New Frontiers** 

#### **United Nations Committee of Experts on Global Geospatial Information Management**



















**Protecting Our World, Conquering New Frontiers** 



United Nations Committee of Experts on Global Geospatial Information Management







**11<sup>TH</sup> TRANCHE DEVELOPMENT ACCOUNT PROJECT** 

STRENGTHENING GEOSPATIAL INFORMATION MANAGEMENT IN DEVELOPING COUNTRIES TOWARDS IMPLEMENTING THE 2030 AGENDA FOR SUSTAINABLE DEVELOPMENT (PROJECT 1819D)



#### ADDENDUM L

TOWARDS STRENGTHENING ARRANGEMENTS IN NATIONAL GEOSPATIAL

INFORMATION MANAGEMENT

[Republic of the Fiji Islands]







Protecting Our World, Conquering New Frontiers



United Nations Committee of Experts on Global Geospatial Information Management



KINGDOM OF TONGA

STRENGTHENING ARRANGEMENTS TOWARD AN INTEGRATED GEOSPATIAL MANAGEMENT



























dates hyberg - totals federal is presenting

### FIG WORKING WEEK 2023 28 May - 1 June 2023 Orlando Florida USA



Protecting Our World, Conquering New Frontiers

### **Kiribati and UN-GGIM IGIF**

#### Experiences

- Employing team members to work on the CAP
- Understanding what needs to done
- Being determined
- Consultation with Stakeholders
- Approval from the highest level
- Sharing our journey with our friends in the Pacific region

















Protecting Our World, Conquering New Frontiers

### **Geodetic Survey Capacity**







SALAR DES. T. DWINS. DESERVATION START DATE/DAY: 09/11/2014 Vru time: 2257hrs DESERVATION HED DATE/DATI 17/11/2015 ITTO TINE. GOOTher UNITE MACHINES TYPE: TRIMALS MODEL | TRIMBLE BIG anniki mammun: 5333441663 FIRMMAR VERSION: 4.03 DEEP ANTERNA TYPE: TRIMOLE MODELL: TRMB10 ORDITAL HUMBER 5333441468 HELDET OF ORDE ANTENNA ABOVE STATION MAKE: 1.643m (VERTICAL MEADURNERT) DRACKSFYICS OF THE POLLY ON LOS MAIN ANTHING THAT THE AUTIONS HEIGHT REFERE TO: QUICE RELEASE

ANTERNA REIGHT TO ARP - 1.692m

ATTACK ADDITIONAL INFORMATION AND DIAGRASS TRAT MAY BE DEFTLY OF PERSONS PROCEEDING THE DATA AND ADALULING THE DESCRIPT.









mble

Protecting Our World, Conquering New Frontiers

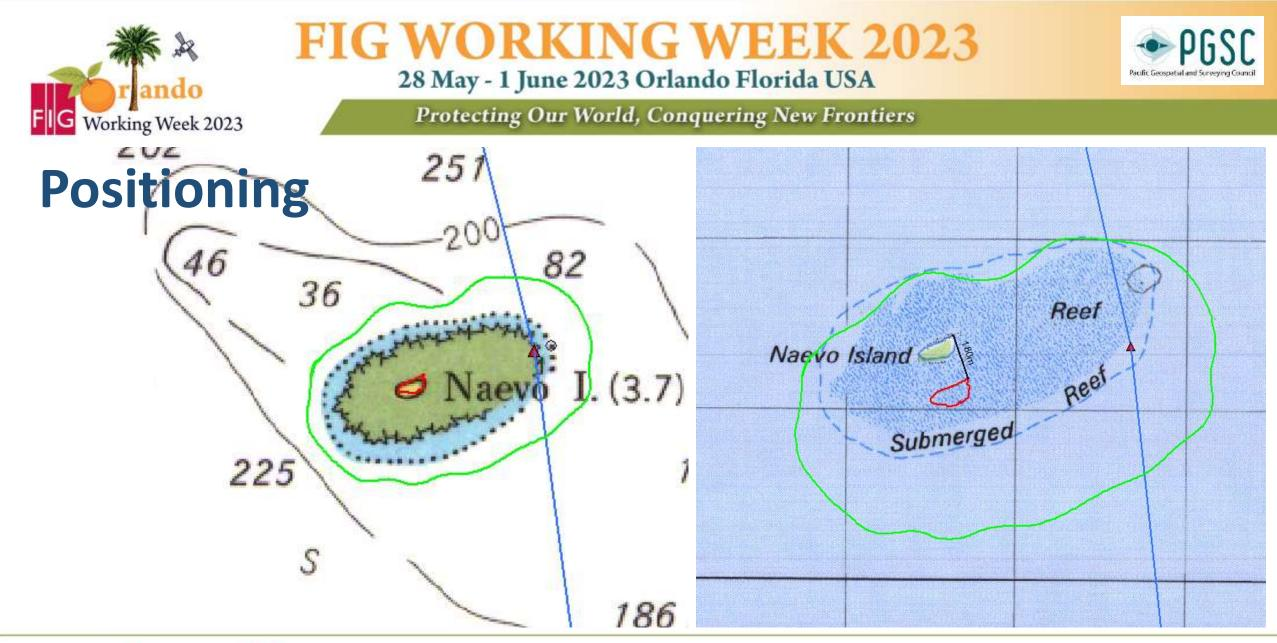
### **Geospatial and Geodetic Data Management**

COUNTRY: FIJI	MINISTRY OF LANDS &	POINT ID: BULE		0	Fiji	Gee	odetic Stat	ions Surv	ey C	amp	aign	Meta	data			Station ID	Start time	Duration	Campaign	File Name
SLAND: VANUA LEVU PROVINCE: MACUATA	MINERAL RESOURCE CONTROL SECTION	DATE: 26-01-20 LDP: #J133	Station ID	Station Name	Occupation Period	Interval	Receiver Type	Antenna Type	Rinex Versio n	Vertical Ht (m)	Rinex Height	Antenna Method	Firmware	Checked By	Field Operators					
The state		LAUT	Lautoka	Continuous	3560	SEFT POLARIXS	JAVRINGANT_DM	5.2.0			ARP			GA	CEVA	10/11/19 1200hrs UTC	7days	Phase 1	16633153.19 16633133.19	
Steep			54/V1	Street	Continuous	19er	Trimble NetRS	TRM59971.00	4,19			ARP			SPC .					16633140.19 16633201.19
			LABC	Labate	Continuous	Iser	VWET107-D	HI-TABGET AT-53501	9.02			ARP	C100		CONTROL	BUKE 10/11/19 1200hrs UT		7days	Phase 1	42703140.1
9 0 0 0 0 0 0 0 0 0 0 0 0 0 0 0 0 0 0 0		NABC	Nabouwalu	Contineous	1301	HI-TARSET VNET10T-D	HITAT53505(HITS)	3.02			AID	C200	ĺ.	CONTROL	1200hrs UTC		00hrs UTC		42703150.19 42703160.19 42703170.19 42703180.19 42703190.19 42703200.19	
		TAVE	Taveuni	Continuous	lser	HI-TARGET VNETLIIT-D	HITATS3501(HITS)	3.02			ARP	000	1.	CONTROL						
Ţ,			KORC	Koro .	Continuous	last	Leica GR50	Leica AR20	3.02			ARP	4.11.606	[	CONTROL					
Steep		LARC	Lakeba	Continuous	1180	Letica GR50	Leica AR20	3.02			ARP	4.11.606		CONTROL						
		ONOC	Ono-i-Lau	Continuous	3.54%	Leka GR50	Leica AR20	3.02	1		ARP	4.11,609	S	CONTROL	NAKO 10/11/1	10/11/10	7.1	Phase 1	NAKO3140.	
Locality Diagram Nail Ta Scale	KADC	Katlevu	Continuous	1300	Leica GRS0	Leica AR20	3.02	5		ARP	4,11.606	3	CONTROL			10/11/19 7days 1200hrs UTC				
UNTRY: FUI AND: VANUA LEVU	AND: VANUA LEVU MINERAL RESOURCE	POINT ID: ROGA DATE: 25-01-20	NOTC	Ratuma	Continuous	tier .	Leica GR51	Leica AR21	3.02			ARP	4.11.606		CONTROL	OALA 10/11/19 1200hrs UTC	7days F			
OVINCE:BUA	CONTROL SECTION	LDP: FJ134	CEVA	Cava-i-ra	7 DAYS	1101	TRIMBLE R10	THMA10	3.02	1.642	1,652	Bottom of Notch	4.83	MT&MR	Poste			Phase 1	MOAL313	
Roboseek Lossee Kan Ross	Noboleely	thy Front	aurer.	Delainabukeievu (Xadavu)	7 DAYS	Misec	TRIMBLE NET RS	TRM557973.0	3.02	1.978	1,934	Battern of Notch	5.37	MTEMB	Sakumeni	UNAV 1	AV 10/11/19	7days	Phase 1	UNAV3140
		NAKO	Nakorowaro (Gau)	7 DAYS	losec	LEICA GS10	LEIAS10	3.02	1.365	1.625	Hook height	5.05	NULLAR	Sica		1200hrs UTC	· ·		UNAV3130	
		Delaforoge	OALA	Rorokoli (Moséa )	7 DAYS	10sec	LEICA GPS 1250	LEIAX1202	2.11	1.404	1.764	Hook height	4.0	MTEMR	Novitalai	СІКІ	10/11/19	7days	Phase 1	CIKI3130.1
			UNAV	Lakoba(GPS - Yadrana)	7 DAYS	ises	LEICA GS16	1.00516	3.02	1.16	1.740	Hook height	8.0	NTEMR	ieconi		1200hrs UTC			
			Cikobia-i-lau	7 DAYS	15045	LEICA (510	1614510	1.02	1.331	1.693	Hook height	5.05	MTEMR	Gabiriete	LULU 10/11/19 1200hrs UTC			Phase 1	LULU.19o	
		LULU	Cokatulu (Cicia)	7 DAYS	10sec	TRAMBLE NET RS	18//057971.0	3.02	1.751	1.707	Bottom of Notch	4.85	MTEMR	Daniel						
	.)>		MTKU	Matuku	7 DAYS	10165	LEICA GPS 1200	LEIAX1202	2.11	1.261	1.623	Hook height	4.0	MTEMR	William C	МТКО	10/11/19	7days	Phase 1	MATU313
			OGEA	Oges Driki	7 DAYS	10sec	LEICA GPS 1200	LEIAX1202	2.11	1.185	1.545	Hook height	4.0	MT&MR	LMI		1200hrs UTC			
Fr M:	1º/1/	dily Glogram Not Ta Scole	VATO	Vatoa	7 DAYS	allan	LEICA GPS 1200	UDAX1203	2.11	1.272	1.632	Hook height	4.0	MTEMR	Niko	OGEA	10/11/19 1200hrs UTC	7days	Phase 1	OGEA3130





Diamond Sponsors









#### **Protecting Our World, Conquering New Frontiers**



eizyanne Hicks shared a post. ember 16 at 9:31 PM - 🚷 World GIS Day and the Geospatial field on Fiji TV this morning!

Home = Updates from SPC = Web Stories

...

Mapping our Pacific Geospatial Future







https://www.facebook.com/groups/3998884766792177

idunications & C

#### **Pacific Geospatial and Surveying Council**

#### O Public group - 1.3K members

NUMBER OF STREET, STRE	Part of a first or an and a second	W. A.	Accessive Processing of Contemporary Street, S	Strategy of the Property of TWN parts, or to optimize their backs for the Strategy of the OMET, or the Strategy of the Strategy of the States of the Strategy of the Strategy of the Strategy OMET, and the Strategy of the	In Maria dan
Eveloping challenges brough for territors, Facilie Concept of a Surveysite Concept Profile and the Particle Concept (1970) Particle Concept (1970) Par	The second secon	A second	Fig. 40 - Figure A. A description of the figure and the set of	MCD to the last seture of the seture of the seture of the seture of the seture transmission of the seture of the seture of the seture of the seture of the seture of the seture of the seture of the seture of the seture of the seture of the seture of the seture of the seture of the seture of the seture of the seture of the s	Research of the second
b) Recording the is a prime of Prior to improve and increases of a prime of events within the transition of the second Prior for groups of the prime of the second Prior for groups of the prime of the prime of the second biology of the prime of the improvement of the prime of the prime of the second	provide and Property of Condition Interpretation Dependence of the Interpretation Interpretation Dependence of the Interpretation Dependence of the Interpretation of the Interpretation Interpretation of the Interpretation of the Interpretation of the Interpretation Interpretation of the Interpretation	emprovements on the UKA. This because estimate the start and the UKA is the start of the start and the start and the start instantian start is a start and the start instantian start and the s	Is described in the second	product damage data to the constraints product the instance of the second second data to the method of the second data to the product of the second second second data to the product of the second second second second data to the product of the second s	
sector durante provention de la calebia e una misjonetera con constructiva de la calebia es, es discutiva i communita (1922), constructiva de discutiva de la calebia de la constructiva de constructiva de la calebia de la construc- tiva de la constructiva de la constructiva esta constructiva de la constructiva de la constructiva de la constructiva esta constructiva de la constructiva de la construc- tiva de la constructiva de la constructiva esta constructiva de la constructiva de la constructiva de la la constructiva de la constructiva de la constructiva de la const	No. 49, Inc. 1, and a Hostmany Probability in Profile. Means of American Marketing Profile American American Marketing Profile American Am	exceeded one and the larger descents a segment tool to a fait facility in a segment too and to a segment of the larger pair and with the sector of the larger pair and the larger descent of the larger pair and the larger descent tool and the sector of the sector of the larger descent too and the sector of the sector of the larger descent too and the sector of the sector of the sector of the larger descent too and the sector of the sector o		Contract (CT) Wire State or presented the contract of the contract of the contract of the entraction of the contract of the contract of the state of the contract of the co	and the set of the set
And to be the second se	It is a provide a second of the base of the second second second second second second in the second second second second second second second second second second Research as a second seco	and the in-particular in-constant designs in the particular in- stant and the particular in- terior and the particular in- terior and the particular in- partment of the particular in- terior in- iterior in-		- set of a set of the set of t	
	<ul> <li>Model and definition of encourses increases that are presented in terms of the second second second second metal second second second sec 4. Representation</li> </ul>	control of a description of the second secon		1. Spectra strain, and an extension operation of a strain of a strain strain barry of a strain of a strain strain strain barry of a strain strain barry of	
<ul> <li>The transmission of the transmiss</li></ul>	<ul> <li>Constant P For J For Amazona</li> <li>Constant A Station</li> <li>Station J For Constant Amazona</li> <li>Station Amazona</li> <li>S</li></ul>	12.30	X	Comparison of the last to be complete out and any second second second second the second second second second the second second second second distances and second second second second second distances and second second second second second distances and second second second second second distances and distances and distances and distances and distances and distances and distances and distances and distances and distances and distances a	
				The ability of the left of the	
M area through inte					-



00	Celine Becker, Jeff Aquil	ina and 42 others			2 S	hare
	பீ Like	Comment	6	Share		
63	Write a public commen	t	୍ଲ ପ	) @ 0	1	Đ







NTERNATIONAL FEDERATION OF SURVEYORS

**Diamond Sponsors** 



Protecting Our World, Conquering New Frontiers

## One Pacific One Map.

**24** Pacific Countries and Territories

**30** million people

**42** million square kilometres

**30%** of the world's Exclusive Economic Zones









Protecting Our World, Conquering New Frontiers

### **Thank You and Vinaka Vaka Levu**

Mr Andrick Lal SPC Pacific Geospatial & Surveying Council (PGSC) Partnership Desk Email: <u>pgsc\_desk@spc.int</u> <u>http://pgsc.gem.spc.int/</u>



