

# **FIG WORKING WEEK 2023**

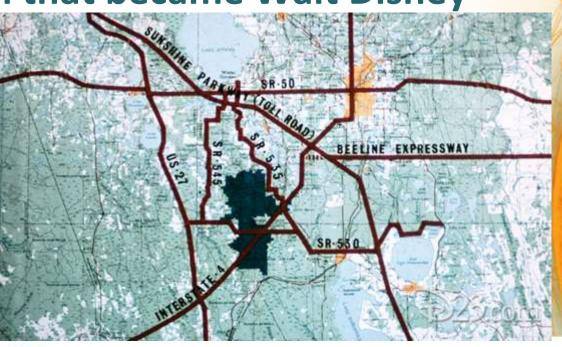
28 May - 1 June 2023 Orlando Florida USA

Protecting Our World, Conquering New Frontiers

# **SURVEYING "PROJECT X"** The Boundary Survey for a secret land acquisition that became Walt Disney

World

Beverly Hart Jones, PSM











**A. C. Hart** - Old Dixie Highway at the Orange and Osceola County line, 1920's *(Florida Archives)* 

	2 d.				S ADDITION COLONY		South San	ge 29	The 1 The 1	N.W.2 of the P N.E.2 of the P S.R.2 of the P t of the N.E.2	$1.E{\pm}^{+}$ and The $5.U{\pm}^{+}$ - The N	N.y of the S	.W. $\frac{1}{2}$ of the N.E	$1. W_{-\frac{1}{2}}^{\frac{1}{2}} - The S$ $1. \frac{1}{2}$ and the S	$\frac{1}{2}$ of $\frac{1}{2}$
311.8	331.0	331.8	311.8	311.8	331.8	331,8	311.8	331.8	331.8	331.8	311.8	311.8	331.8	331.8	311.8
1	2	3	4	5	6	7	8	9	10	11	12	13	14	15	16
10		8 2 1								8		6	é	6a)	
	* 7	1.2		9				24.2		2		44			
	53	- 10 C		(1) (1)			0.0.1					1	81,1		
		2 2			5										
		14	1.1	1											-
		În al l				3472		· ·							(m -
	. e 2			-				9			.9	3			
	54 <sup>- 61</sup>	8	24	*			4	4			1	4			ł –
	90.0	Ger Th	Sec.							1-40			1450/2	1	
32 *	31	30	29	28	27	26	25	24	23	22	21	20	19	18	17
1	5724	2.4 22.5						41							1
33	34	35	36	37	30	39	40	41	42	43	44	45	45	47	48
÷	8 <sub>2</sub>	8	3	a			0	2			0.8	20			
			3	-				4				*		5	1
		1				- Si									÷.,
311.8	331.0	331.8	311.8	311.8	331.8	331.8	311.8	311.8	331.8	331.8	311.0	311.8	331.8	331.0	311.0
17. 1			9		1	1	Presper (	colony Lands.				16- N		1	1

State of Florida County of Orange

Personally appeared before med. C.Hart Surveyor who being duly sworn deposes and says that the above is a correct survey of the above described land; A. C. Hart. Sworn to and subscribed before me this 19th day of Jany 1915.

P. H. Shine. Notary Public, State at Large. (Notarya/Sea() My commission expires Jan.13/18.

State of Florida County of Orange

Personally appeared before me D.B.Sphaler who being duly sworn deposes and cause that he is the owner of the above desoribed lands. Sworn to and subscribed before me this 19th day of ier 1915

day of Jan. 1915. D. B. Sphalar. (ct. Ct. Seal) By Joffillians D.C.

5-24-39

FILED AND RECORDED THIS 19th DAY OF JANUARY A.D. 1915.

B. M. Robinson Clore By. J. Ollillians. D. C.

## PLAN of

# LAKEVIEW HEIGHTS

#### Orange County Florida

-1

The Correction of this Plan is recorded in Plasboots E pages 39 = 40 attes B. M. Robinson Clerk Ry 2. Phillinger B.C.

#### Subdivision of

Seccreption	bedton	Towers.	Silver	Quese
w tz	27	22	28	320
W/2 of SW/405E/	22	22	28	20
E/2 of SE /4	28	22	28	80
NW /4 of SE /4	28	22	25	40
N/2 of NE / tof SU /	26	22	2.8	20
5/2 + 5274 + NW /4	28	22	28	20
NE /4 of SE/4 - INWA	23	22	28	10
N/ of NW/+	39	22	28	80
	-			590

Reads and Awnues instuded in a troage Boolevard around shore of laws to be 80 ft wide Personally appeared before ma Walter W. Rose who depension and says that he is the Secretary of the Iake Usew Beights company and that each company is the numer of above dependent property Walter W. Rose Secretary Sworn to and subscribed before me this 19th Ray of July 1914 MJ-Hart Rotary Pecker Statestage (Notanal seei) they commission topins VII.1 Reservally appended before me. O.L.Hort. who depress and says that this plan is a Belininary survey of the above described lands Swom to and subscribed lapse me this 13 day of July 1914 1922 Shart Notary public State Alarge

(Motorial seal) Thy communican expires 4-15-17

Silved in office and Recorded in Plotbook E pages 32-33, this 14 day of July 1914 BMR Robinson (Ce Ce Seel) Clark Ce C.t. Sy A.Plantliame SC.



Butter Rosnar

Q.C. Hart Surveyor + Draughtomon

> A.C.Hart Surcayor Orlande, Ha Santa Turks 200' June 141914

41

64.

42

10/12 000

5.

40

43






THE FLORIDA


Society of Professional Land Surveyors THIS IS TO CERTIFY THAT WILLIAM C. HART

IS ENTITLED TO ALL THE RIGHTS AND PRIVILEGES OF THE ASSOCIATION IN THE GRADE OF

12/31/68 EXPIRES



William C. "Bill" Hart





FALL CONVENTION

### OCTOBER 2-5





# Surveyor In Like Breeze



WILLIAM C. HART, 42, Democrat, Windermere, married, two children, B.S. in Engineering, Veteran county surveyor for 14 years, incumbent, unopposed. Graduate Indiana Technical College.

Form 162	1	1 all			Constant of
	CERTIFICA	TE OF NON	INATION	ſ	
STATE OF	FLORIDA.	}			
	SUPERV	Office of	ATION		
		Orlando,		May 20,	19.54
This is to certify that	Honorable	Mn. C. Hart			
was nominated as the DEmo-	cratic candida	te for the office of	County Sa	rveyor	
		in and for	Oran	ge	County.
at the Primary Election held o	m thehth	day of . Hay 20,	., 19	g received the high	est number of
votes for said office at said ele	ction, as shown by t	he Election Returns of	on file in my off	ice.	

Digie & Barber

Supervisor of Registration



# Disneyland Anaheim, California

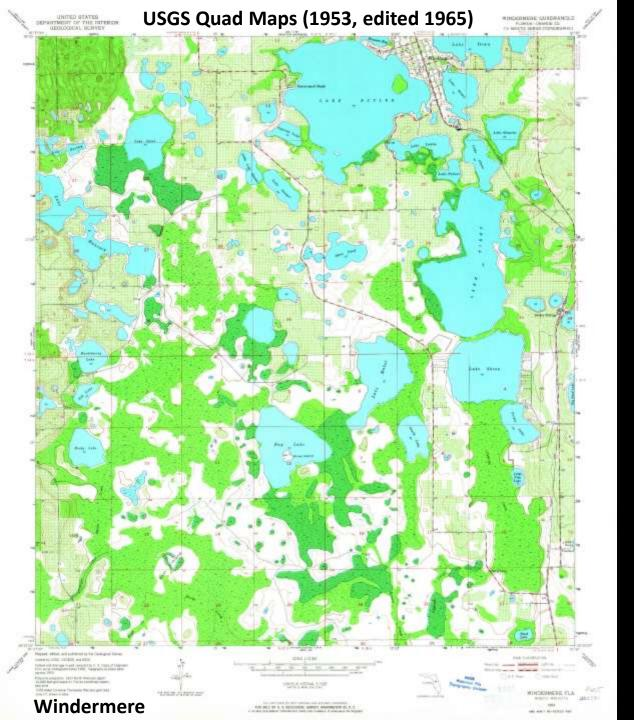




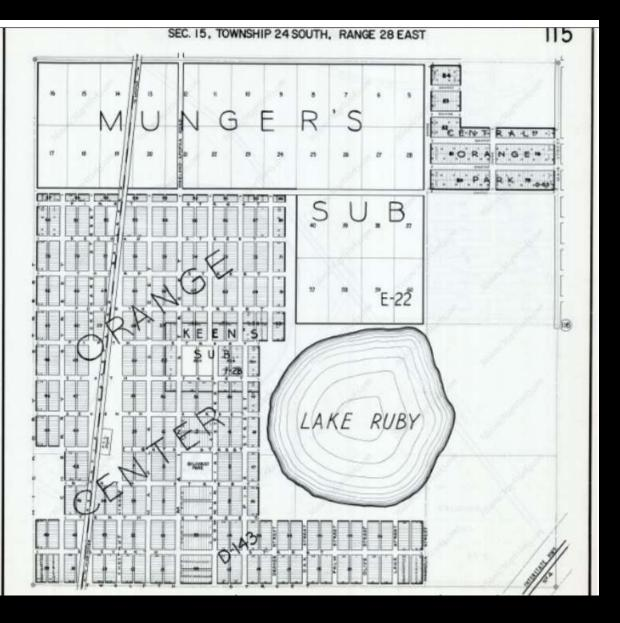




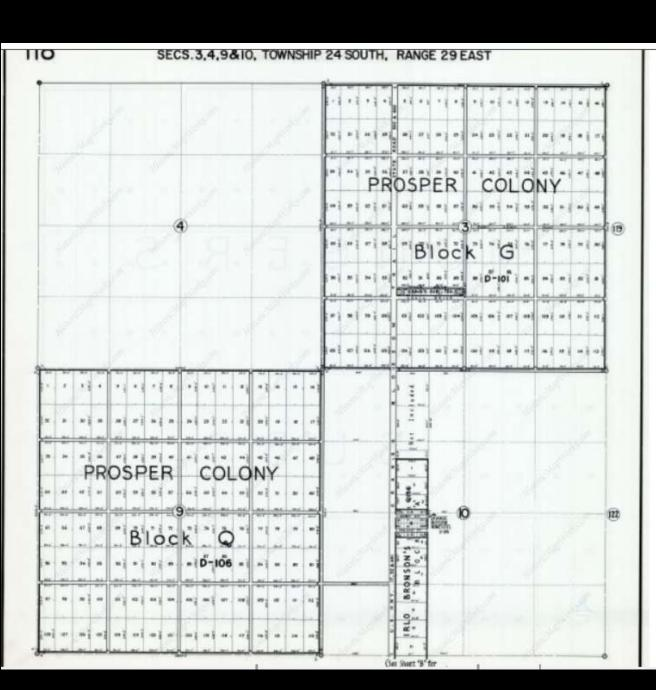
Aerial Photos, Florida Archives








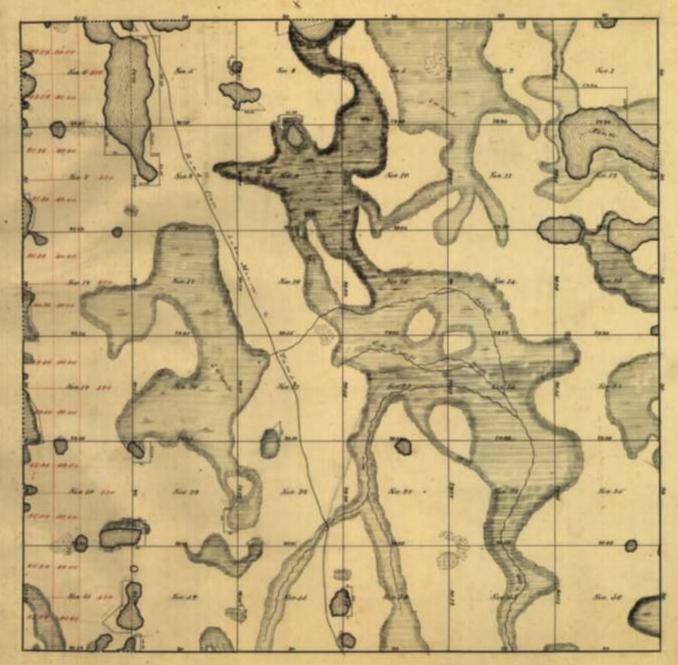
1962 Tax Maps – Subdivision Atlas





Disney Legend, Robert "Bob" Foster AKA "Bob Price"

### TXXIVS RXXVIIE.



Land District Cast State of Florida.

Table of Backerson No star the store the star the store 2 4.2.8.40 20 4.00 20 20 4.2.8.50 20 4.30.51 8 4.2.8.80 21 4.2.8.24 20 4.2.8.50 20 4.00.50 5 0.00 as 10 + 100.00 20 + 10.00 00 + 10.000 A PARAF OF PERSO 80 PARAF OF MAR 80 \* \*\*\* \*\* \*\* \*\*\* \*\* \*\* \*\* \*\*\* \*\*\* \*\* 2 4+4.74 20 +1.1.24 20 204 20 24 41.0.00 3 474.74 27 +2.04 20 20 40 41.00 3 474.74 27 +2.04 20 4 474.74 27 40 41.00 4 474.74 20 4 40.00 4 40.

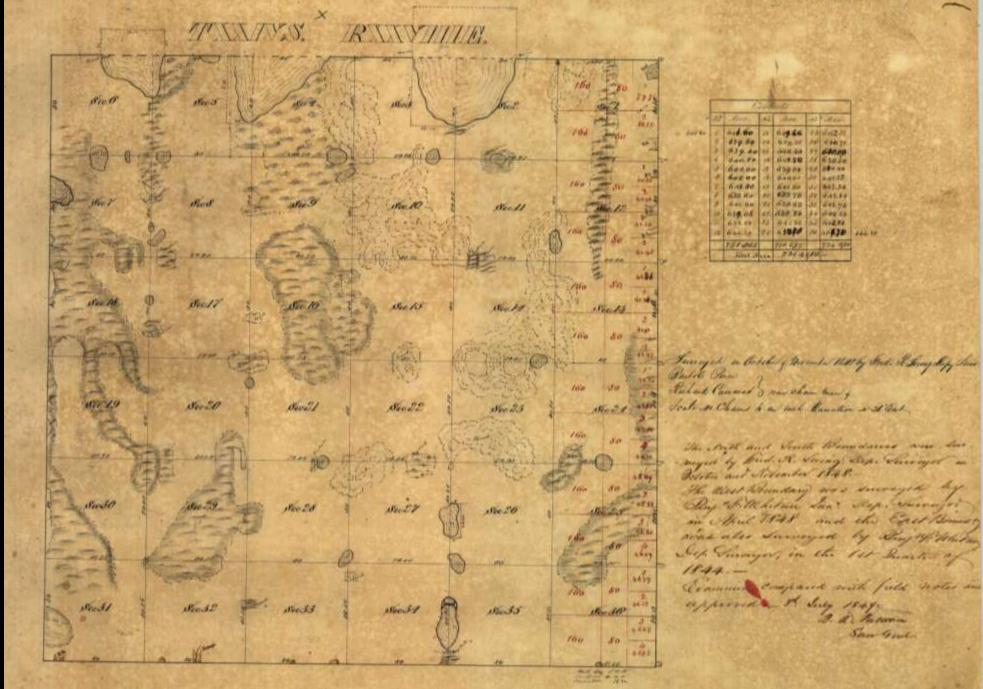
Donation of the de and Case .

Sunger - the and of court was to and the for the stand of the second of

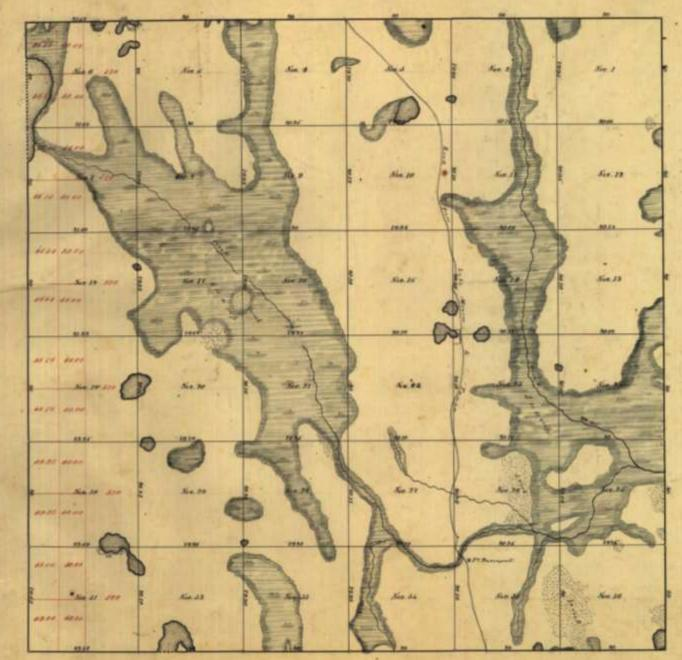
General and will just to to & affarment & they shat



East Storida



### TXXVS RXXVIIE



#### Land District East State of Florida.

Table
of resultant/

Re
views
See
views
See
views

S
views
See
views
See
views

S
views
See
views
See
views

S
views
See
views
See
views

V
views
See
views
See
views
See
views

V
views
See
views
See
views
See
views
See
views
<td

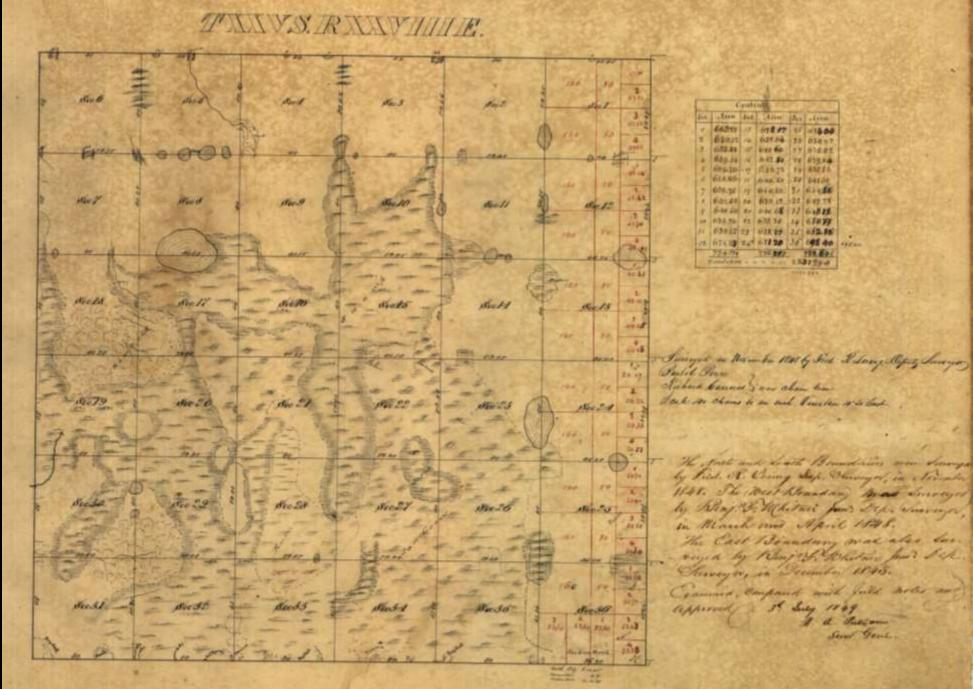
Anno W Love

have a the and a thread and a thread and a start of the s

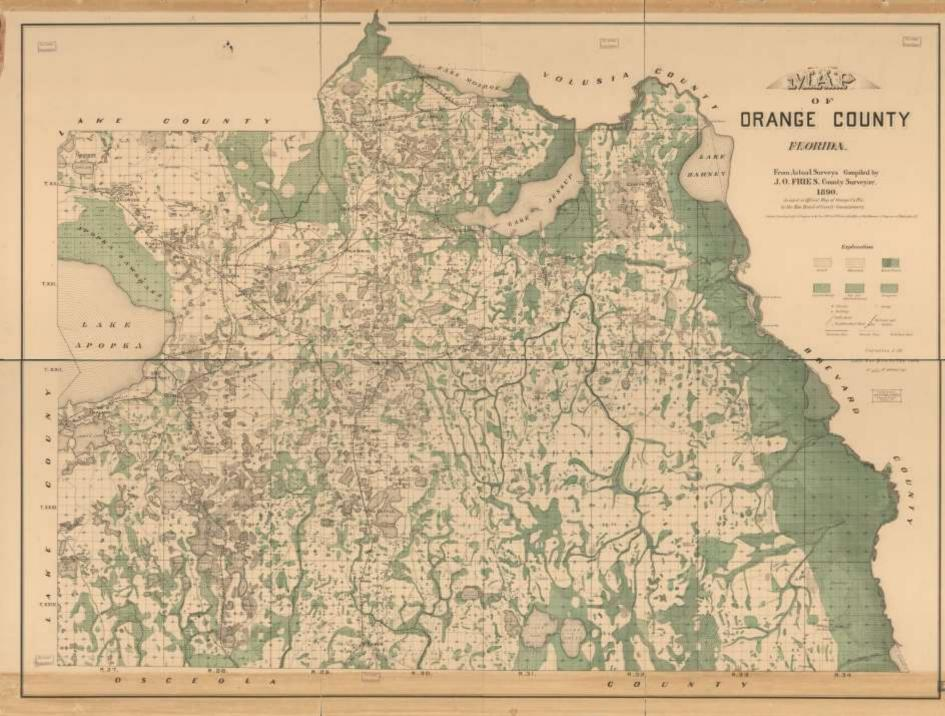


East Storida.

Sever Gene



J. O. Fries Map of Orange County, Florida 1890



# You Are Here






















BILL HART AND GEODIMETER PART

## 12,450 Acres Measured In Six Weeks

What does a survey or winn be hat to survey 12.410 scree is past ats more search?

That even the question facing Bill Hait, County Surveyor, when Florda Resch Lands, Inc., and sum to schert a proposal for a survey of the Densetive proposal for a survey of Orange County.

BECAUSE the purchase of the property by understilled principals for a reason "revelory plast," depended show an assistant every in stillingly short time, it was obvious to flast the transformered time in their gauge measurement and and "chait gauge" measurement and and

The only answer space-car emitricks instruments detectioned in Secondar which offeres accuracy and estatuable by normal serveging means and - most important speed.

"So I took a deep breath and environt a Geogrammer," and Hurt, "and thes resideed that is too it devently, I would also have to have a Theodelin instand of a tracat."

**HANICALLY**, a Geodieseter is an detreduets: accordin distance remananling instrument which aren a bourn of light shot from the instrument to a statust reflictor which insertes it back to a receiver in the instrument which automatically registers the distance. Corrections for improvture and pressors make its readings even more precise. We plotting even, diagong a measuring "cham" is necessary, sithingh lines of right must sometimes be not through wooded areas. Essentially 8 is units similar to radar, employing light instand of andio marssi.

So precise is this morraneer that the ardinary surveyor's transit is and coonsidered accounts involved to masave the angles involved flarits partness of a much reste cooly. Theodolites are used estimations in living up and laser-living standards at marky Cape Restandy.

AS AN ENDERATION of the fasturthe analysis of ontainable by the use of each "seace apt" instruments and methods. Hart's periodeler sarvey of the 12.438-arre mart received the according winding of all of the property likes that make up the boundary. Bacause these lines artdown parein & newghi tree for some they a half-ship without making a right-angle ture to the right or left. the toral distance of the fewerdary the toos starting point, amudal the property, and hack to the same point covered about towners sight and a half railed.

Reverse y's of screege attacks "Court" compare to the exact begins ing points with complete accorners day to the formal any territation errors to be formal in remanning a flag in rangh territation. These factors can cause a "charge error" of energy territors even puedle in a corryse of the site

Finaling it hard to betwee sold precise figures, blast currefully methodot all readings and computetions, requiring an IRM electrons computer in Ann Artes, Michigan, Data was telligraphed to the compane center and surrange figures were remarked the following day. Everything therized and corrards and the results new process to be true.

"WHILE the geodiments would be of inite rather to estimating a brane bat," mighting Hart, "In one is accessing surveys, over difficult terrant and aurous latter, spens of a new size of surveys were before elementable." It serves a fer vey from the original flowerment correspond Pheroia where a group of the used and surg a magnetic charges with bards emagnet, "reage of the used and energy a magnetic charges with bard energy a magnetic charges with bard energy a magnetic charges with bards enought "reads," mound out the original account correct of the state original sectors correct as the sectors of the sectors correct as the sectors of the sectors correct as the sector of the sectors correct as the secBASICALLY, a Geodimeter is an extremely accurate distance-measuring instrument which uses a beam of light shot from the instrument to a distant reflector which bounces it back to a receiver in the instrument which automatically registers the distance. Corrections for temperature and pressure make its readings even more precise. No plodding crew, dragging a measuring "chain" is necessary, although lines of sight must sometimes be cut through wooded areas.

So precise is this instrument that the ordinary surveyor's transit is not considered accurate enough to measure the angles involved. Hart's purchase of a much more costly Theodolite was thus necessary. Theodolites are used extensively in lining up and launching missiles at nearby Cape Kennedy.


The Orlando Sentinel July 4, 1965



"So I took a deep breath and ordered a Geodimeter," said Hart, "and then realized that to use it correctly, I would also have to have a Theodolite instead of a transit."



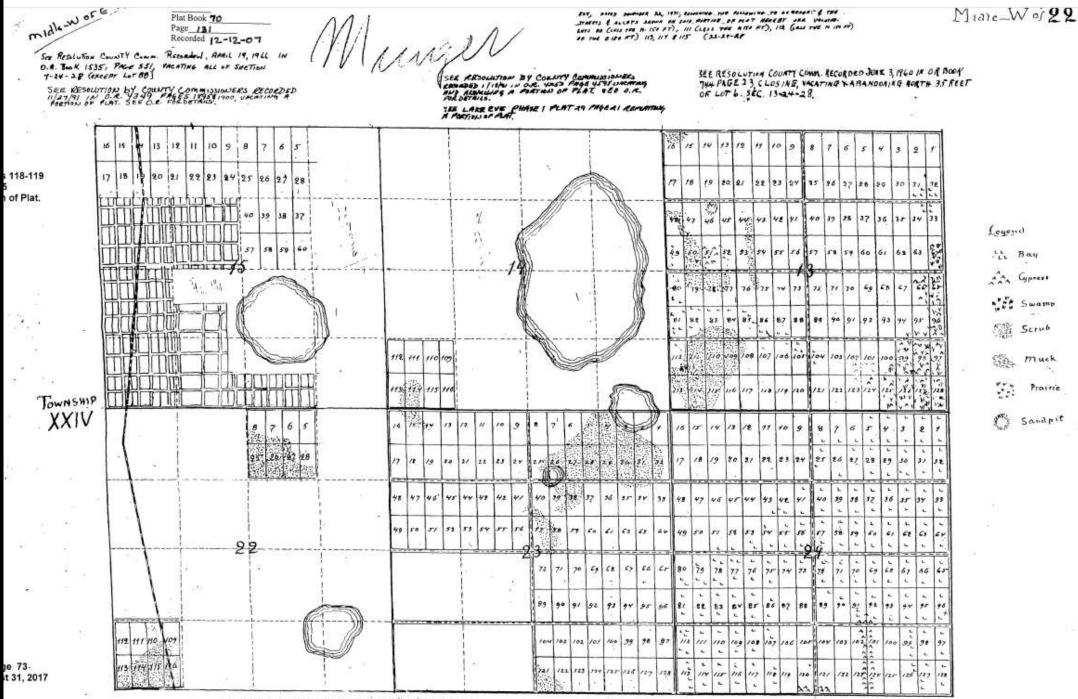




Orlando Sentinel Real Estate-Financial	Land SalesBuilding News	SECTION B Sunday July, 4, 1965
'Space Age' Devices Se	et Surveying R	Record

TO THE AMAZEMENT of Hart and other engineers in the area, however, the error of closure was found to be only .13 foot in one direction and .20 foot in the other a total error of approximately two inches! This is ten times more precise than the finest work resulting from the best methods utilizing conventional equipment — transit and tape.

Finding it hard to believe such precise figures, Hart carefully rechecked all readings and computations, employing an IBM electronic computer in Ann Arbor, Michigan. Data was telegraphed to the computer center and acreage figures were returned the following day. Everything checked out correctly and the results were proven to be true.



RANGE

JER RESOLUTION COUNTY COMM. RECORDED JONE J. 1960 . IN OR DOOK 744, PAGE 23, CLOSING EASEMENT OVER THE

SEE RESOLUTION COUNTY COMME O.R. BOOK \_ 210 3 .. Prise 350 Detro Amuse 16 1971 - Manute all the

# The Price and Location of THE MUNGER FARMS


Make them Ideal Homes or Investments. Have you selected yours? If not use the following Application: MONTHLY PAYMENT APPLICATION.

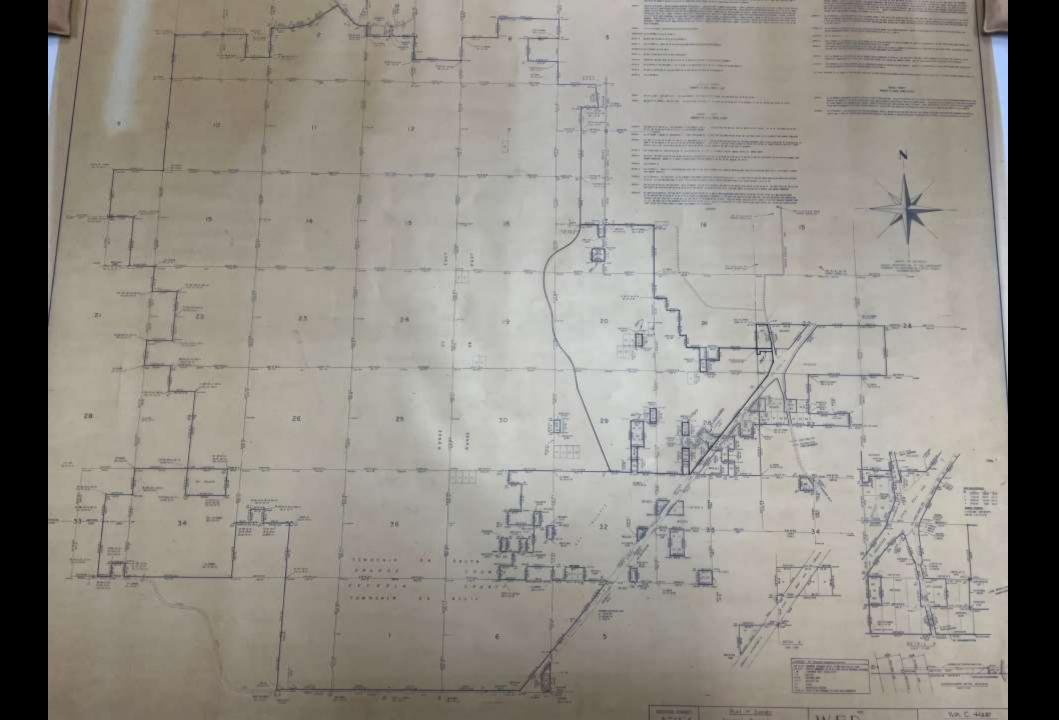
WILLIS R. MUNGER, 517 Francis St., St. Joseph, Mo. Dear Sir: Find enclosed \$ ...... as first payment by me on a ..... acre Munger Farm in Orange County, Florida. I agree to make furthen monthly payments, as per your schedule, until my farm has been paid for. The price is to be \$20 per acre, without interest or extra charges of any kind, and you will guarantee title and pay all taxes until I have completed my payments.


In making remittances, please follow the schedule given here: \$ 5.00 cash and \$ 5.00 per month buys a five-acre farm. 10.00 cash and 7.00 per month buys a ten\_acre farm. 20.00 cash and 10.00 per month buys a twenty\_acre farm. 40.00 cash and 20.00 per month buys a forty\_acre farm. You are given immediate possessi on without signing further agreements as soon as you have made a single payment on your farm. 

Address... ... ... ... ... ... ... ... ... er call on LEN J. MUNGER, the Orlando Representative,

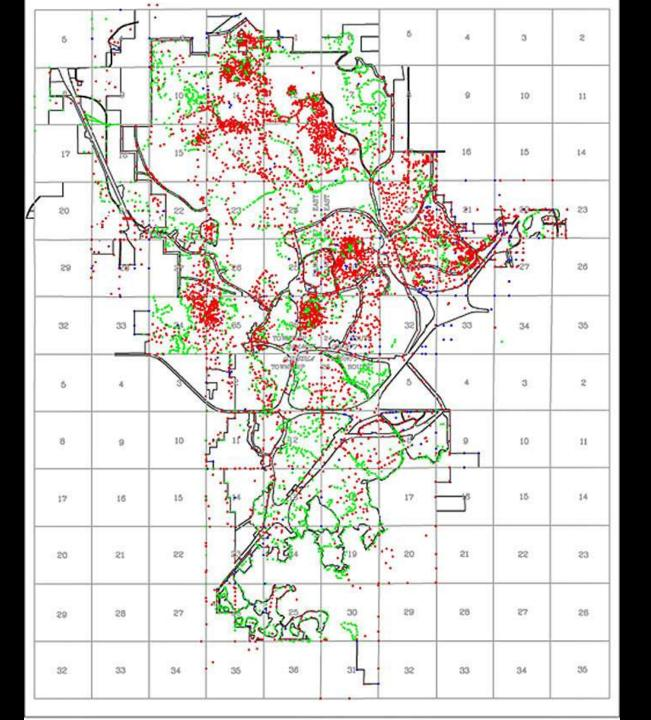
Office With C. S. McEwen, 3 Doors South of Postoffice.







BASIS OF BEARING: SOLAR OBSERVATION AT THE SOUTHEAST CORNER OF SECTION 18, T 24 S, R 28 E. DECEMBER 24, 1964 Walt Disney World Control Network





Walt Disney, General William "Joe" Potter, Roy Disney November 15, 1965 – Cherry Plaza Hotel, *Florida Archives* 



Bill Hart, Walt Disney, General Potter, Roy Disney, Card Walker, Admiral Fowler

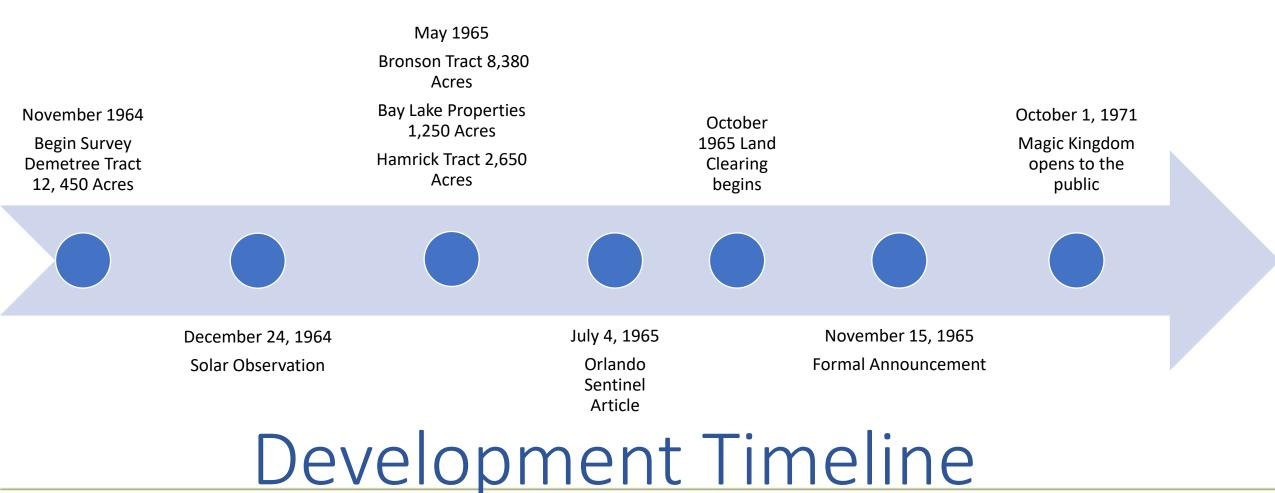


Magic Kingdom early construction (looking South-Seven Seas Lagoon at the top)



## FIG WORKING WEEK 2023 28 May - 1 June 2023 Orlando Florida USA

Protecting Our World, Conquering New Frontiers







on a fun ride back to the beginning of Walt Daney World." Gry Elmer, ORC 1 Countiling: Former Sc. 1 7: Daney

# PROJECT FUTURE

THE INSIDE STORY BEHIND THE CREATION OF DISNEY WORLD

#### CHAD DENVER EMERSON

Foreword by Lee Cockerell

- The Walt Disney World Resort near Orlando, Florida is one of the world's most famous vacation destinations. This iconic resort is now located in what once was thousands of acres of swamp and marshland. Through spylike moves and innovative strategies, Walt Disney and his cadre of creative leaders turned this massive swamp land into today's Disney World. This books shares the amazing behind the scenes story of how Disney's Florida resort, code-named Project Future, rose from the marshes of Central Florida to become one of the world's most popular theme park resorts.
- Project Future

- As told through the personal notes and files from the key figures involved in the project....
- Buying Disney's World






FIG WORKING WEEK 2023 28 May - 1 June 2023 Orlando Florida USA

Protecting Our World, Conquering New Frontiers

Additional Resources

- University of Central Florida, Robert Foster/RCID Collection
- Florida Archives (FloridaMemory.com)
- D23.com
- *Married to the Mouse, Walt Disney World and Orlando,* Richard E. Foglesong



