# Map Revision of Small Scaled Topographic Sheet 303 Abakaliki South-West (SW), Nigeria Godwill Tamunobiekiri PEPPLE (Nigeria), Adamu BALA (China), Yusuf Agboola ARO-LAMBO and Omirin Joel IBUKUN (Nigeria)

Keywords: Map Revision, Topographic map, sheet 303 Abakaliki Southwest, Land use

## SUMMARY

Up-to-date and accurate maps are basic tools for any meaningful planning, systematic development, and effective management of the natural resources of any nation. The importance of the utilization of spatially referenced data such as maps by professionals in the built environment has gained increased public awareness globally in recent times which will require routine revisioning as the need arises. The need for an update and revision of map sheet 303 Abakaliki South West (SW) highlights the need for relevant information from the existing map for ease of planning and future development. In this paper, the existing topographical map of sheet 303 Abakaliki S.W. was revised. This was possible through satellite imageries, the GRID3 Nigeria Infrastructural dataset, as well as evaluation of land use and land cover change between 1966 – 2019, and extraction of heights of the mapped area from the ASTER DEM datasets. To effectively pre-process the acquired satellite datasets and classify land cover features as mapped in the previous edition for the revised edition of map sheet 303 Abakaliki South West, it was necessary to create a current land-use map, adopting the layer concept for each feature in a geographical perspective. Results show a high concentration of human activities in major towns like Amuzu with an expansion rate of 0.99% in land use compared to that of 1966 while Echialike also had an expansion rate of 0.80% as regards the built-up area in the classification result. There was no school as of 1966 but in 2019, a total of 308 Primary schools, 143 Secondary schools, and 7 Tertiary schools were discovered. Based on the study of the map produced, it was discovered that the total number of roads on the revised map was 806 while that on the existing topographical map excluding minor paths was 104 implying that there is an additional 598 roads between 1966 and 2019. Also, the percentage of dual carriage roads, single lanes, and other roads show a considerable increase. Similarly, some areas have increased in elevation as a result of landfill and urbanized construction while there are some areas of decrease in elevation as a result of sand mining and mineral extraction. Furthermore, the result shows a high concentration of human activities in major towns like Amagu, Amuzu, Igbidu, Akahufu, and Echialike as regards the built-up areas in the classification result. From the findings, there were many changes in the topographic information; settlements, road types, and road names in the mapped area for 2019 when compared to what was existing in the 1966 topographic sheet. It is recommended that the use of remotely sensed data should be adopted for mapping purposes, and revision of all categories of maps should be embarked upon as often as possible.

## Map Revision of Small Scaled Topographic Sheet 303 Abakaliki South-West (SW), Nigeria

## Godwill Tamunobiekiri PEPPLE (Nigeria), Adamu BALA (China), Yusuf Agboola ARO-LAMBO, and Omirin Joel IBUKUN (Nigeria)

## **1. INTRODUCTION**

From the earliest civilization, maps have been used to portray information about the earth's surface. Professionals such as Surveyors, Cartographers, Engineers, Navigators, Town planners, Architects, Military personnel, etc used maps to show the spatial distribution of important geographic features. Once produced, in most cases, this graphic image (map) becomes static, therefore, it should be expected that a map may be partly out-of-date by the time of its publication and it may remain in this state for some time (Keates, 1973). There is a constant search for ways of providing the static map with information about changes. Thus, the true aim of map revision is to keep all maps up-to-date with relevant changes as may be witnessed over time. If the accuracy and quality of the map are to be maintained, then the revision information must be compiled (under regulations and specifications) and carefully located. Map revision can be carried out using several techniques and data sources (such as aerial photographs). However, sometimes, this procedure requires the use of sophisticated and expensive equipment.

The advances in the Geographical Information System (GIS) techniques and the decreasing cost of the equipment for data processing of the digital aerial digital elevation model open a wide field of applications where diverse possibilities for the production of topographic information surge through digital procedures. Likewise, air and space-borne technologies such as aerial photography and satellite-based remote sensing have come to the aid of mankind, in the quest to understand and preserve the environment. These advancements have given the map maker new tools for creating and updating maps as well as allowing mapping in detail - the multitude of new environmental phenomena. Therefore, the need for the use of remotely sensed datasets and GIS techniques for updating the map sheet 303 Abakaliki (South West) cannot be overemphasized. Also, it was observed that the last topo map which has Abakaliki metropolis in its coverage was published by Federal survey Nigeria in 1966.

The creation of Ebonyi State in 1996, the adoption of Abakaliki as the State Capital, and the surge in the rate of development since then have been enormous and cannot be ignored. New roads have cropped up and some old roads have been upgraded. These changes must be documented if the maps are to carry accurate information about the earth's surface. Abakaliki city of Ebonyi State, Nigeria, is about 35km east of Enugu and is rapidly undergoing physical development and expansion, with remarkable changes in its land use and urban landscape, especially the road network and settlement. The traditional method of data collection for mapmaking is laborious and it takes longer time to produce which renders the map obsolete in the real sense by the time the map is published. Revised maps are produced to show the latest information that is currently in existence, especially for visitors and researchers. There is a need therefore to revise the existing maps from data that can portray reality as faithfully as possible so that the rapid nature of changes is shown in the new maps.

This paper revised the existing Topographical map of sheet 303 Abakaliki South West. This was <u>achieved through the evaluation of land use and land cover changes between the two dates under</u> MapeRiewsi(h966maDl9a)ed/TopographionSofeth@AcquarackBasactWand&WeatNogerof (ald01@base for spatial GodnallyTismanobiqkierPepplep(dsigsria)n&dastl Baba(ChotionRof Meiglatgbooltherenlappledaade@mfironlo&ster IbdDED(Nigataset using geospatial techniques.

#### 1.1 Study area

The study area lies within Abakaliki, Ezza North, Ezza South, Ikwo, and Onicha Local Government Areas of Ebonyi State which is between Latitude  $6^{\circ}00'$  to  $6^{\circ}15'$  North, and Longitude  $8^{\circ}00'$  to  $8^{\circ}15'$  East of the equator, and covers an approximate area 780 square kilometers.

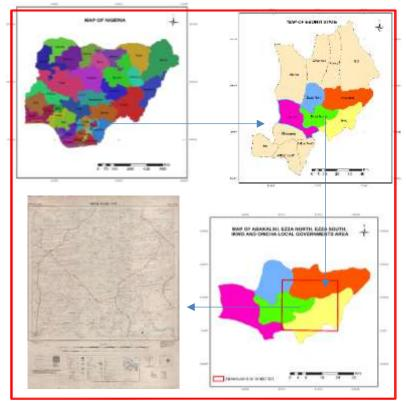


Figure 1: Project area in red (Not drawn to scale)

# 2. MATERIALS AND METHODS

## 2.1 Materials

The data utilized consisted of both primary data and secondary data. Other areas considered include existing data that would aid in the execution of the project, determination of the resolution of the imageries used in the project, and the scale in which the data presentation will be done.

# 2.2 Methods

Planning and preparation are essential before the execution of any research work to get the best result. During this period, a decision on data, equipment type, and all other necessary information required for the proper execution was determined, obtained, and analyzed.

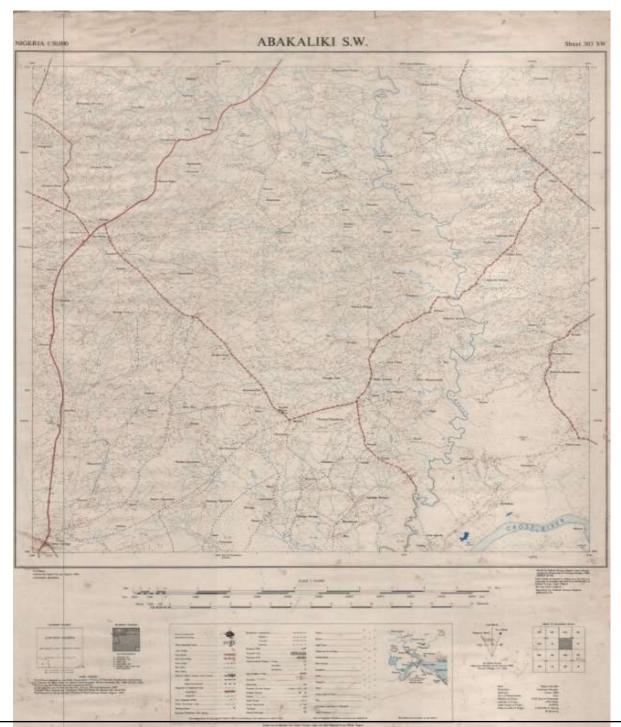
Data searches were for both primary data and secondary data, and the method of acquisition was determined at this stage. Other areas considered include existing data that would aid in the execution of the work, determination of the resolution of the imageries used in the work, and the scale in which the data presentation was done.

Map Revision of Small Scaled Topographic Sheet 303 Abakaliki South-West (SW), Nigeria (11979) At this stage, a random check of the existing major road was done to ascertain the authenticity Godwill Tamufobiektri Pepple (Nigeria), Adamu Bala (China, PR), Yusuf Agboola Aro-Lambo and Omirin Joel Of the Topographic sheet. This was done by scaling out some intersection roads and the use of Handheld GPS to ascertain the locations.

FICTWorkivisiWrest2022 Abakaliki SW topographical map SHEET 303 objectives was achieved using Protecting Our World, Conquering New Frontiers Orlando, Florida, USA, 28 May–1 June 2023

satellite imagery, GRID<sup>3</sup> NIGERIA Infrastructural dataset, and ASTER DEM. The project execution was based on the application of GIS and remote sensing.

GIS techniques were used to extract infrastructural data, vectorize the existing project topographical sheet, digitize the development that was not captured in GRID<sup>3</sup> and apply normal cartographic procedures. The methodology adopted for this project involved three major steps data acquisition, processing, and presentation.



Map Revision of Small Scaled Topographic Sheet 303 Abakaliki South-West (SW), Nigeria (11979) Godwill Tamunobiekiri Pepple (Nigeria), Adamu Bala (China, PR), Yusuf Agboola Aro-Lambo and Omirin Joel Ibukim (Nigeria)

FIG Working Week 2023 Protecting Our World, Conquering New Frontiers Orlando, Florida, USA, 28 May–1 June 2023

# 2.3 Geometric Data Acquisition

The locational data were collected using remotely sensed data. GRID<sup>3</sup> and Satellite imagery were used to obtain the x, and y coordinates of the latest features while the ASTER DEM imagery was used to acquire the x, y, and z coordinates of the contour data. This aspect of data acquisition can be further divided into the following stages: acquisition of the infrastructure dataset from GRID<sup>3</sup>, acquisition of the satellite dataset, acquisition of the ASTER DEM imagery, and extraction of the contour data from ASTER DEM.

# 2.3.1 Acquisition of Infrastructure dataset from GRID<sup>3</sup>

GRID<sup>3</sup> Nigeria was Launched in March 2018, the Geo-Referenced Infrastructure and Demographic Data for Development (GRID<sup>3</sup>) initiative aims to facilitate the production, collection, use, and dissemination of high-resolution population, infrastructure, and other reference data in support of national sectoral development priorities, humanitarian efforts, and the United Nations' Sustainable Development Goals (SDGs). The GRID<sup>3</sup> programme is part of a bigger global initiative that aims to improve access to data for decision-making in all participating countries. The following summarized steps were taken to achieve the results.

# 2.3.2 Acquisition of Satellite dataset

Before acquiring the satellite dataset, the Area of Interest (AOI) was created by digitizing a polygon shapefile named 'AOI' around the topographic sheet. World Imagery provides one meter or better satellite and aerial imagery in many parts of the world and lower resolution satellite imagery worldwide. The map includes 15m Terra-Color imagery at small and mid-scales (~1:591M down to ~1:72k) and 2.5m SPOT Imagery (~1:288k to ~1:72k) for the world. The map features 0.5m resolution imagery in the continental United States and parts of Western Europe from Maxar. Additional Maxar sub-meter imagery is featured in many parts of the world. In other parts of the world, imagery at different resolutions has been contributed by the GIS User Community. In select communities, very high-resolution imagery (down to 0.03m) is available down to ~1: 280 scale.

# 2.3.3 Acquisition of Aster DEM

The Shuttle Radar Topography Mission (SRTM) data products result from a collaborative mission by the National Aeronautics and Space Administration (NASA), the National Imagery and Mapping Agency (NIMA), the German space agency (DLR) and the Italian Space Agency (ASI), to generate a near-global digital elevation model (DEM) of the Earth using radar interferometry. The SRTM-1 (1 arc-second) and SRTM-3 (3 arc-second) digital elevation models are being developed from the SRTM C-band radar observations for selected regions to satisfy the needs of NASA-related projects and to speed the evaluation of acquisition and processing and applications algorithms. To load the SRTM-30 data available from the SRTM FTP Site, what is required is to download the \*.dem.zip and open it directly into Global Mapper.

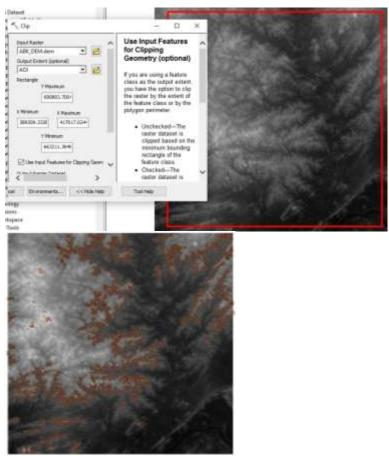
Point ID	Geographical coordinates to be converted			
	Latitude	Longitude	Northing (m)	Easting (m)
Pt1	6° 15'00''	8° 00'00''	690824.721	389453.656
Map Retaion	of Small Sealed Topo	graphie Shee 903 Abal	kaliki S&997778st7(38W), Nig	eria (11 <b>41</b> 57111.412
			na, PR)663140A6660la Aro	
bukun <b>P(A</b> igen	ria) 6° 00'00"	8° 00'00"	663184.837	389402.183

Table 1: Shows the coordinate of the mapped area

FIG Working Week 2023 Protecting Our World, Conquering New Frontiers Orlando, Florida, USA, 28 May–1 June 2023

## 2.4 Adding of DEM dataset for generating relief information

The ArcGIS software was used for extracting relief information such as contour, by clipping out the mapped area from the acquired DEM dataset. Clipping of DEM File to fall within a region of interest (ROI) and Generating Contour from the DEM file in ArcGIS Environment.





## 2.5 Database Creation

A database is an organized integrated collection of data stored to be capable of use by relevant applications with data being accessed by different logical parts. In the execution of this project, this was the phase where a database was created. After the table had been populated via the keyboard, some attributes such as area, and perimeter of percale were automatic.

## 2.6 Data Security

Data security means protecting data, such as a database, from destructive forces, and the unwanted actions of unauthorized users. This is the security measure used for the protection of the database created. Database security is very important since it is vital for data integrity. The strategic measure used included controlling access to the database by use of a password.

# 2.7 Data Integrity

This ensures that data in the database is accurate and that cases of violation of integrity are MateRecreterantomationalionalionalionalionalion of integrity are GodysileTramsupplicking Parels (Nigerithta damas Balta fedinarita ) updates a share bare baced are by without Ibutam Sentistic and the computer provided to cater for any loss of data through system

failure. FIG Working Week 2023 Protecting Our World, Conquering New Frontiers Orlando, Florida, USA, 28 May–1 June 2023

## 2.8 Database Maintenance

Having created the database, proper maintenance practice was made to meet its stated objectives. The ability to include more data and remove irrelevant data was possible by way of maintenance. There is every need for the data to be updated regularly because of the physical changes that may occur on the landscape with time. Both security and integrity were also exercised to ensure the maintenance and to meet its stated objectives.

# **3. RESULTS AND ANALYSIS 3.1 Land use and Expansion**

There has been a vast expansion of some major settlements in the initial map (1966). The result shows a high concentration of human activities in major towns like Amuzu with an expansion rate of 0.99% in land use compared to that of 1966 while Echialike also had an expansion rate of 0.80% as regards the built-up area in the classification result. There was no school as of 1966 but in 2019 a total of 308 Primary schools, 143 Secondary schools, and 7 Tertiary schools were discovered. A summary of the settlement expansion rate of settlement for 1966 and 2019 is shown in Figure 5.




Figure 4: Shows settlement coverage measured in 1966 and 2019

Table 2: Showing	expansion	of settlement as a	at 1966
1 auto 2. Showing	capansion	of settlement as a	a 1700

Major settlement extent of expansion as at 1966			
Settlements	Area (m <sup>2</sup> )	Perimeter (m)	Coverage (%)
Amagu Map Revision of Small Scal	ed Topographic Sheet 303	3 Abakaliki South-West (SW	), Nigeria (11979) <sup>0.14</sup>
GodWill Tamunobiekiri Pep	ole (Nigeria), Adamu Bal	a (China, PR), Yusuf Agbool	a Aro-Lambo and Omirin Joel
Ibulghid Nigeria)	310996.16053	8667.560135	0.04
Akahufu	2782454.808565	24845.931924	0.36
FIG wielking Week 2023	1984069.027513	18349.639274	0.26

Protecting Our World, Conquering New Frontiers Orlando, Florida, USA, 28 May–1 June 2023

Major settlement extent of expansion as at 2019			
Settlements	Area (m <sup>2</sup> )	Perimeter (m)	Coverage (%)
Amagu	4341400.721194	8978.105045	0.57
Amuzu	7583074.471298	13188.408444	0.99
Igbidu	2078044.386122	5933.871442	0.27
Akahufu	5713300.554281	11292.955386	0.75
Echialike	6087833.327937	9940.235933	0.80



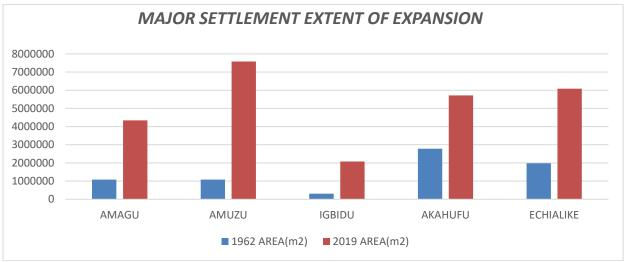


Figure 5: Bar chart showing a comparison of settlements extent as of 1966 and 2019

## 3.2 Analysis of Road

Based on the study of the map produced, different road classes and types were identified. Amongst the total roads obtained in the project area, the main path category of the road is more prominent within the updated map while a total of 702 roads excluding minor paths were updated within the mapped area. By comparison, it was discovered that the total number of roads on the revised map was 806 while that on the existing topographical map excluding minor paths was 104 implying that there is an additional 598 roads between 1966 and 2019. Also, the percentage of dual carriage roads, single lanes, and other roads show a considerable increase. The summary of the road coverage for both road types and designation (class) is presented in Tables 5 and 6 and Figure 6 while the graphical portrayal of the road coverage for 1966 and 2019 and the comparison between the road coverage types and designation for the two years are shown in Figure 6, 7 and 8 respectively. The revised planimetric map of the project area is given in Figure 9.

Table 4: Roads	identified in1966
----------------	-------------------

Roads	Length ( <i>m</i> )	Coverage %	
Main road	33305.4875	16.034	
Secondary roads	75526.3019	36.362	
Minor roads	98877.1235	47.604	

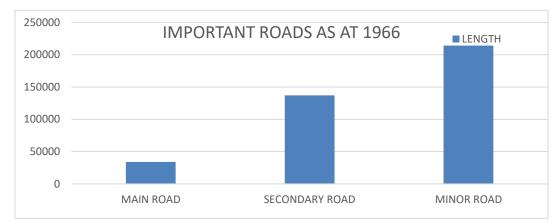


Figure 6-Bar chart showing Total Length Coverage of Road Type in1966 (Source: topographic map sheet 303 ABAKALIKI S. W.)

## Table 5: Identified road in 2019

Important roads	Length (m)	Coverage %
Main roads	33975.83489	8.82
Secondary roads	137068.700179	35.59
Minor roads	214080.694126	55.59
Total	385125.2292	100



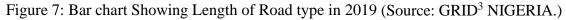


Table 6: Comparison of road	Length in1966 and 2019
-----------------------------	------------------------

Road Type	Length (m) (1966)	Length (m) (2019)
Main road	33305.487518	33975.83489
Secondary Road	75526.301912	137068.700179
Minor Road	98877.123471	214080.694126
TOTAL	207708.9129	385125.2292

Map Revision of Small Scaled Topographic Sheet 303 Abakaliki South-West (SW), Nigeria (11979) Godwill Tamunobiekiri Pepple (Nigeria), Adamu Bala (China, PR), Yusuf Agboola Aro-Lambo and Omirin Joel Ibukun (Nigeria)

FIG Working Week 2023 Protecting Our World, Conquering New Frontiers Orlando, Florida, USA, 28 May–1 June 2023

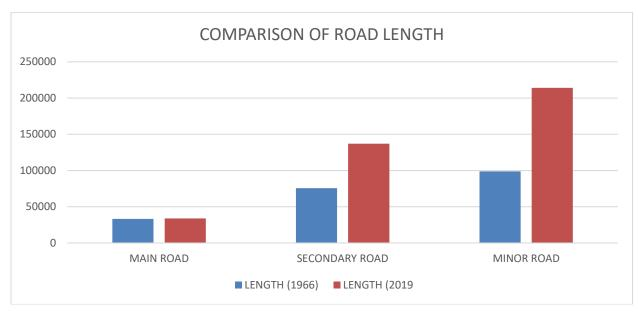
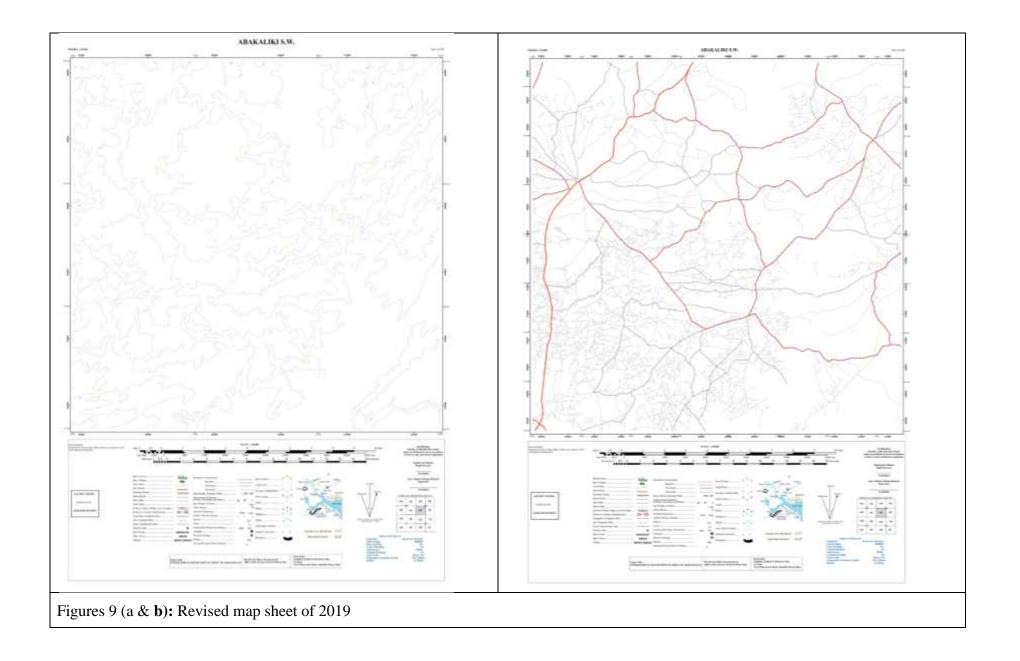


Figure 8: Bar chart showing a Comparison of Road Length in 1966 and 2019



There were changes in the elevation of the mapped area, this was discovered after generating the contour from the downloaded DEM dataset, some areas have increased in elevation as a result of landfill and urbanized construction while there are some areas of decrease in elevation as a result of sand mining and mineral extraction. The elevations of places close to Cross River State have decreased in elevation i.e. the elevation along that area at the time of this revision, the elevation was less than the elevation of the same area in 1966, this could be a result of coastal erosion or subsidence.

## **3.3 Discussions**

Up-to-date and accurate maps are a basic tool for any meaningful planning, systematic development, and effective management of the natural resources of any nation. The topographical base map need of the world, in general, is not being met by the classical photogrammetric mapping method. The use of remote sensing and GIS had been demonstrated in this project as an effective tool for the revision of any1:50000 topographic maps. Up-to-date GOOGLE earth engine dataset 2019 was used to revise the 1966 topographic map of Abakaliki South West of scale 1:50,000. The result shows a high concentration of human activities in major towns like Amagu, Amuzu, Igbidu, Akahufu, and Echialike as regards the built-up areas in the classification result.

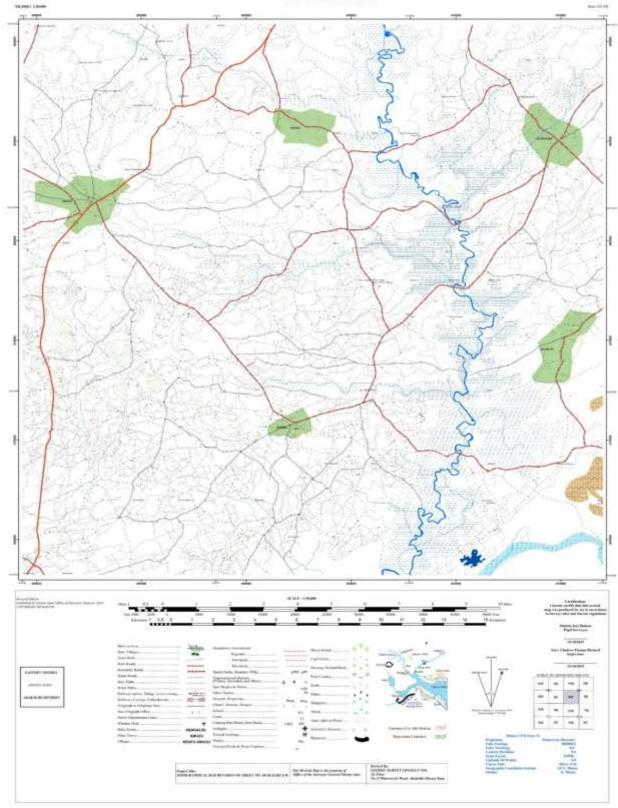
Results from the map revision exercise are applicable firstly, for planning the environment i.e. the appropriate location to site a particular project, ranging from bridge construction, rail construction, road construction, Dam construction, etc. Secondly, for monitoring the trends and changes within a particular locality. Thirdly, for mineral and energy exploration and/or exploitation, and lastly, for national defense, navigation, and positioning.

## **3.4 Problems Encountered**

Firstly, one of the challenges encountered in the execution of this project was getting the actual names of the towns, as most towns are being called multiple names. To take care of this situation only names from recognized publishers were adopted. Secondly, security was a challenge as we had to enter into the nooks and cranes of the entire project area to acquire spatial and attribute data, making us exposed to hoodlums, cultists, etc. living within this area, especially at the waterfront. However, this was surmounted by going with security personnel to the project site, though this caused a delay on a few occasions while waiting for the security personnel in accompanying us to the project area.

In the context of environmental planning or assisted navigation, the availability of recent maps is crucial. The process of updating maps has been time-consuming, error-prone, and expensive, requiring traditionally long hours of manual change detection and correction. Cost reduction has been recently achieved from the delocalization of manual work towards developing countries. But gain in time, cost, and error is currently expected from automated techniques-based map updating. The map was produced quickly and cost-effectively underscores the advantages of digital mapping over the traditional methods currently being employed in the state

ABAKALIKI S.W.



<u>Figure 7: Revised Topographical Map of the Project</u> Map Revision of Small Scaled Topographic Sheet 303 Abakaliki South-West (SW), Nigeria (11979) Godwill Tamunobiekiri Pepple (Nigeria), Adamu Bala (China, PR), Yusuf Agboola Aro-Lambo and Omirin Joel Ibukun (Nigeria)

FIG Working Week 2023 Protecting Our World, Conquering New Frontiers

#### 4. CONCLUSION

From the findings, there were many changes in the topographic information; settlements, road types, and road names in the mapped area for 2019 when compared to what was existing in the 1966 topographic sheet. It was worthwhile to state from this project, that map updating using remotely sensed data like the ones used in executing this project i.e. satellite dataset and ASTER-DEM and GIS technique is very important and less tasking compared to the traditional manual map making. It is also cost-effective and time-saving because of the size of the project area. From this project, therefore, it can be concluded that: firstly, further analysis showed that a lot of changes had happened from 1966 to 2019. Secondly, Remote sensing and GIS techniques provide a reliable base for updating maps especially when high-quality or high-resolution satellite imageries are used. Thirdly, updating maps is easier and less costly than using remotely sensed data in a GIS environment because it only entails updating the digital mapping system database. Lastly, an integrated approach should be employed in any map production because it provides versatility in acquiring data from various sources and thus provides support and alternatives for data quality, processing, and presentation.

It is recommended that the use of remotely sensed data should be adopted for mapping purposes. Additionally, the revision of all categories of maps should be embarked upon as often as possible. Furthermore, the use of the 1966 1:50000 topographic map series should be discouraged by map users rather revision of 1: 50,000 topographic map coverage of the country should be carried out without further delay.

#### REFERENCES

- Alkan, M. and Marangoz, M. A. (2009): Creating Cadastral Maps in Rural and Urban Areas Using High-Resolution Satellite Imagery, Proceedings of Applied Geoinformatics for Society and Environment, Stuttgart University of Applied Sciences, Stuttgart.
- Aniello, P. (2003): Using ASTER DEM to produce IKONOS ortho-photos, Available online <u>http://www.spaceimaging.com/whitepapers\_pdfs/2003/pa\_eom\_paper\_for\_pdf.pdf</u>.
- Asuquo, I. M. (2010): Land Use Detection in Uyo and Environs in Akwa Ibom State using Remote Sensing and GIS (1986 2008), Unpublished M.Sc. Thesis, University of Lagos, Lagos.
- Atilola O., (1986): Photogrammetry and Remote Sensing Practice in Nigeria, International Society for Photogrammetry and Remote Sensing Commission VI, Proceeding of the Symposium on Photogrammetry and Remote Sensing in Economic Development, Topo Badagry, Lagos State, pp. 14 - 21.
- Atilola, O. (1986): Revision and Production of 1:50000 Maps Using SPOT Satellite Imagery, Paper Presented at the 25<sup>th</sup> Annual Conference of the Nigeria Institution of Surveyors, Kano, Kano State.
- Baltsavias, E. P. and Stallmann, D. (1992): From Satellite Images to GIS with Digital Photogrammetry Using SPOT Data, InProc.OfEGIS92,23.-26. March, Munich, Germany, Vol. 2, pp. 945 - 946.
- Bashir, I. B., (2001): The use of remotely sensed data in assessing land degradation. An M.Sc. <u>Thesis of the Federal University of Technology, Minna.</u> Map Revision of Small Scaled Topographic Sheet 303 Abakaliki South-West (SW), Nigeria (11979)

- Brandenberger, A. J. and Ghosh, S. K., (1985): The World's Topographical and Cadastral Mapping Operation, Photogrammetric Engineering and Remote Sensing, VolLI: 437-444.
- Ezra, P. H. and Kantiok, L., (2007): The relevance of maps in the control of urban slums. Proceedings of the 29<sup>th</sup> Annual Conference of NCA, Kaduna.
- Fraser, C., Baltsavias, E. P. and Gruen, A., (2002): Processing of IKONOS imagery for submetre3D positioning and building extraction, P&RS, 56(3), pp. 177 - 194.
- Gruen, A., Remondino, F. and Zhang, L. (2004): 3D modeling and visualization of large cultural heritage sites at very high resolution: the Bamiyan valley and its standing Buddhas, IAPRS&SIS, Vol. 35, Part B5.
- Gugan, D. G. and Dowman, I. J. (1988): Accuracy and Completeness of Topographic Mapping from SPOT Imagery, Photogrammetric Record, 12 (72), pp.787-796.
- Itiola, O. R., (2004): Development of Drainage Information System for Uyo Metropolis, Unpublished PGD Project Report, Federal School of Surveying, Oyo, 2004.
- Jensen, V. (2007): Introductory Digital Image Processing, 3<sup>rd</sup> edition, Pearson Educational International.
- Keates, J. S. (1973): Cartographic Design and Production, Longman Inc., New York.
- Kim, T. and Im, Y. J. (2002): Automated DEM extraction of urban areas from multi-resolution satellite images, IAPRS&SIS, Vol. XXXIV, Part B2, pp. 223 227.
- Kufoniyi, O. (1998): Database Design and Creation in C.U. Ezeigbo, Principles and Application of Geographic Information System. Pp. 46.
- Lillesand, T.M. and R.W. Kieffer., (2000): Remote Sensing and Image Interpretation. 3<sup>rd</sup> Edition, John Wiley and Sons, New York.
- Marín, G., (2002): GEOSAT-AR: Technology transfer program of ASTER data, image processing, and applications. IAPRS & SIS, Vol. XXIV Part B6. Available at http://www.isprs.org/commission6/proceedings/
- Ndukwe, K.N., (2001): Digital technology in surveying and mapping. Rhyce KerexPublishers, Enugu, Nigeria.
- Ogunleye, A.Y. and A.A. Obiniyi., (2007): Mapping and cartography, Proceedings of the 29<sup>th</sup> Annual Conference of NCA, 2007, Kaduna
- Olaore, L.Y. (2004). Integrated use of spot X5 and GPS data for updating topographic maps in a GIS environment. M.Sc. dissertation, Federal University of Technology, Minna.
- Toutin, T., Chénier, R. and Carbonneau, Y., (2003): 3D geometric modeling of IKONOS Geo images. Proceedings of ISPRS Workshop "High-Resolution Mapping from Space 2003".
- Welch, R., (1990): 3-D terrain modeling for GIS application. GIS World 3 (5), pp. 26-30.

Map Revision of Small Scaled Topographic Sheet 303 Abakaliki South-West (SW), Nigeria (11979) Godwill Tamunobiekiri Pepple (Nigeria), Adamu Bala (China, PR), Yusuf Agboola Aro-Lambo and Omirin Joel Ibukun (Nigeria)

#### **BIOGRAPHICAL NOTES**

#### Surv. Godwill Tamunobiekiri Pepple

A lecturer at Rivers State University, Port Harcourt, Nigeria and also a Surveyor Registered by the Surveyors Council of Nigeria (SURCON) in 2013 with registration number 2517. He is currently a doctoral candidate at the department of Surveying and Geomatics, Rivers State University, Nigeria. A University of London alumina with master degree in Environmental Mapping from the department Civil, Environmental and Geomatics Engineering (CEGE), University College London (UCL). Also holds a bachelor degree in Surveying and Geo-informatics from University of Lagos, Nigeria.

#### Surv. Adamu Bala

Adamu Bala is a Lecturer in the Department of Geomatics at Ahmadu Bello University (A.B.U.), Zaria, Nigeria, and also a Ph.D. student at the China University of Geosciences, Wuhan. He specialises in Geo-Information Science and Remote Sensing. Surveyor Bala is a Registered Surveyor and Examiner with the Surveyors Council of Nigeria and a member of some professional bodies including the Nigerian Institution of Surveyors (NIS), FIG Young Surveyors Network (YSN), Nigeria, National Association of Surveying & Geoinformatics Lecturers (NASGL), amongst others.

#### Surv. Yusuf Aro-Lambo

Surv. Yusuf Aro-Lambo, is a Chief Surveyor at the Office of the Surveyor General of the Federation (OSGOF), Nigeria) and also the Publicity Secretary of the Nigerian Institution of Surveyors. He graduated with honours in the Department of Surveying and Geoinformatics, University of Lagos in 2006. Mr. Aro-Lambo has attended several trainings both locally and internationally. Aro-Lambo was the first National Coordinator of the YSN in Nigeria and also a founding member of the YSN in Africa.

#### Surv. Omirin Joel IBUKUN

Surv. Omirin Joel IBUKUN is a GIS Specialist with Ebonyi State Nigeria Erosion Watershed & Management Project (World-Bank Assisted) from 2016 till the end of the project (2021). A Registered Surveyor with the Surveyors Council of Nigeria (SURCON) in February 2023 with registration number 5030 and a member of Geoinformatics Society of Nigeria (GEOSON) since 2017. He is currently the Director of Jayel Geospatial Limited.

## **CONTACTS**

## Surv. Godwill Tamunobiekiri Pepple,

Rivers State University, Port Harcourt, NIGERIA. Telephone: +2348035300159, +2348044599169 Email: biekiri@gmail.com or godwill.pepple1@ust.edu.ng Website: http://www.rsu.edu.ng

#### Surv. Adamu Bala, mnis

School of Geography and Information Engineering, China University of Geosciences, 388 Lumo road, Hongshan District, Wuhan city, Hubei Province, CHINA, P.R. Tel. +2348065651016

Email: adamubala09@gmail.com; abala@abu.edu.ng

#### Surv. Yusuf Aro-Lambo

Office of the Surveyor-General of the Federation, Abuja, NIGERIA. Tel. +234-809-850-1078 Email: ysfyusooph@gmail.com

#### Surv. Omirin Joel Ibukun

Jayel Geospatial, 62 Afikpo Road, Abakaliki, Ebonyi State, NIGERIA. Tel.: +234 7017017066 Email: ibujoe2013@gmail.com

Map Revision of Small Scaled Topographic Sheet 303 Abakaliki South-West (SW), Nigeria (11979) Godwill Tamunobiekiri Pepple (Nigeria), Adamu Bala (China, PR), Yusuf Agboola Aro-Lambo and Omirin Joel Ibukun (Nigeria)

FIG Working Week 2023 Protecting Our World, Conquering New Frontiers