

11–15 SEPTEMBER 2022 Warsaw, Poland



Cadastral surveys of construction areas

Nikola Vučić PhD, State Geodetic Administration, Croatia

Damir Šantek PhD, State Geodetic Administration, Croatia

Jelena Unger, State Geodetic Administration, Croatia













11-15 SEPTEMBER 2022 Warsaw, Poland

Volunteering for the future – Geospatial excellence for a better living

INTRODUCTION

- Significant part (about 70%) of cadastral and land registry records dates from the time of the Austrian Empire, and then from the time of the Austro-Hungarian monarchy. These records are between 100 and 200 years old and generally do not meet the purposes of today's land administration
- Throughout history, re-surveys have been carried out in Croatia over several periods, updating cadastral data and creating new cadastral evidence for individual areas. The latest re-measurements have been carried out in Croatia since 2000, when the law prescribed the replacement of the existing land cadastre with a real estate cadastre.
- Following a cadastral survey, land registry and cadastral data are harmonized 100% on the level of the entire cadastral municipality or a part of it depending on the scope of the task.













Volunteering for the future – Geospatial excellence for a better living

CROATIAN LAND ADMINISTRATION

- 112 cadastral offices
- 109 land registry offices (in municipal courts)
- Real property in Croatian real property law is based on the *superficies solo cedit* principle, where a land surface parcel includes everything relatively permanently associated with the parcel on or below the land surface (primarily buildings, houses, etc.).
- Law on State survey and real property cadastre (2018) regulates improved surveying methodology in the Republic of Croatia.







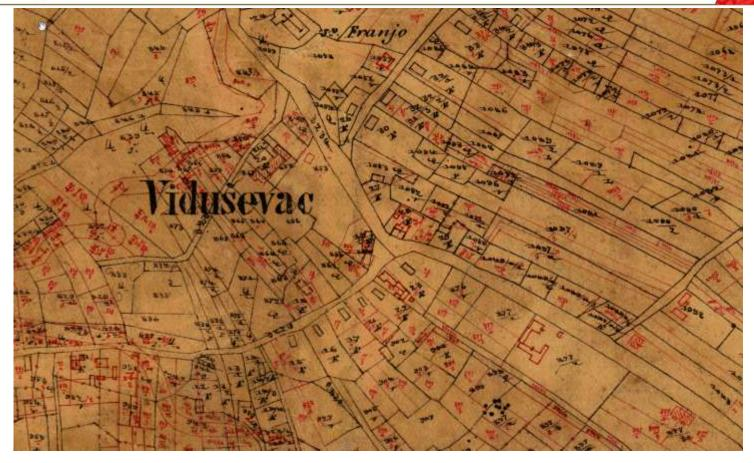






11–15 SEPTEMBER 2022 Warsaw, Poland

Volunteering for the future – Geospatial excellence for a better living



Old cadastral map - cadastral municipality Viduševac (used until 2010)









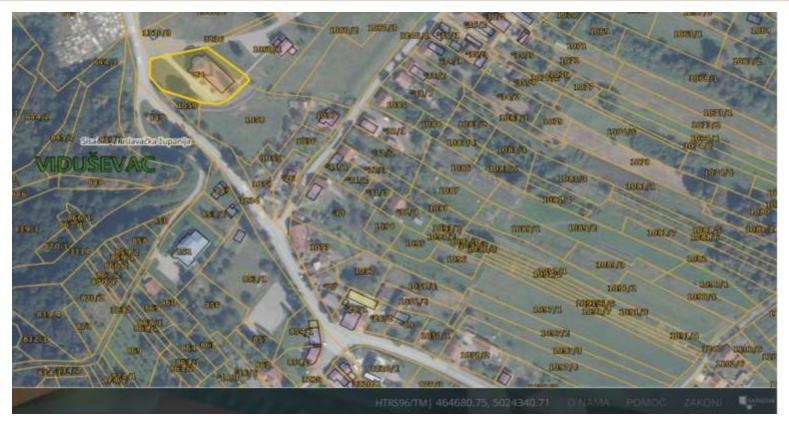






11–15 SEPTEMBER 2022 Warsaw, Poland

Volunteering for the future – Geospatial excellence for a better living



Digitized and homogenized old cadastral map for cadastral municipality Viduševac (still in use) on service















11-15 SEPTEMBER 2022 Warsaw, Poland

Volunteering for the future – Geospatial excellence for a better living



The cadastral map produced in new cadastral survey - cadastral municipality Viduševac (Croatia)













11-15 SEPTEMBER 2022 Warsaw, Poland

Volunteering for the future – Geospatial excellence for a better living

Real property cadastre development

- The cadastral documentation for the Real Property Cadastre is made on the basis of the data gathered and processed through cadastral surveys or technical reambulation, the data gathered during the public display of the cadastral survey or technical reambulation report and the data transferred from the established or renewed Land Register.
- The public display is carried out by a State Geodetic Administration commission appointed by the Director General at the same time and in connection with the establishment or the renewal of Land Registers. During the public display process, persons shown as the real property title holders in the cadastral survey and technical reambulation report will confirm in writing that they were shown the cadastral survey and/or technical reambulation data and that they agree with the state of the gathered data.













Volunteering for the future – Geospatial excellence for a better living

Real property cadastre development

- After the State Geodetic Administration commission has conducted a public display of all
 cadastral parcels, and the land registry office commission of the municipal court has
 compiled all land registry units for a cadastral municipality, a land register is opened through
 a decision passed by the Minister of Justice, and with the opening of the land register, a
 correction procedure is opened according to the Land Registration Act.
- On the day the land register is opened, the new cadastral data (new cadastral documentation) is put in official use, on the basis of the decision passed by the State Geodetic Administration Director-General, and the old data is no longer in use.
- Old data are available at the State Geodetic Administration Digital Archive.













11–15 SEPTEMBER 2022 Warsaw, Poland

COUNTY	Whole cadastral municipalty	cadastral municipalty zone	Public display	confirmed survey report	Survey report in process of review	Survey	of cadastral municipialtie s	
Bjelovarsko- bilogorska	5	2	2	0	0	0	7	
Brodsko- posavska	13	0	2	0	0	0	15	
Dubrovačko- neretvanska	14	0	11	10	0	0	35	
Grad Zagreb	2	2	3	0	0	1	6]
Istarska	7	0	4	11	0	0	22	
Karlovačka	9	0	3	0	0	0	12	
Koprivničko- križevačka	12	0	4	2	0	0	18	
Krapinsko- zagorska	2	0	2	0	0	0	4	
Ličko-senjska	3	2	2	3	0	0	8	
Međimurska	9	0	1	0	0	0	10	l
Osječko- baranjska	33	0	4	5	0	0	42	
Požeško- slavonska	18	0	2	2	0	0	22	
Primorsko- goranska	20	5	9	17	1	0	47	
Sisačko- moslovačka	15	0	2	0	0	1	18	
Splitsko- dalmatinska	5	1	10	11	0	0	26	
Šibensko- kninska	0	0	3	0	0	0	3	
Varaždinska	11	0	2	0	0	0	13	
Virovitičko- podravska	8	0	2	2	0	0	12	
Vukovarsko- srijemska	6	0	0	2	0	0	8	
Zadarska	32	0	19	16	0	0	67	
Zagrebačka	25	1	5	1	0	1	32	
TOTAL	249	13	92	82	1	2	427	
	262		92	04	1	3	441	

Volunteering for the future – Geospatial excellence for a better living









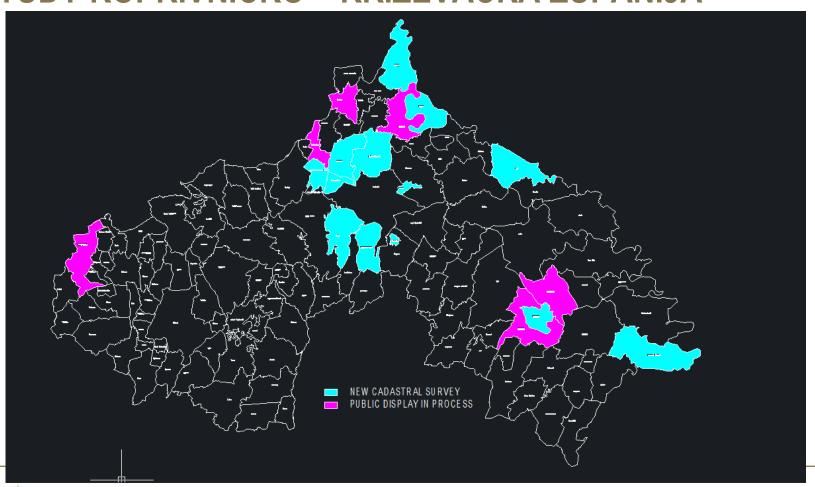




11–15 SEPTEMBER 2022 Warsaw, Poland

Volunteering for the future – Geospatial excellence for a better living

CASE STUDY KOPRIVNIČKO – KRIŽEVAČKA ŽUPANIJA



New cadastral surveys in Koprivničko-križevačka county















Volunteering for the future – Geospatial excellence for a better living

CASE STUDY KOPRIVNIČKO – KRIŽEVAČKA ŽUPANIJA

- cadastral surveys have proven to be long, arduous and expensive processes, but for most areas inevitable and therefore cost-effective
- the performed measurements cover only 15% of the area of the county, but the importance and effect of the work done means much more than the stated percentage
- good regulations, motivation and political will of all participants (population, local and state authorities) and readiness and synergy of all experts in the implementation of the project (cadastre, court, authorized persons) are needed.













11-15 SEPTEMBER 2022 Warsaw, Poland

Volunteering for the future – Geospatial excellence for a better living

MULTI-ANNUAL PROGRAM OF CADASTRAL SURVEYS OF CONSTRUCTION AREAS FOR THE PERIOD 2021-2030

- Multi-Annual Program of Cadastral Surveys of Construction Areas for the Period 2021-2030 determines the areas in which areas cadastral surveys will be carried out, real property cadastre activities and tasks and renewal or establishment of land registers, manner and deadlines, holders and participants in the implementation, methods of their financing and other issues important for the implementation of the program.
- The main goal of the program is the establishment of the real property cadastre cadastre and renovation or establishment of land registers based on cadastral surveys for real property in construction areas in the Republic of Croatia.













11-15 SEPTEMBER 2022 Warsaw, Poland

Volunteering for the future – Geospatial excellence for a better living

MULTI-ANNUAL PROGRAM OF CADASTRAL SURVEYS OF CONSTRUCTION AREAS FOR THE PERIOD 2021-2030

- Sub-program A) Renewal of cadastre and land registers for construction areas in the Republic of Croatia
- Sub-program B) Completion of the started procedures of cadastre and land registry renewal
- Sub-program C) Harmonization of areas and boundaries of cadastral municipalities
- Sub-program D) Ensuring the functioning of integrated information systems in the function of the spatial management policy of the Republic of Croatia.











Volunteering for the future – Geospatial excellence for a better living

11-15 SEPTEMBER 2022 Warsaw, Poland

CONCLUSION

- The implementation of activities from the Program will provide up-todate data on real property in construction areas in the Republic of Croatia and areas around construction areas that are important for the development of cities and municipalities, counties and the whole country.
- Distribution of real estate data through online services will enable citizens, public and private sector access to real-time data, but also contribute to the development of entrepreneurship and public administration that will use real estate data available digitally.











Volunteering for the future – Geospatial excellence for a better living

CONCLUSION

 This activities will provide fit for purpose Land Administration and social, economic and economic activities related to it.

 Regarding the state of cadastre and land registry records, it is essential to create new ones because in certain areas these records are in a state that certainly needs to be improved, and a new survey has proven to be the best solution.













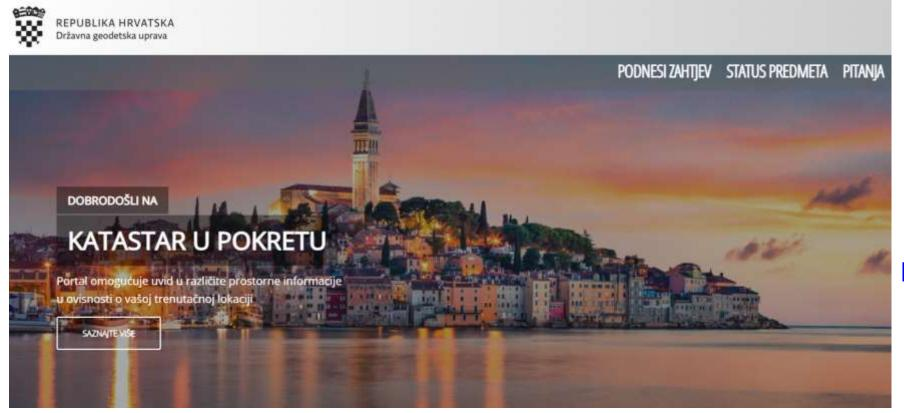
11–15 SEPTEMBER 2022 Warsaw, Poland

Volunteering for the future – Geospatial excellence for a better living

MANY THANKS FOR YOUR ATTENTION!

nikola.vucic@dgu.hr

tel. +385 1 6165 439



https://dgu.gov.hr

https://www.katastar.hr

https://www.geohrvatska.hr









