

11-15 SEPTEMBER 2022 Warsaw, Poland Volunteering for the future – Geospatial excellence for a better living

**Improving Land Governance Through Innovative and Rapid**Settlement Profiling Platform

Solomon Njogu and Danilo Antonio
UN-Habitat / Global Land Tool Network



















11-15 SEPTEMBER 2022 Warsaw, Poland

Volunteering for the future – Geospatial excellence for a better living

#### Introduction

Rapid urbanization is increasing against the limited resources (e.g. urban sprawl 175% by 2030, slums)

About 2.5 billion more people will be living in cities by 2050 - 6.7 billion (68.4%) by 2050 in total.

Complex challenges of inequality and governance

**Covid-19 pandemic? Conflict? What next?** 

What are the lessons learnt?



















# XXVII FIG CONGRESS 11–15 SEPTEMBER 2022 Warsaw, Poland

Volunteering for the future – Geospatial excellence for a better living

#### **Global Commitment on Sustainable Urbanization**

Leaving no one behind will require an intensified focus on urban slums

home to 1 billion people.

The Sustainable Development Goals (SDG) 11

- Target 11.1: By 2030, ensure access for all to adequate, safe and affordable housing and basic services and upgrade slums
- NUA Adopt and implement disaster risk reduction and management, reduce vulnerability, build resilience and responsiveness.
- Strategic Plan 2020-2023 Outcome 4: Effective urban crisis prevention and response



















11–15 SEPTEMBER 2022 Warsaw, Poland

Volunteering for the future – Geospatial excellence for a better living

#### **Learning by Doing – Covid-19 Experience**

Strong commitment through the 2020 Covid-19 Response Plan

- Strengthen the urban data evidence to shape local responses
- To support data collection, mapping and analysis using smart technologies
- Leveraging partnership its extensive network of partners on the ground















11-15 SEPTEMBER 2022 Warsaw, Poland

Volunteering for the future – Geospatial excellence for a better living

#### **GLTN Objectives**

- Build on Social Tenure Domain Model / FFP LA experiences Holistic and comprehensive interventions on land and housing tenure, slum upgrading and city-wide profiling and development – GLTN is working in over 10 countries in Africa and Asia pacific.
- Scale the PSUP and GLTN interventions in settlement upgrading
   – PSUP
   has over 23 countries in Africa but in different scales. Around 15 at
   neighborhood level.
- Focus on one tool and one data solution and scale down on duplication coordination and integration



ADDRESSING THE INFORMATION
REQUIREMENTS OF THE URBAN POOR

















11-15 SEPTEMBER 2022 Warsaw, Poland

Volunteering for the future – Geospatial excellence for a better living

### **Design of City-wide Profiling Cloud-based Platform**



Settlement profiles

Community generated

#### Share in the cloud

Aggregate at city level

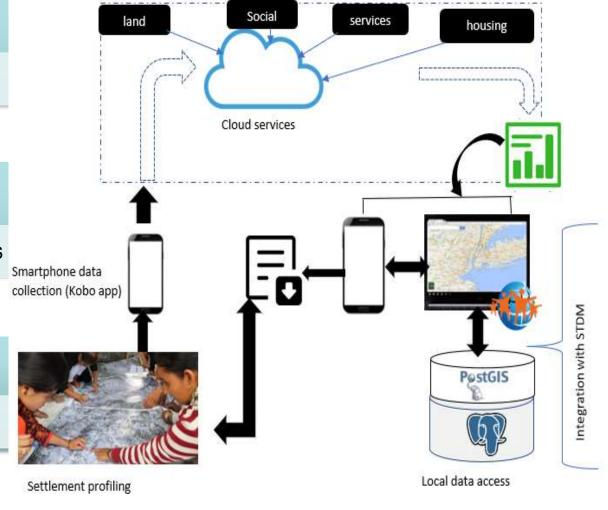
Complement other reports

#### Collaborate and share

Connect with planners, policy makers

Monitoring impacts











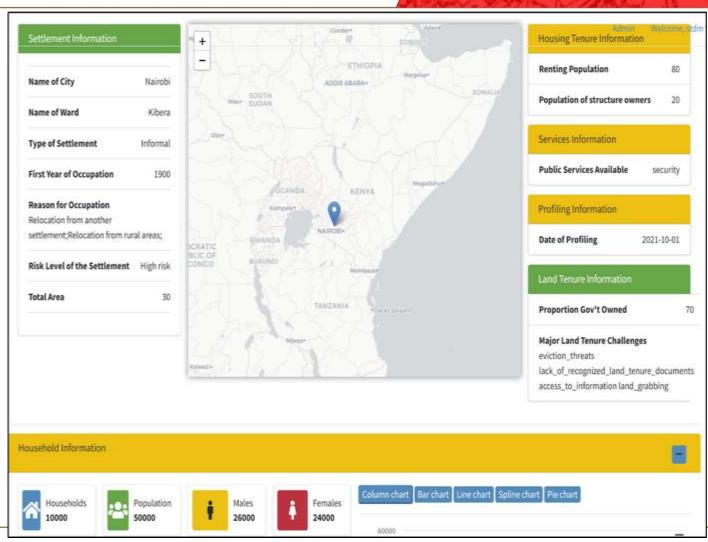


11–15 SEPTEMBER 2022 Warsaw, Poland

Volunteering for the future – Geospatial excellence for a better living

#### **One Tool One Data Approach**

- Settlement profiling dashboard
- Community Driven data collection
- Real-time data access and visualization
- Contributions by partners in quality control of the data
- Pilot test in 4 countries Kenya, Uganda, Nepal, Zambia















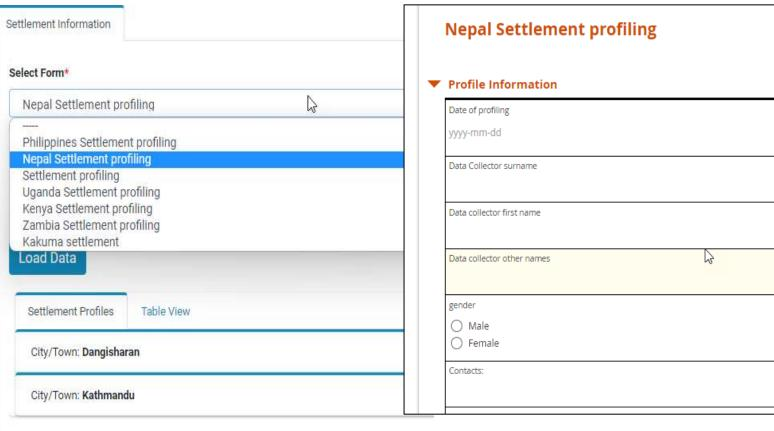




11-15 SEPTEMBER 2022 Warsaw, Poland

Volunteering for the future – Geospatial excellence for a better living

#### Integrated Dashboard – based on the Social Tenure Domain Model Framework





















11-15 SEPTEMBER 2022 Warsaw, Poland

Volunteering for the future – Geospatial excellence for a better living

Reporting and Statistical Analysis towards City Profiling Approach



















11-15 SEPTEMBER 2022 Warsaw, Poland

Volunteering for the future – Geospatial excellence for a better living

#### **Gaps and Challenges**

- Data security in the cloud
- Building trust with policymakers
- Acceptance by policymakers
- Continous updating
- Multiple language and local dialects

















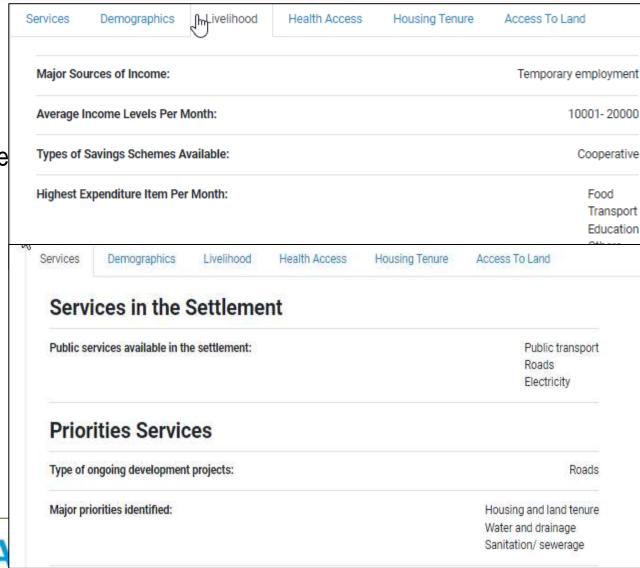


11–15 SEPTEMBER 2022 Warsaw, Poland

Volunteering for the future – Geospatial excellence for a better living

#### **Way Forward and Next Steps**

- Reach out to policymakers and planners at the city level
- Engage with more partners in testing and scaling up at the country/ city level
- Enhance reporting on SDGs and spatial analysis
- Promote continuous data generation by partners and communities
- Linkage to planning and policy discussions



















11–15 SEPTEMBER 2022 Warsaw, Poland

Volunteering for the future – Geospatial excellence for a better living

#### **NEED TO KNOW MORE?**

GLTN Secretariat
UN-Habitat, P.O Box 30030, Nairobi 00100, Kenya

gltn@unhabitat.org

www.gltn.net









