Restoration of property boundaries in Sweden's largest forest fire area (paper number 8148)

> Gunnar ERSBO and Kristin LAND, Lantmäteriet, the Swedish mapping, cadastral and land registration authority.

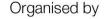


FIG Working Week 2016

CHRISTCHURCH, NEW ZEALAND 2-6 MAY 2016

Recovery

from disaster





Platinum Partners









from disaster

Presentation outline

- Facts about the fire
- Photos showing what the landowners and our landsurveyors are facing in the forerst fire area almost 2 years after the fire
- A summary of the on going work
- Remaining challanges



Platinum Partners:

Trimble

Lan

esri





from disaster

Facts about the fire

- Sweden's largest forest fire in recent time(31July-11August 2014)
- More than 13,000 hectares was burnt
- More than 130 property owners lost most of their forest
- More than 1,000 people and more than 2,000 cattle were evacuated
- More than 600,000 cubic meters of burned timber was removed during the first winter
- Estimated cost for the damages is more than USD 115 million



Platinum Partners:

Trimble.

Diamond Partner



esri



Recovery





Platinum Partners:





CHRISTCHURCH, NEW ZEALAND 2-6 MAY 2016

Recovery

from disaster



Platinum Partners:













Platinum Partners:





Diamond Partner

from disaster





Recovery

from disaster





Platinum Partners:

Diamond Partner





Land Information New Zealand Toitü te whenua



Recovery





Platinum Partners:



esri

Land Information New Zealand





Recovery





Platinum Partners:

Diamond Partner





CHRISTCHURCH, NEW ZEALAND 2-6 MAY 2016

Recovery

from disaster





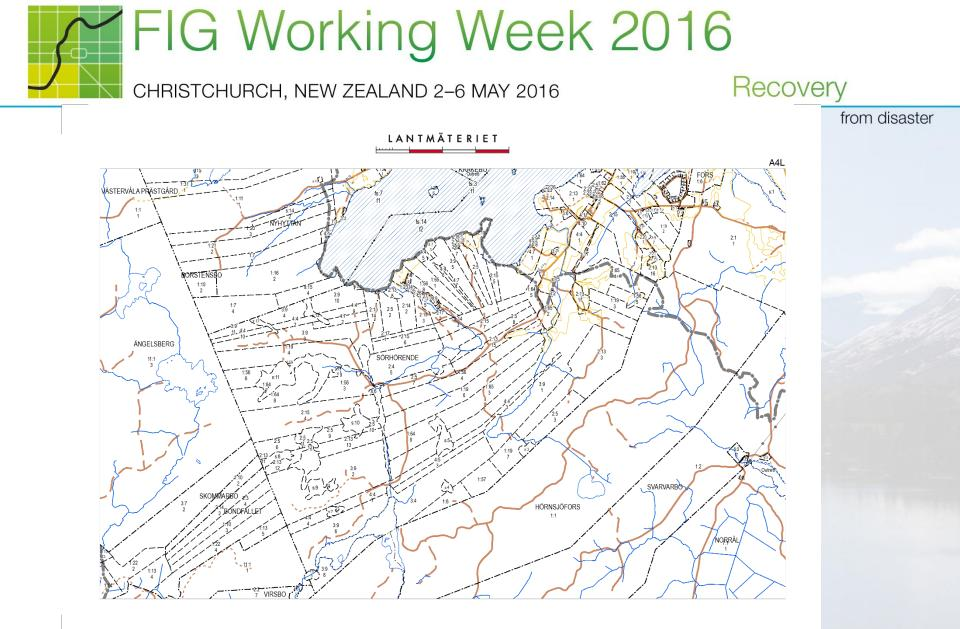
Platinum Partners:



Land Information New Zealand







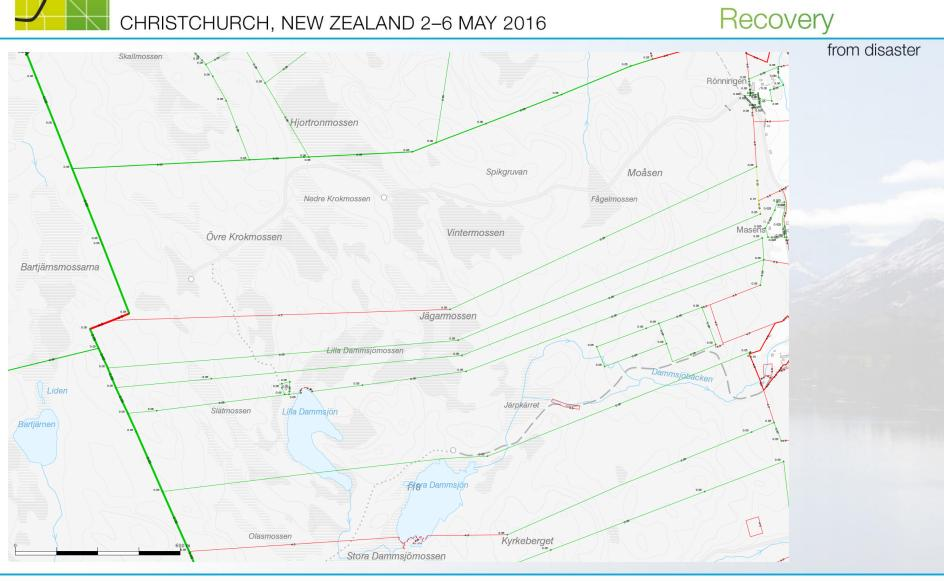


Platinum Partners:

Diamond Partner Land Information New Zealand









Platinum Partners:

Diamond Partner

New Zealand







On going work

- The landowner's have been offered full cost recovery for cadastral procedure related to
 the forest fire
- We are trying to retrive and survey more border marks
- Meetings for the voluntary land consolidation are being held
- More then 50% of the borders of the new nature reserve are marked and surveyd
- Descions has been taken in the first 2-3 survey cadastral plans
- The first meetings for new participatory shares in joint facility roads will be held in June



Platinum Partners:

Diamond Partner

and Information

from disaster





esr



from disaster

Remaining challanges

- Have we managed to reach all people concerned?
- How to secure that we accomplish results corresponding to the property owner's wishes?
- How do we keep a good pace of the process without making the property owners feel stressed and forced to make quick decisions about their wishes?
- Will we have finished all cadastral work until December 2017, preliminary deadline?



Platinum Partners:

Diamond Partner





esr



Recovery

from disaster



Platinum Partners:

🍘 esri 🛛 👔







Recovery

from disaster





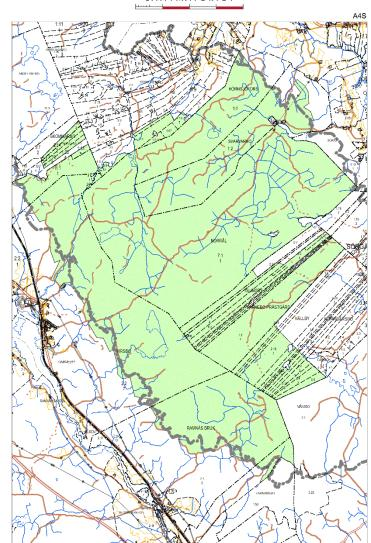
Platinum Partners:







FIG Working Week 2016 Recovery CHRISTCHURCH, NEW ZEALAND 2-6 MAY 2016 from disaster LANTMÄTERIET





Diamond Partner



Platinum Partners:








CHRISTCHURCH, NEW ZEALAND 2-6 MAY 2016

Recovery

from disaster













Diamond Partner





Land Information New Zealand

from disaster