

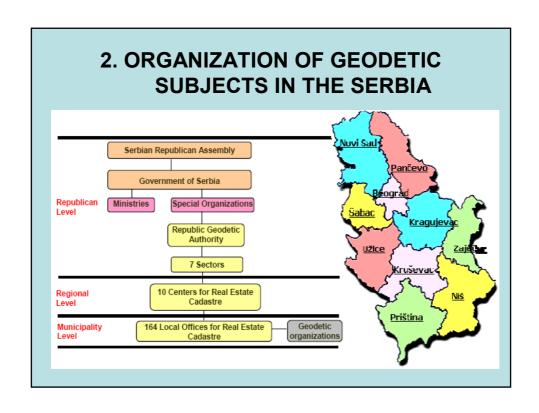


Development of Market of Geodetic Services and Geodetic Companies in the Republic of Serbia

Zagorka GOSPAVIC, Branko BOZIC and Olivera VASOVIC
The Faculty of Civil Engineering, Serbia

1. BACKGROUND

- 20th century Balkan was marked by turbulent periods
- survey and real estate cadastre jurisdiction of the Republic Geodetic Authority (RGA)
- May 2002, The new legislative framework for development of private geodetic practice



2.1.Organization of the RGA

- · Sector for Basic Geodetic Works
- Sector for Technical and Administrative Supervision
- Sector for Real Estate Cadastre REC
- Sector for Real Estate Survey
- Sector for Information and Communication Technology
- Sector for Legal Issues
- Finance Sector
- · Regional level 10 Centers for REC
- Municipality level 164 Local Offices for REC

2600 employees in total

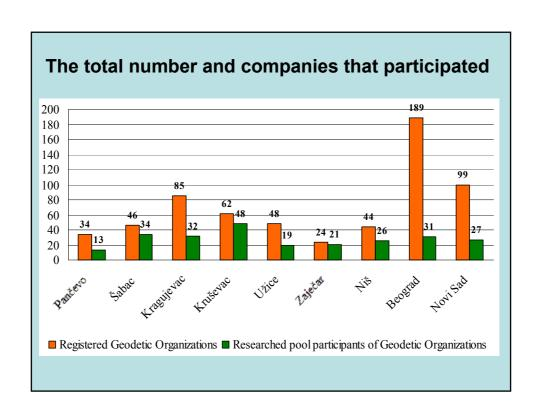
2.2. Geodetic Companies

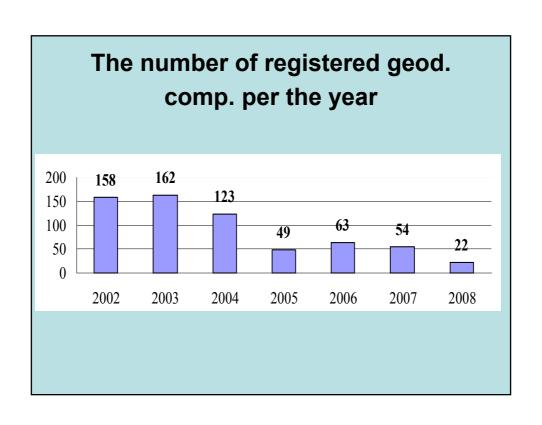
Register of geodetic organizations - the RGA

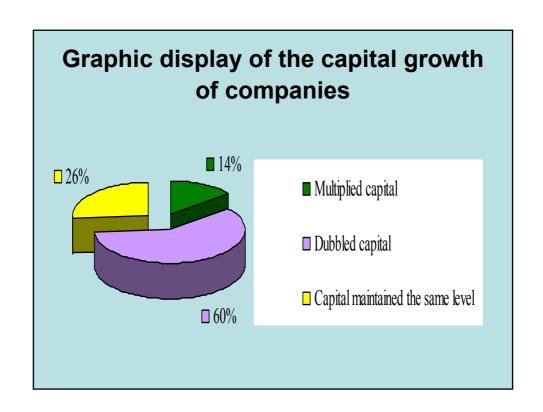
- Competent proceeding of the main project;
- Creation of technical documentation;
- Maintenance of survey, real estate cadastre, land cadastre and line cadastre;
- Geodetic works for special purposes.

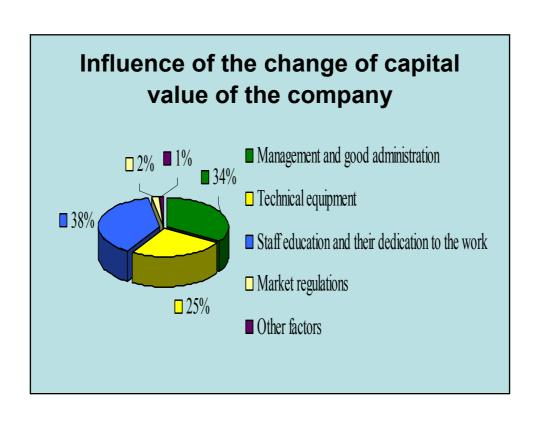
3. ANALYSIS OF THE DEVELOPMENT OF THE GEODETIC COMPANIES

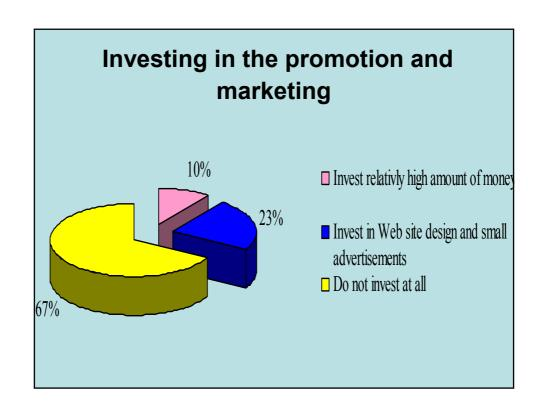
- organizational structure legal and ownership status,
- number of employees,
- technical equipment available,
- professional education of staff,
- growth of the capital of the company and other parameters.

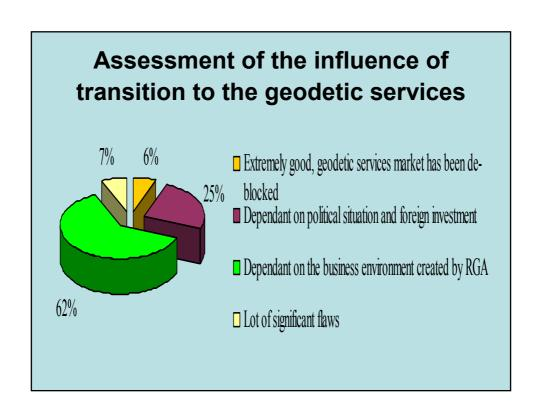


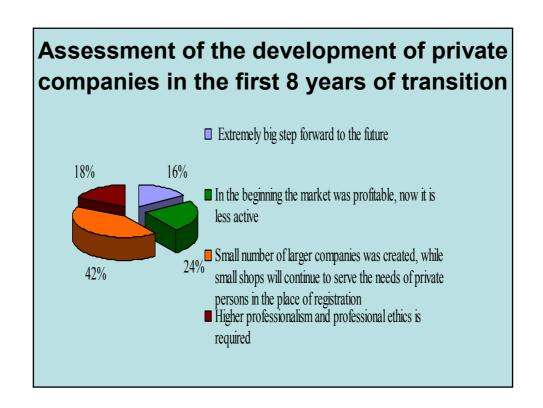


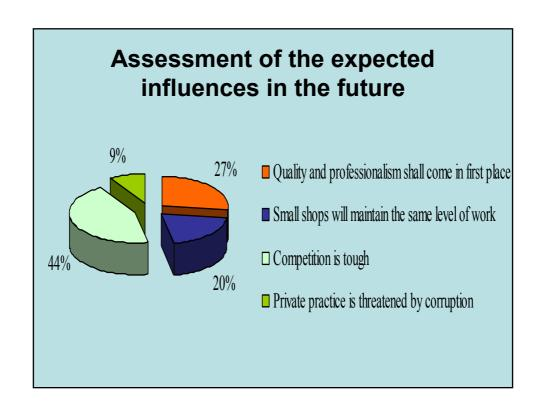












4. CONCLUSION

- Effect in May 2002, legislative framework,
- Restructuring of geodetic companies was done relatively quickly and successfully,
- Partnership between the RGA and the newly formed geodetic companies,
- Quick transformation from governmental to private sector,
- The financial effects is positive,
- Good management in the direct influence of the economic growth of the capital.

Thank you for your attention