

### **INTERNATIONAL ISSUES IN ADMINISTERING MARINE SPACES**

**TECHNICAL ISSUES** 

**DISCUSSION** 

## INTERNATIONAL ISSUES IN ADMINISTERING MARINE SPACES

TECHNICAL ISSUES

DISCUSSION



#### Administering Marine Spaces: International Issues



A publication of FIG Commissions 4 & 7 Working Group 4.3

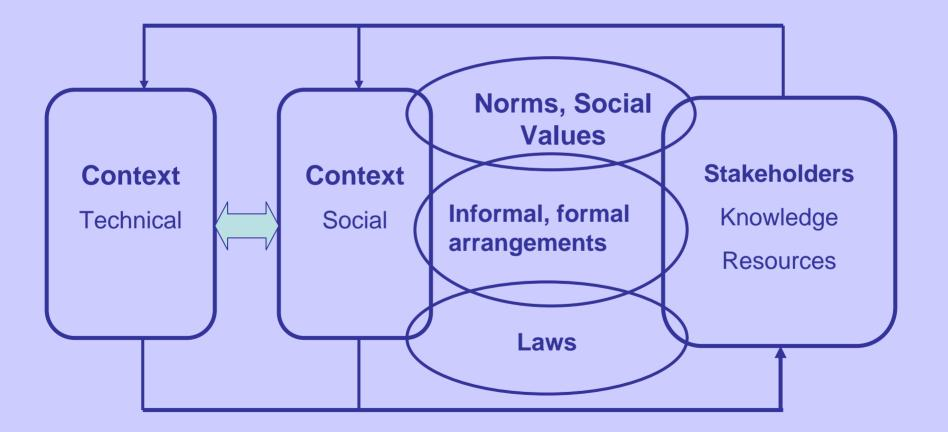


- General discussion of issues
- Asia and Pacific Region
- Europe
- North America
- Africa
- Small Island Developing States

TECHNICAL ISSUES

DISCUSSION

#### The Governance Challenge



From Paquet and Wilkins, 2002



#### **Many Types of Information**



Bathymetry

Shoreline Changes

**Accurate** 

**Up-to-date** 

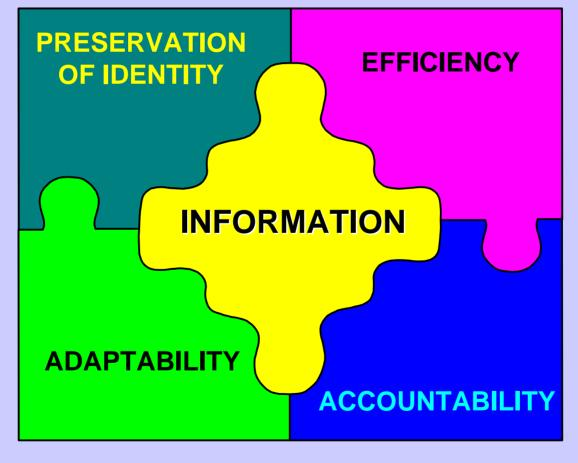
**Complete** 

# **600d Governance**

TECHNICAL ISSUES

**DISCUSSION** 

### Needs Accurate, Complete, Up-to-date Information



From Paquet and Wilkins, 2002



TECHNICAL ISSUES

**DISCUSSION** 

#### Stakeholder Identification

#### **Addressing:**

Lack of knowledge

**Government silos** 

Single issue focus

**Property rights uncertainties** 

Jurisdictional uncertainties, gaps, and overlaps

TECHNICAL ISSUES

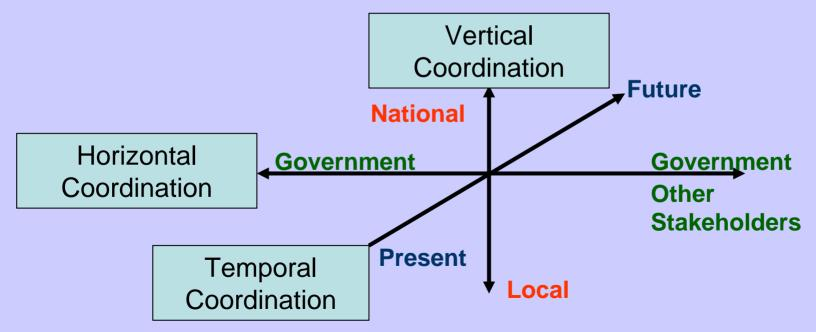
DISCUSSION

#### Stakeholder Engagement and Input

#### **Addressing:**

**Genuine consultation** 

Collaboration, coordination, cooperation, integration ...



After Prescott [1985]

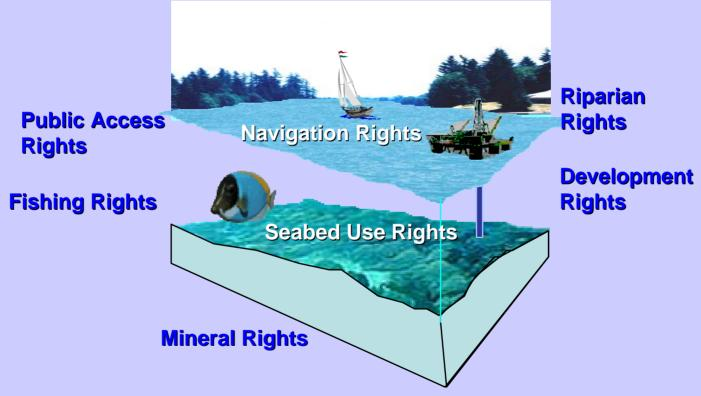


DISCUSSION

- Sovereignty
- Legislative jurisdiction
- Administrative authority
- Complex private and public rights
- Overlaps and gaps
- Boundaries: not defined or ill-defined

**TECHNICAL ISSUES** 

#### **Many Other Types of Marine Boundaries**



**TECHNICAL ISSUES** 

DISCUSSION

#### **Higher High Water, Large Tides (HHWLT)**

Higher High Water, Mean Tides (HHWMT)\*

Average, Medium or Mean High Water (MHW)

**Lower High Water** 

Mean Sea Level (MSL)

Average, Medium or Mean Low Water (MLW)

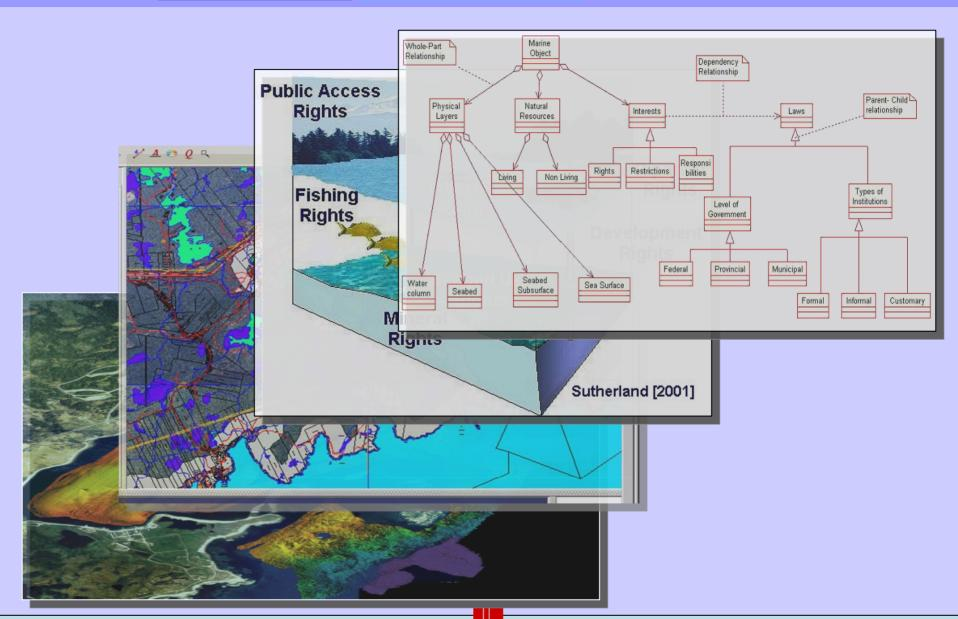
Lower Low Water, Large Tides (LLWLT)\*

Canadian Chart Datum

Surfaces (shown in Italics) are for reference only

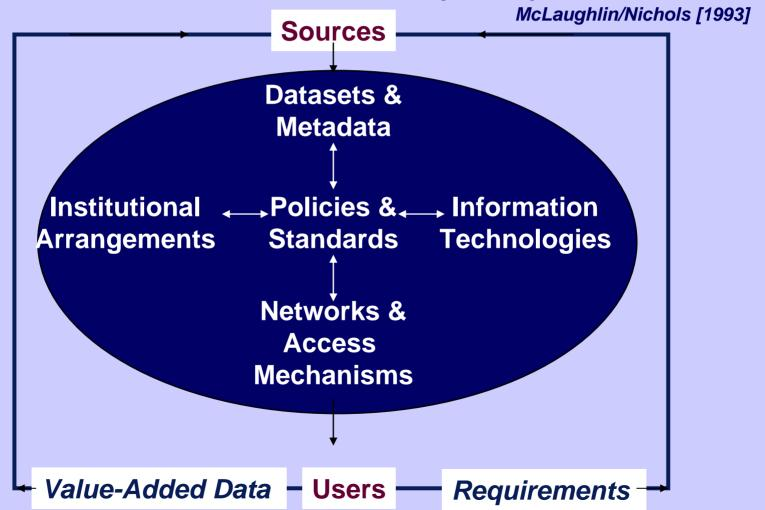
**TECHNICAL ISSUES** 

DISCUSSION



**TECHNICAL ISSUES** 

#### Marine Cadastre - Part of a Marine Geo-Spatial **Data Infrastructure (MGDI)**

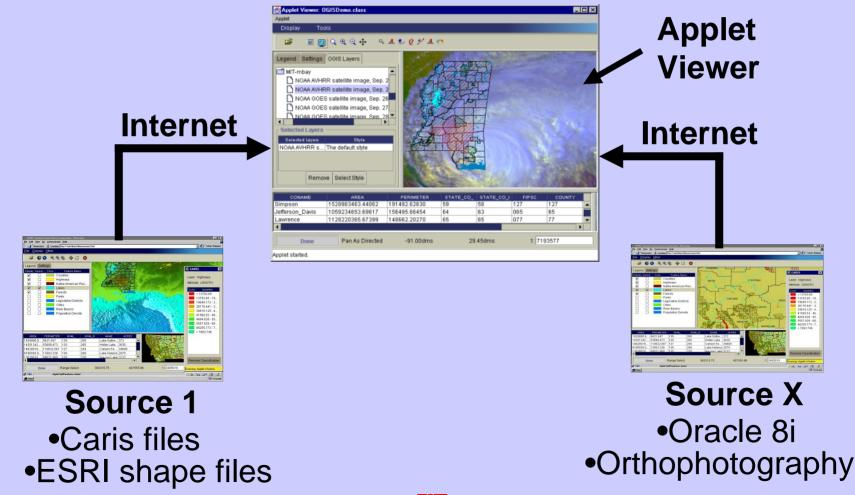


**TECHNICAL ISSUES** 

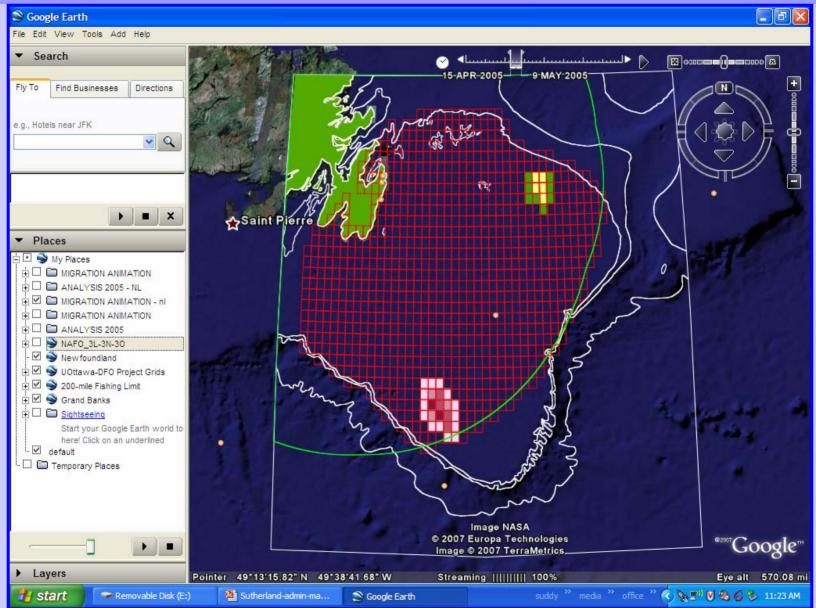
DISCUSSION

#### Web-GIS / Mapping Technologies

e.g., CARIS Spatial Fusion; ArcIMS etc.



**TECHNICAL ISSUES** 



**DISCUSSION** LEGAL ISSUES GOVERNANCE ISSUES TECHNICAL ISSUES STAKEHOLDER ISSUES

**DISCUSSION** 

