



Strategy of an integrated LAS in Korea

2007. 5. 21

Lee, Young-ho(KCSC)
Lee, Seong-hwa(MOGAHA)
Yang, Geun-ou(MOGAHA)



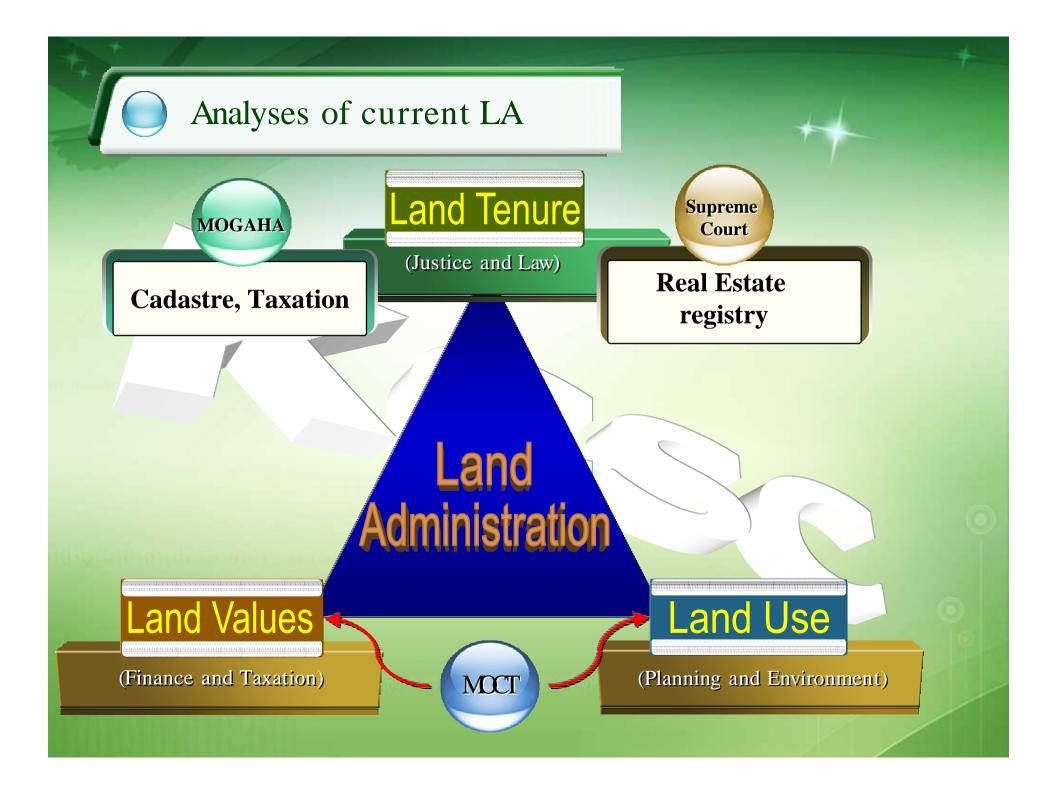


LA data is a main sector for successful e-government

Customer demands faster and better LA services

Lack of collaboration between LA organizations

Development of geo-policy on adequate LA context





Analyses of current LA

PBLIS

Development period

 $(1999.8 \sim 2002.12)$

- Main objectives
 - -Management of cadastral map
 - -Computation of
 - -Cadastral surveying
 - Supply cadastral data

IMIS

Development period

 $(1996.8 \sim 2002.12)$

- Main objectives
- -Land Use & Land Planning
- -Public land valuation
- -Management of foreigner land

KLIS

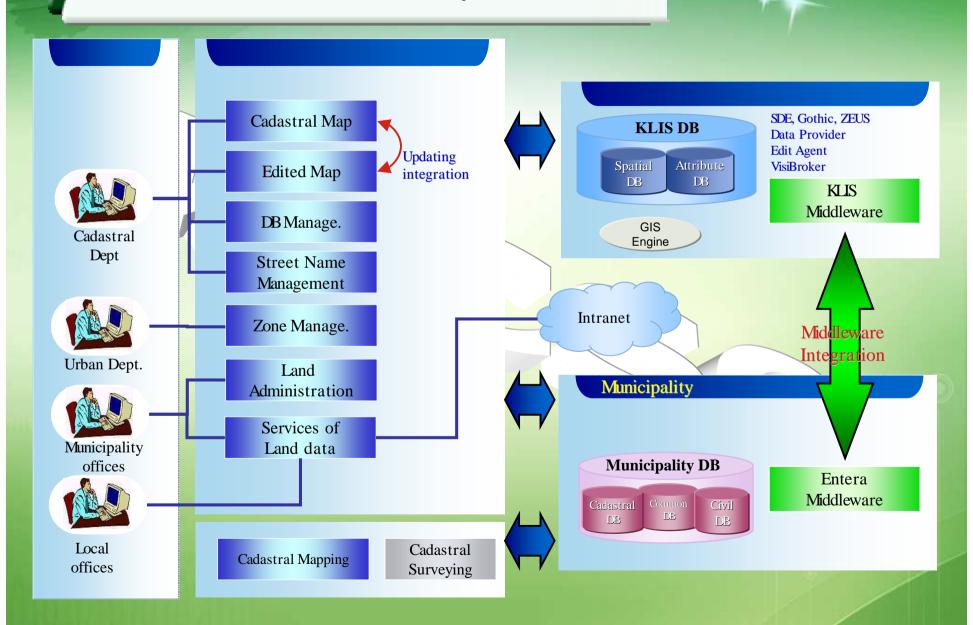
2001. 6 : Decision of development direction of KLIS

2003.6 ~ 2004.7 : Completion of KLIS development

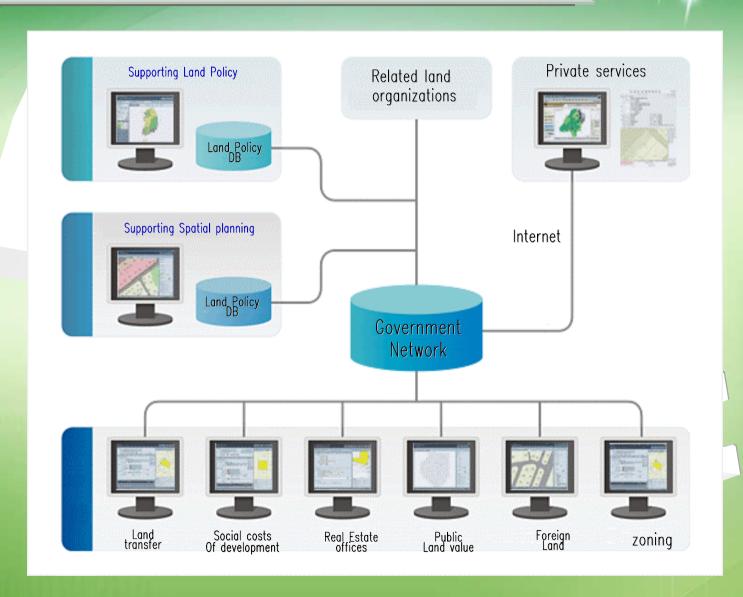
2004.9 ~ **2005.2** : System adjustment & testing

2005.6 ~ **2006.4** : Spread KLIS nationwide

Korea Land Information System (KLIS)



Land Management Information System (LMIS)

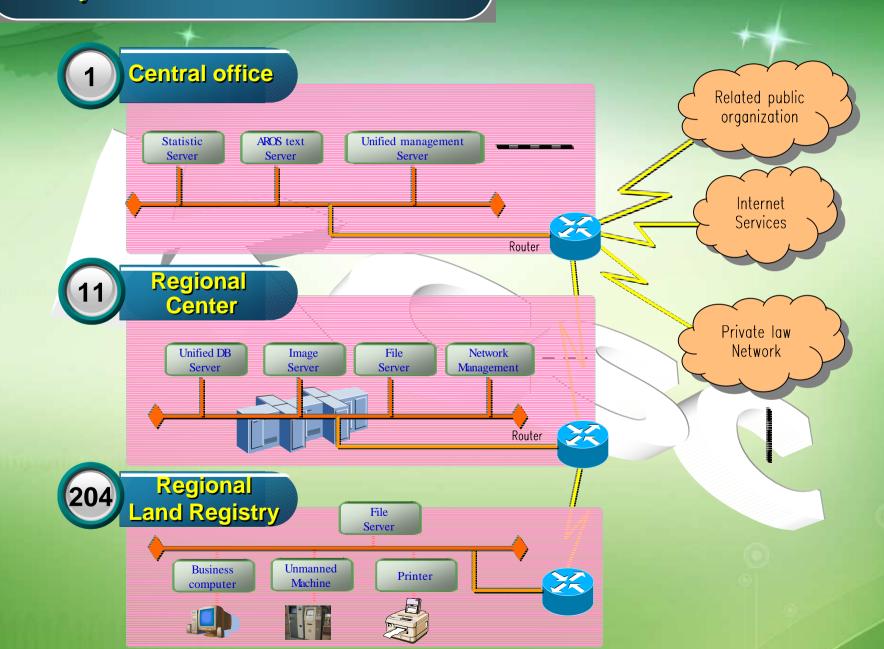


History of Automated Registry Office Systems (ARCS)

1993

- Design of strategic planning for AROS
- 1994 ~ 1996 Converting analogue data to digital format
- 1997 ~ 1998 Testing & Pilot operation
- 1999 ~ 2002 Spread AROS to whole land registry offices
- **2003.** 9
- Supreme court was launched second project
- Web based land registry business
- Collaboration with related organizations
- Internet service for private sectors

System architecture of ARCS



Class diagram of ARCS

Heading Sheet RegionalCourt -PropertyUniqueID -DisplayNumber -CourtCode -BuildingName -CourtName -BuildingNumber -CourtAddress -Area -LandUseCategory RealEstateAddress LandRegistry(RegistryDocument -PropertyUniqueID -PropertyID -RegistryID -Province -RegistryName -PropertyType -City -RegistryAddress -ControlRegistry -Distict -ControlCourt -TypeOfValidity -ParcelNumber Gabgu(Ulgu(-PropertyUniqueID -PropertyUniqueID -Order -Order -PurposeOfTitle -PurposeOfTitle

OwnerNameOfGabgu(

-UpdatedDate

-ReasonOfUpdate

-PropertyUniqueID
-OwerName
-PersonID
-Address
-Nationality
-ShareRightOfProperty

OwnerNameOfUlgu(

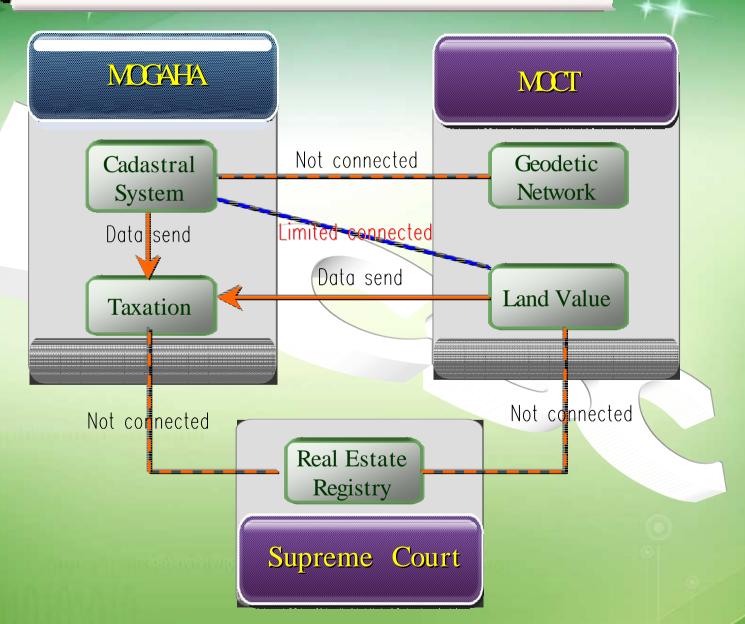
-UpdatedDate

-ReasonOfUpdate

-PropertyUniqueID
-OwerName
-PersonID
-Address
-Nationality
-ShareRightOfProperty

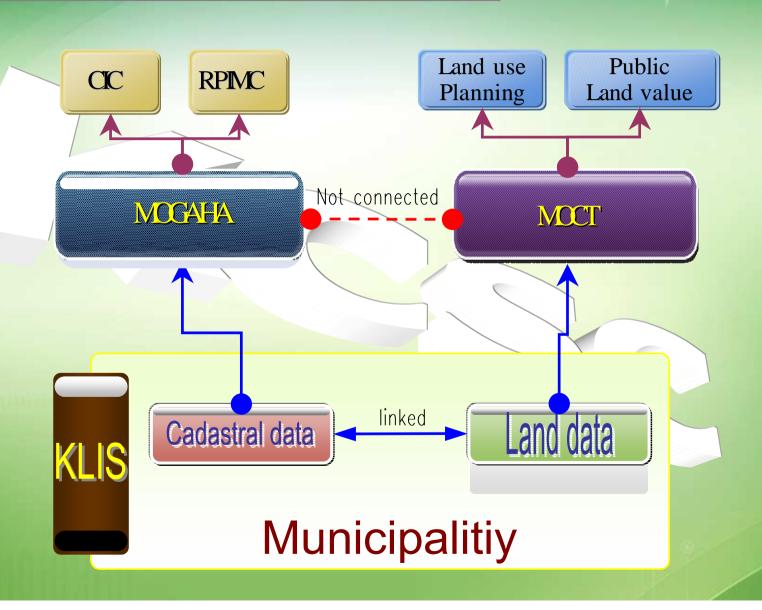


Current Data workflow within LA





Current Data workflow within LA





Strategy for an integrated LAS

Proposed model for integrating cadastral and real estate registry

Cadastre -ParcelUniqueID -ParcelNumber -ParcelPropertyUniqueID -Owner -Owner -OwnerID -ParcelPropertyUniqueID -ParcelPropertyUniqueID

Create common Unique ID

- Real property has one or more parcels
- A parcel has at least a real property



Strategy for an integrated LAS

- Supply the largest possible quantity of information to external public agents
- Prevent the need for citizens to visit land administration offices
- Satisfy the information requirements of public and private customers
- Guarantee not just availability, but also up to date data information
- Integrity and consistency between cadastral data, taxation, land use, land use planning, real estate
- Automatic transaction between cadastral system and real estate system
- Creation a commission between Land administration organizations
- Development of geo-policy on adequate LA context
- Common investment for building human capacity
- Creation an integrated LA system to adjust and harmonize national geodetic network
- Supplying LA data for public agents regularly
- Providing and developing diverse products and services based on LAS

Conclusion

- The systematic management of the land will enable and help to make right administrative decisions
- Collaboration between LA organizations should be supported a basis of establishment of a good land administration in Korea
- LAS will be guaranteed transparent information and provided integrated spatial data for possibility of multiple analyses

