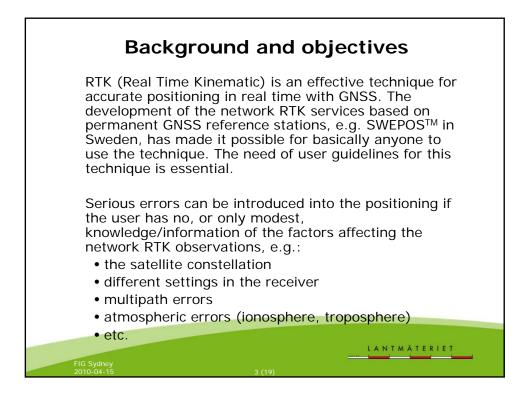


FIG Congress 2010 Facing the Challenges – Building the Capacity Sydney, Australia, 11-16 April 2010



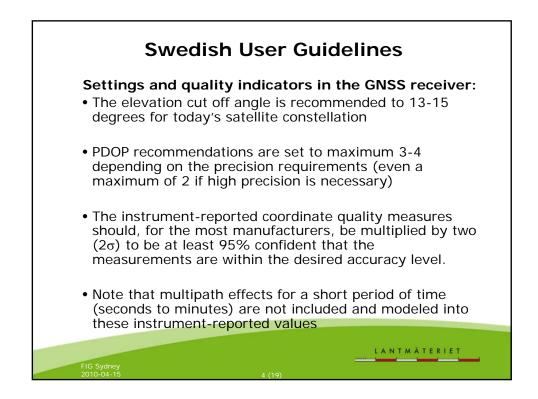
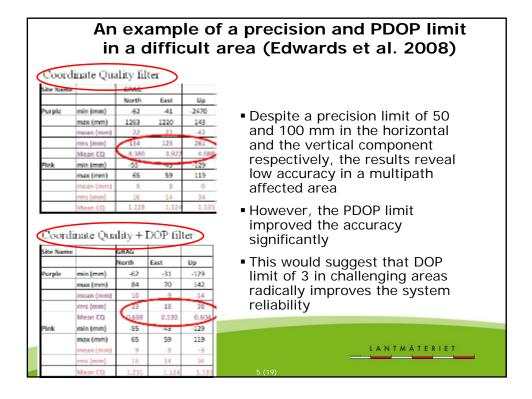
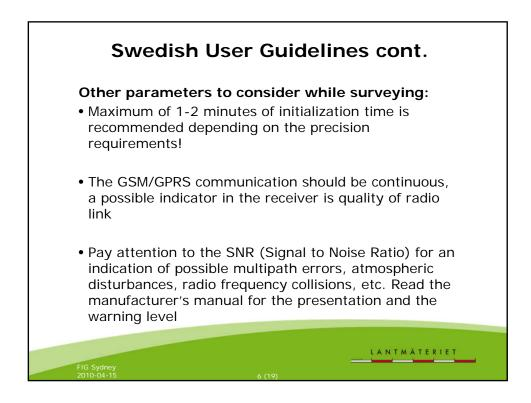
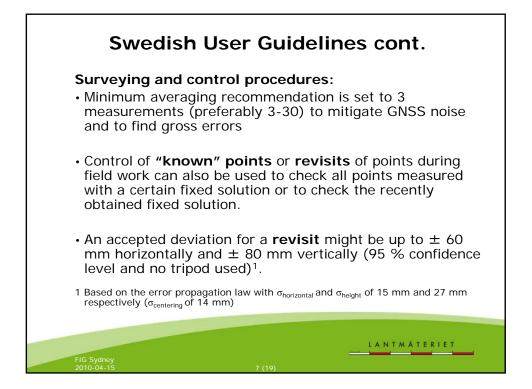
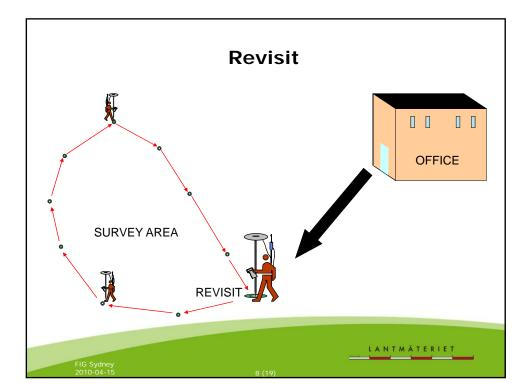


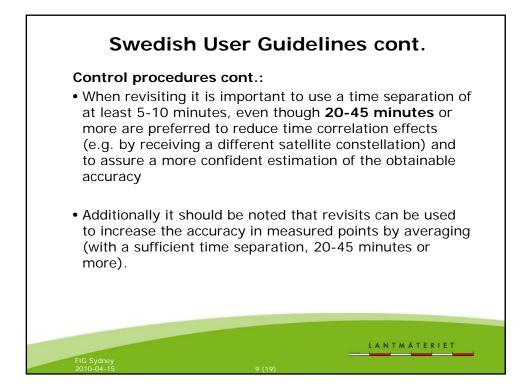
FIG Congress 2010 Facing the Challenges – Building the Capacity Sydney, Australia, 11-16 April 2010

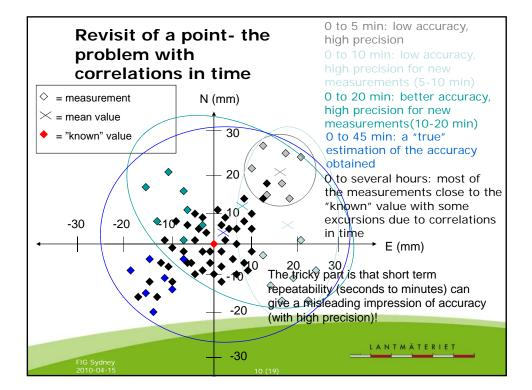


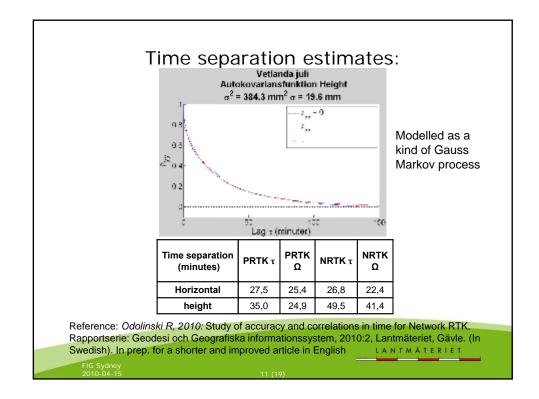


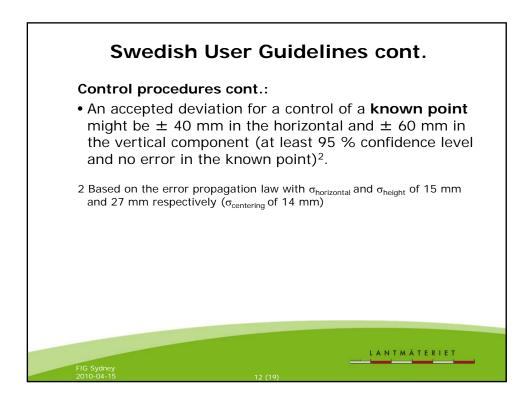


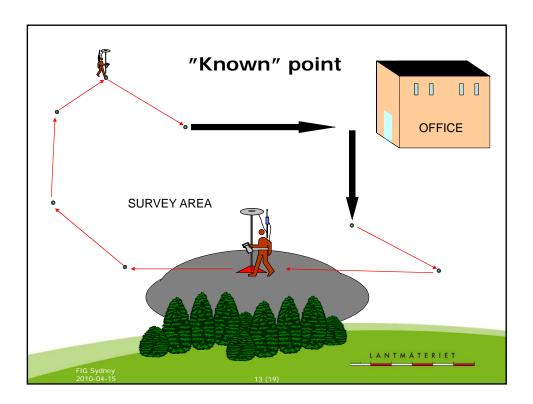


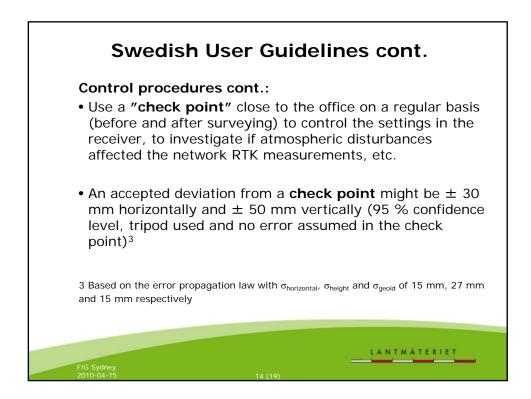


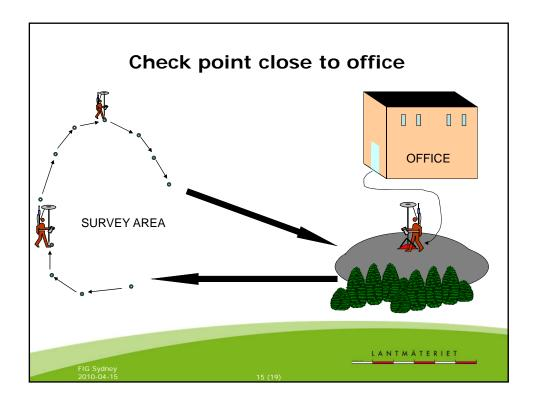












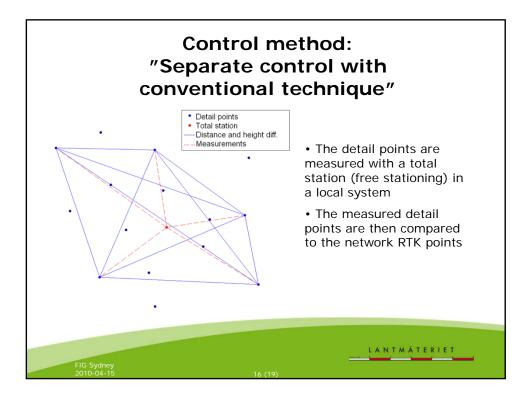
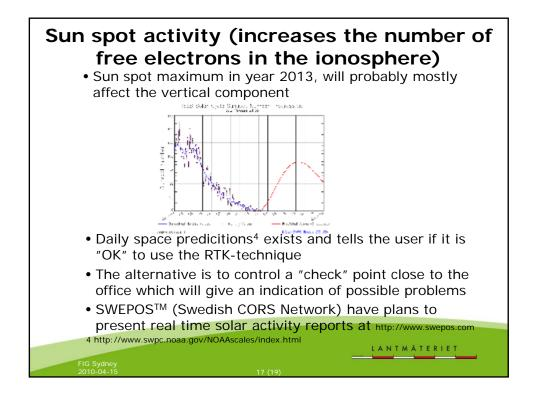
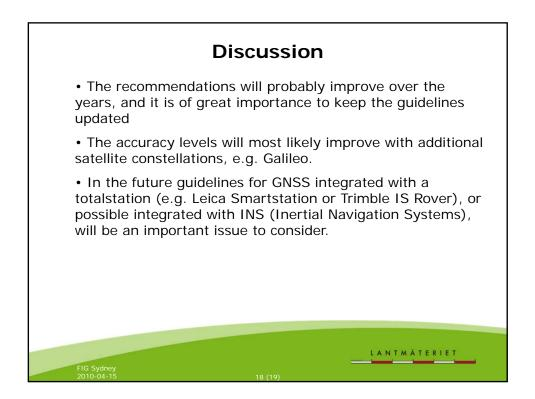


FIG Congress 2010 Facing the Challenges – Building the Capacity Sydney, Australia, 11-16 April 2010





References
<i>Edwards S, Clarke P, Goebell S, Penna N, 2008:</i> An examination of commercial network RTK GPS services in Great Britain. School of Engineering and Geosciences, Newcastle University, Newcastle.
Henning W, 2008: National Geodetic Survey user guidelines for classical real time GNSS positioning. National Geodetic Survey, april 2008.
Odolinski R & Sunna J, 2009: Detail surveying with Network RTK – an accuracy research. Rapportserie: Geodesi och Geografiska informationssystem, 2009:2, Lantmäteriet, Gävle. (In Swedish)
<i>Odolinski R, 2010a:</i> Study of accuracy and correlations in time for Network RTK. Rapportserie: Geodesi och Geografiska informationssystem, 2010:2, Lantmäteriet, Gävle. (In Swedish)
<i>Odolinski R, 2010b:</i> Study of accuracy and correlations in time for Network RTK. Improved and shortened article of the report above, in process.
Odolinski R, 2010c: User Guidelines for Network RTK. Rapportserie: Geodesi och Geografiska informationssystem, 2010: 3, Lantmäteriet, Gävle. (In Swedish)
Thank you for listening!
Questions?
FIG Sydney robert.odolinski@lm.se