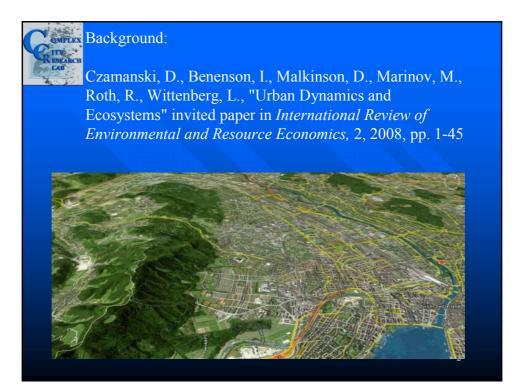


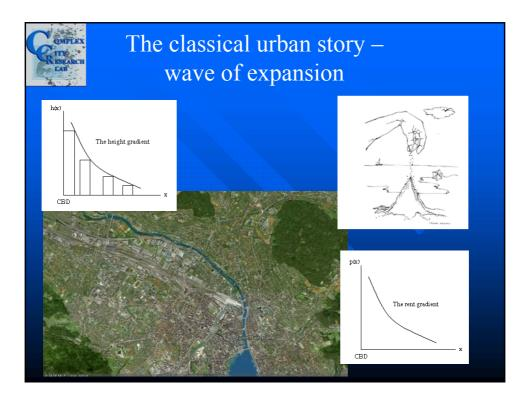
Urban sprawl will save ecosystems - what happens at the urban fringe?

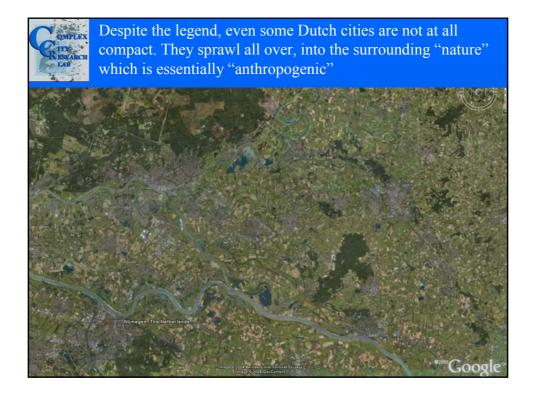
D. Czamanski Technion – Israel Institute of Technology

May 2009












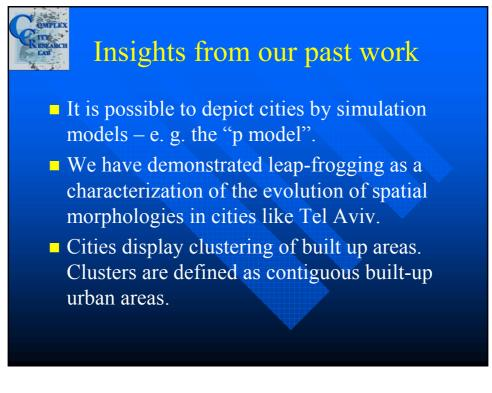





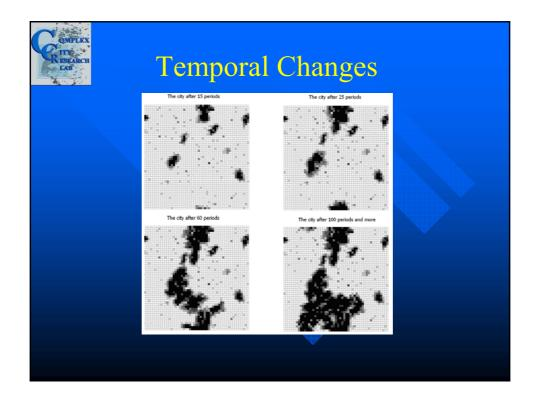


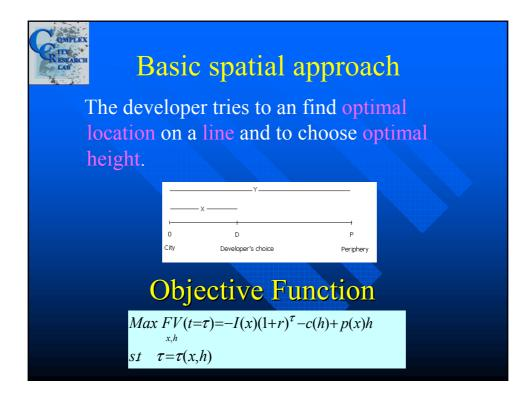
Background:

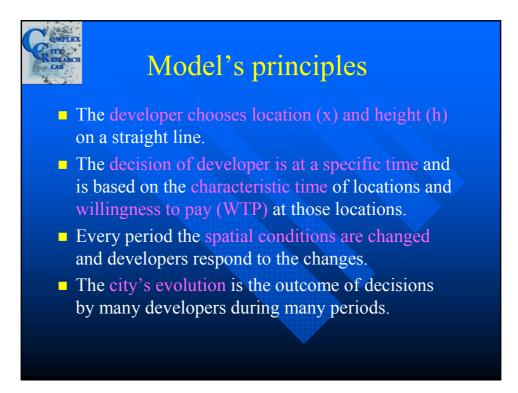
Benguigui, L., Czamanski D., Marinov, M. and Portugali, Y., "When and Where Is a City Fractal?" in Environment & Planning B, 27, 2000, pp. 507-519 Benguigui, L Czamanski D., Marinov, M., "The Dynamics of Urban Morphology: the Case of Petah Tikvah" in *Environment & Planning B*, 28, 2001, pp. 447 – 460 Benguigui, L., Czamanski D. and Marinov, M., "City Growth as a Leap-Frogging Process: an Application to the Tel Aviv Metropolis" in Urban Studies, 38(10), 2001, pp. 1819 – 1839 Benguigui, L. and Czamanski D., "Simulation Analysis of the Fractality of Cities" Geographical Analysis, 36(1), 2004 Benguigui, L., Czamanski D. and Marinov, M., "Scaling and urban growth" Journal of Modern Physics C 15(7), 2004, pp. 989-996 Benguigui, L., Blumenfeld, E., Czamanski, D., "The Dynamics of Urban Morphology" in Environment and Planning B, 33, 2006, pp. 269 – 284 Benguigui, L., Czamanski, D., Roth, R., "Modeling cities in 3D: a cellular automaton approach" in Environment and Planning B, 35(3) 2008, pp. 413-430 Aravot, I., Benguigui, L., Blumenfeld, E., Czamanski, D., "Studying urban development in Tel Aviv based on its morphology alone" in Emergence: Complexity and Organization, 11:1, 2009













Where does the city sprawl? The land beyond the city boundary is never a natural reserve full of the wildlife...

The city sprawl into the *anthropogenic land-uses*, which are agriculture with a fraction of built-up areas, abandoned or yet uncultivated areas. Surprisingly, this major land-use type is almost ignored by the regional science. The nowadays paradigms of urban geography and ecology focus on the urban and wildlife states and miss the intermediate one



