

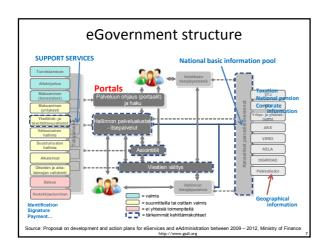


# SDI Essential Element in our Community Geospatial sector in a strong position \* SDI's used in nearly every country. Growing consumer markets (mobiles, internet, etc). Private companies producing high advanced innovative products. Geodesy science in a well advanced stage: integrated systems, 3D modeling, real time 4D. Strong growth voluntary collected data in communities. Increasing use of cloud computing systems. Gl essential part of security and safety sectors by Spatial Enabled Facilities.





## The national geoportal (developed by the National Land Survey) will be the main entrance to national and local spatial datasets and services — the pilot of geoportal will be launched in May 2009 — The development of spatial data infrastructure and geoportal is a huge task for cooperation among the Finnish GI community. The National Council for Geographical Information will be formed according to the GI Law — Secretariat by National Land Survey of Finland In addition: National INSPIRE-network (voluntary based, open to all ) — To help the implementation of SDI — Best-practice networking — Voluntary participation in development of the National Geoportal — Development of conditions for use of spatial data




### SDI in Finland

- The Government bill for the National SDI legislation in Finland was delivered to the Parliament in March 2009
- The bill is expected to be passed in May 2009
- European legislation and international standards are the basis for the implementation of the national spatial data infrastructure in Finland
- The accessible spatial datasets and the network services build up the infrastructure on which the usage of data will be established.

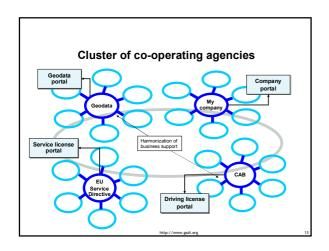
http://www.gsdi.org






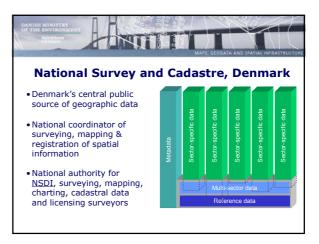
















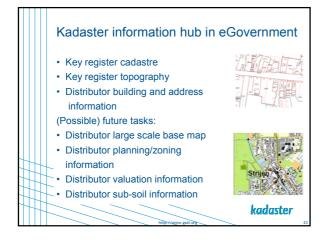



















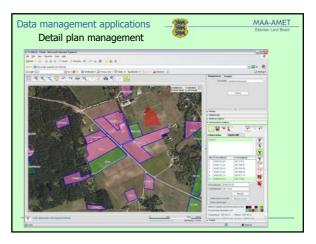


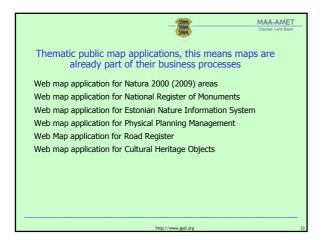








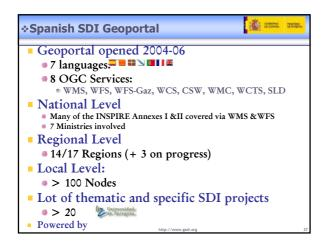









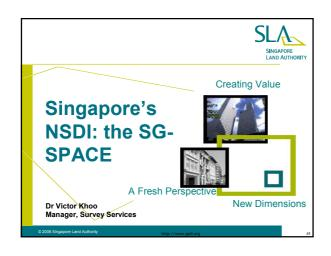




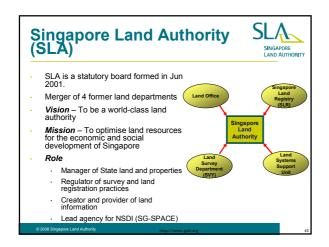


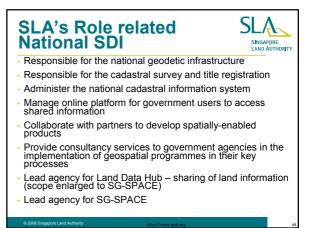














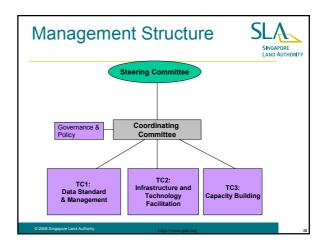


## SLA's Role in SG-SPACE Name of Law) co-chair an inter-ministry steering committee for SG-SPACE CE co-chair the an inter-agency coordinating committee for SG-SPACE



Co-chair in various technical committees and

• Governance team to lead in geospatial policies



## Many Opportunities for NMAs around the Globe

## GSDI / NMA Actions

- •Expanding cooperation with platforms and NMAs in other regions.
- $\bullet \text{Making}$  use of each other's successes in the development and implementation of SDIs in all parts of the world.
- $\bullet$  Working on SDI convergences on global level starting at the GSDI 11 Conference 2009 (NL).



http://www.gsdi.