

28 May - 1 June 2023 Orlando Florida USA

Protecting Our World, Conquering New Frontiers

Asia Pacific Capacity (Capability) Development Network

Work plan 2023-2026

Network Chair - Rob Sarib







Protecting Our World, Conquering New Frontiers



Professionals and their organisations have the capability and capacity (CC) to modernise geospatial survey infrastructures (GSIs), and to meet future geospatial and survey challenges.



International Fédération of Surveyors Fédération Internationale des Géomètres Internationale Vereinigung der Vermessungsingenieure





Protecting Our World, Conquering New Frontiers



- CCs are developed and sustainable through alliances with like-minded bodies or development partners.
- Communities are self-reliant, have a culture of learning and innovation, and comprise of a blend of mature and young professionals, and gender.
- Issues and challenges are resolved by a regional, unified, coordinated and collaborative approach.
- FIG profile and membership in the Asia Pacific region is enhanced







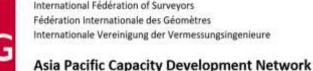


Protecting Our World, Conquering New Frontiers



- Objectives of the regional group Pacific Geospatial Surveying Council (PGSC) Strategy 2017-2027 "Positioning the Pacific Islands Countries and Territories for the Future" are progressed
- A strategy to regionalise CC development in the south east Asia region is developed.
- CC activity is recognised as an integral part of an organisation's business
- Our professionals are contributing to the measurement and monitoring of the United Nations (UN) Sustainable Development Goals (SDGs).









Protecting Our World, Conquering New Frontiers



- Identifying and evaluating the essential CCs of the geospatial and surveying community.
- Technical, administrative and professional advice / support through organising, facilitating and actively participating in –
 - Discussion forums
 - Meetings
 - Seminars / Workshops
 - Technical Sessions



International Fédération of Surveyors Fédération Internationale des Géomètres Internationale Vereinigung der Vermessungsingenieure





Protecting Our World, Conquering New Frontiers



- Advocating and sourcing material to demonstrate the importance of GSIs, and its professionals to the broader community, stakeholders and decision makers.
- Encouraging co-operation and collaboration between countries, likeminded agencies, donor and / or funding organisations, and related professions, through partnerships and agreements.
- Connecting and engaging professional networks from traditional and non-traditional industry sectors.



International Fédération of Surveyors Fédération Internationale des Géomètres Internationale Vereinigung der Vermessungsingenieure





- Deliver support to the Pacific Island Countries and Territories (PICTs) and PGSC with their strategic and implementation plans.
- Engage better with countries from the south east Asia sub region
- Participate in forums, meetings, seminars / workshops, and technical sessions.
- Ensure more consistent inclusion and assistance from both the academia and corporate sector



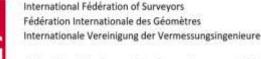
International Fédération of Surveyors Fédération Internationale des Géomètres Internationale Vereinigung der Vermessungsingenieure





- Assist with the preparation of regional, sub regional, country or organisation based strategic / implementation / operational plans.
- Advise and advocate on UN initiatives Global Geodetic Reference Frame, Integrated Geospatial Information Framework, Geodetic Centre of Excellence
- Discover existing CC building material, and suitable platforms for portals to share knowledge, experiences and ideas.
- Work with educational institutions to explore how core competencies for GSI can be provided and recognised.









- Conceptualise a framework or mechanism that will support mutual recognition of GSI qualifications between countries in a region
- Source communication material / fact sheets that explains the importance and value of GSIs
- Create information that clarifies the role of FIG AP CDN and its partners.
- Collaborate with FIG Commission 5 on the Reference Frame in Practice workshops, and updating of the FIG Publication Reference Frame in Practice Manual.





International Fédération of Surveyors





28 May - 1 June 2023 Orlando Florida USA

Our Members

Protecting Our World, Conquering New Frontiers

Dr. Matt Amos - IAG, LINZ

Mr. Neil Ashcroft - Leica Geosystems

Mr. Brent Jones - ESRI

Organized Bu



Ms. Rosamond Bing - PGSC Chair, Tonga Gov.

Mr. Graeme Blick - UN SCoG, LINZ

Ms. Allison Craddock - UN SCoG - ETCD, IGS

Mr. Nicholas Brown - Geoscience Australia

International Fédération of Surveyors Fédération Internationale des Géomètres Internationale Vereinigung der Vermessungsingenleure

Asia Pacific Capacity Development Network

Dr. Ryan Keenan – FIG Commission 5, UN SCoG ETCD, UN GGCE - IAC

Mr. Andrick Lal - PGSC, Pacific Community

Dr. Suelynn Choy – FIG Commission 5, IAG

Mr. Mikael Lilje - FIG Vice President

Mr. Basara Miyahara - UN GGIM AP, GGOS Chair, Geospatial Information Authority of Japan

Mr. Gerry Ong - ASEAN Flag

Mr. Asakaia Tabua - PGSC, Fiji Gov.







28 May - 1 June 2023 Orlando Florida USA

Protecting Our World, Conquering New Frontiers



Dr. John Dawson – Geoscience Australia

Dr. Nic Donnelly - FIG Commission 5, LINZ

Mr. Viliami Folau - PGSC, Tonga Gov.


Ms. Sharafat Gadimova - UNOOSA ICG

Ms. Meizyanne Hicks - PGSC Vice Chair

Mr. Matt Higgins – GNSS Expert

Mr. Ady Ruchiatan – President ASEAN Flag

Organized By



Asia Pacific Capacity Development Network

Ms. Molly Powers - National Institute of Water and Atmospheric Research (NIWA)

Dr. Dan Roman – UN SCoG, NOAA - NGS

Ms. Kate Fairlie – FIG, Land Equity International

Mr. Lee Hellen - Geospatial Council of Australia Mr. Rob Sarib - FIG AP CDN, Geospatial Council of Australia

Mr Noor Raziq – Lecia Geosystems

Prof. Chris Rizos – GNSS Expert





Diamond Sponsors



Protecting Our World, Conquering New Frontiers



Our Partners (working groups / organisations)

- International Association of Geodesy (IAG);
- International GNSS Service (IGS);
- UN Office of Outer Space Affairs International Committee on GNSS (OOSA ICG);
- UN Global Geospatial Information Management Asia Pacific (GGIM AP);
- UN Sub-Committee on Geodesy Education Training Capability Development (SCoG -ETCD);
- UN Global Geodetic Centre of Excellence (GGCE); and
- Group on Earth Observations (GEO)



International Fédération of Surveyors





Organized Bu

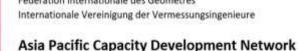
FIG WORKING WEEK 2023 28 May - 1 June 2023 Orlando Florida USA

Protecting Our World, Conquering New Frontiers



- Pacific Geospatial Surveying Council (PGSC);
- Pacific Community (SPC) Geoscience Energy Maritime Division (GEM);
- Geoscience Australia;
- Bureau of Meteorology (Australia);
- Land Information New Zealand (LINZ);
- Geospatial Information Authority of Japan;
- JUPEM Department of Survey and Mapping, Malaysia;
- Ministry of Lands & Natural Resources Tonga;

Fidération al Fédération of Surveyors Fédération Internationale des Géomètres Internationale Vereinigung der Vermessu







Protecting Our World, Conquering New Frontiers



- Ministry of Lands and Mineral Resources Fiji;
- ASEAN Flag country members Brunei, Indonesia, Malaysia, Philippines, Singapore, Thailand, Vietnam
- Geospatial Council of Australia;
- Surveying and Spatial New Zealand;
- Fiji Institute of Surveyors;
- Japan Federation of Surveyors; and
- National Oceanic and Atmospheric Administration (NOAA) includes National Geodetic Survey (NGS) and Office of Coast Survey (OCS)

Organized By

International Fédération of Surveyors Fédération Internationale des Géomètres Internationale Vereinigung der Vermessungsingenleure Asia Pacific Capacity Development Network





28 May - 1 June 2023 Orlando Florida USA

Protecting Our World, Conquering New Frontiers



Ms. Allison Craddock: craddock@igs.org

Mr. Andrick Lal: andrickl@spc.int

Mr. Basara Miyahara: miyahara-b96ip@mlit.go.jp

Mr. Dan Roman: <u>dan.roman@noaa.gov</u>

Mr. Rob Sarib: rob.sarib@gmail.com

Dr. Ryan Keenan: ryan.keenan@me.com



International Fédération of Surveyors Fédération Internationale des Géomètres Internationale Vereinigung der Vermessungsingenleure

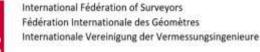




Protecting Our World, Conquering New Frontiers

Many thanks for listening!

Organized By





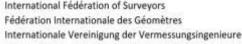


Protecting Our World, Conquering New Frontiers

Sessions at Orlando

- Monday, 29 May 08:00–08:50 Nassau, Hilton/Waldorf SIDS MORNING MEETING
- Monday, 29 May 11:30–13:00 Nassau, Hilton/Waldorf *TS01D: SIDS - INTRODUCTIONS OF GLOBAL AND REGIONAL SUPPORTING PARTNERS - Session 1*
- Monday, 29 May 14:30–16:00 Broadway/Carnegie, Hilton/Waldorf *TS02J: SIDS - TOP CONCERNS OF THE CARIBBEAN SIDS - Session 2*
- Monday, 29 May 16:30–18:00 Nassau, Hilton/Waldorf
 TS03D: SIDS TOP CONCERNS OF THE CARIBBEAN SIDS Session 3









Protecting Our World, Conquering New Frontiers

Sessions at Orlando

- Tuesday, 30 May 11:30–13:00 Nassau, Hilton/Waldorf
 TS04D: SIDS SUMMARY SESSION AND DEVELOPMENT OF DRAFT DECLARATION - Session 4
- Tuesday, 30 May 14:30–16:00 Taylor, Hilton/Waldorf
 TS05G: BUILDING CAPACITY IN GEODETIC COMPETENCY



International Fédération of Surveyors Fédération Internationale des Géomètres Internationale Vereinigung der Vermessungsingenieure





Protecting Our World, Conquering New Frontiers

Sessions at Orlando

- Wednesday, 31 May 07:45–08:45 Nassau, Hilton/Waldorf
 ASIA & THE PACIFIC CAPACITY DEVELOPMENT NETWORK MORNING MEETING
- Wednesday, 31 May 14:30–16:00 Flagler/Gilchrist, Hilton/Waldorf *TS08B: FIG AFRICA CAPACITY DEVELOPMENT NETWORK – MEETING*
- Wednesday, 31 May 14:30–16:00 Palm, Hilton/Waldorf
 TS08F: FIG AMERICAS CAPACITY DEVELOPMENT NETWORK MEETING



