









## **About Lantmäteriet**



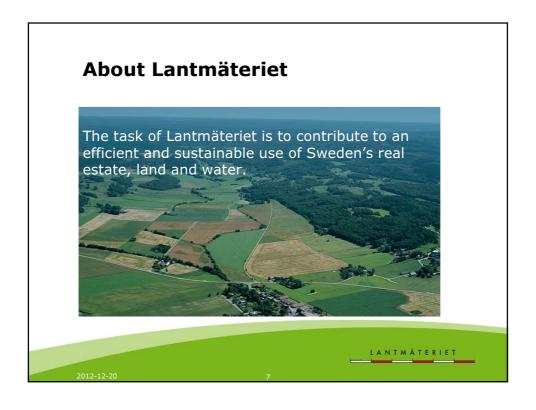
Lantmäteriet, the Swedish mapping, cadastral and land registration authority.


Lantmäteriet is a knowledge-based organisation, and the leading producer in Sweden of geographic databases and maps.

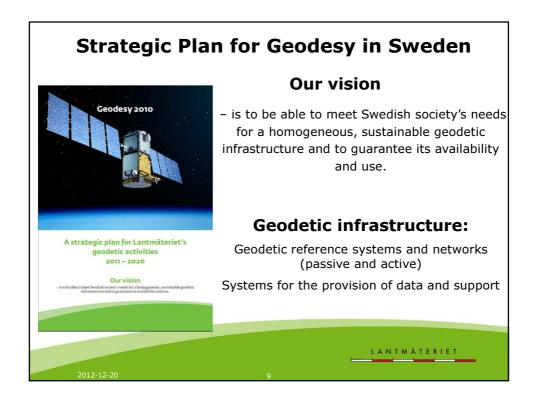
Lantmäteriet has been mapping Sweden since 1628.


LANTMÄTERIET


2012-12-20









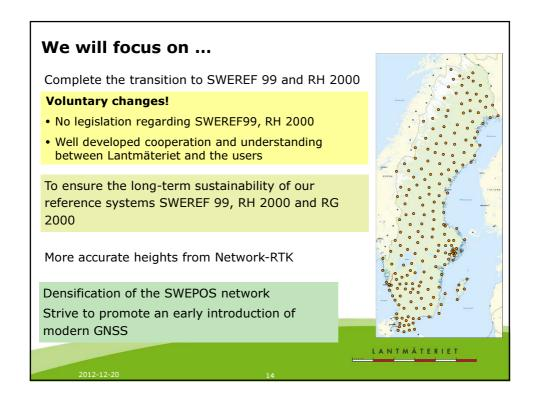


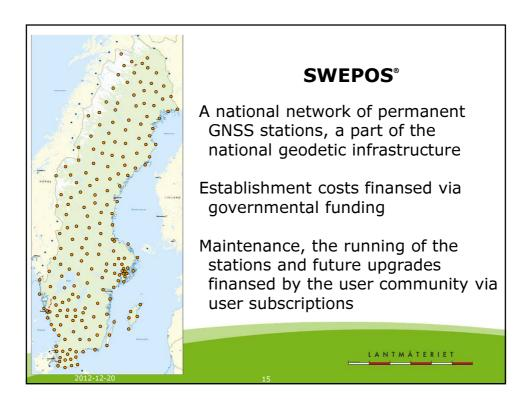
## The Strategic Plan has a strong focus on the Users


- New users: Machine control and guidance, agriculture
- These users not so interested in the geodesy but want the "black box" to work.














## **Our international role**

- Geodesy is global and we use international cooperation to solve national issues
- National  $\Rightarrow$  Regional  $\Rightarrow$  Global
- Our national coordinate and height systems used to be national. Today they are part of international systems.
- We contribute with geodetic observations to international organisations. In return we get access to global products
- We are active in international cooperation.



LANTMÄTERIET

112-12-20

10

## **Summary**

- Tradition to work with a 10 year plan.
- Needs to be translated into actions
- Coming period focus on "Heighting with GNSS" as well as developing the national CORS
- Challenge: Recruiting new staff.

LANTMÄTERIET