

from disaster

Organised by





Platinum Partners





Diamond Partner



CHRISTCHURCH, NEW ZEALAND 2-6 MAY 2016

Recovery

from disaster

FULTON HOGAN MOBILE APP

MOBILISING A REMOTE WORKFORCE

JANA PFEFFEROVA
















CHRISTCHURCH, NEW ZEALAND 2-6 MAY 2016

Recovery

from disaster

FULTON HOGAN

- + Since 1933
- + New Zealand, Australia and South Pacific
- + Transport and Civil Infrastructure
 - Road Maintenance
 - Traffic Management
 - Civil Construction
 - Water Infrastructure

















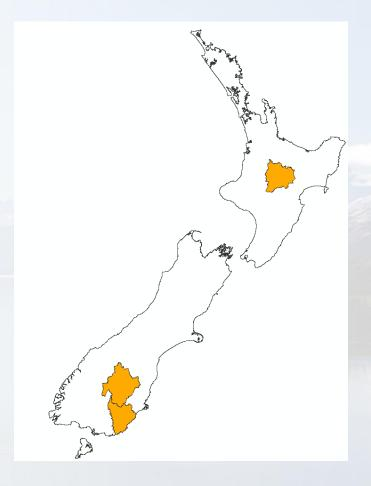
CHRISTCHURCH, NEW ZEALAND 2-6 MAY 2016

Recovery

from disaster

FULTON HOGAN AND GIS

- Clutha
- Central Otago
- Taupo

















CHRISTCHURCH, NEW ZEALAND 2-6 MAY 2016

Recovery

from disaster

GIS AT FULTON HOGAN

- View Data
- Search Location
- Red Marking
- Provide Reports
- Share Data
- + Disconnected Environment

















CHRISTCHURCH, NEW ZEALAND 2-6 MAY 2016

Recovery

from disaster















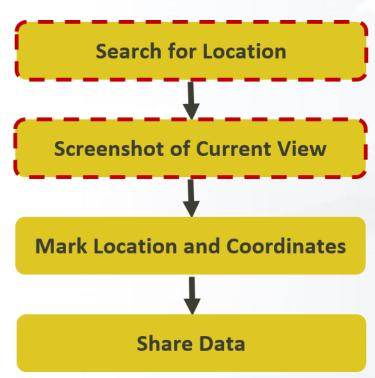




CHRISTCHURCH, NEW ZEALAND 2-6 MAY 2016

Recovery

from disaster















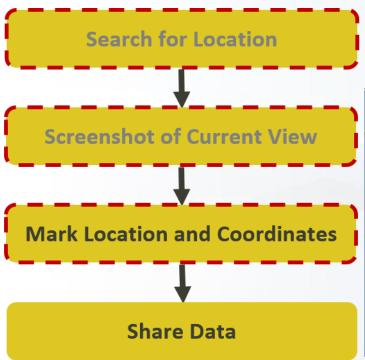


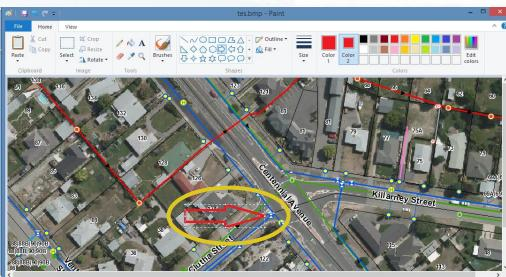


CHRISTCHURCH, NEW ZEALAND 2-6 MAY 2016

Recovery

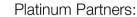
from disaster















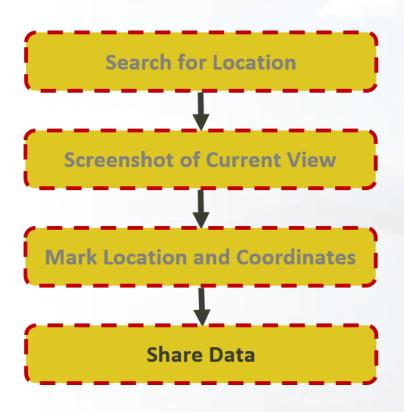




CHRISTCHURCH, NEW ZEALAND 2-6 MAY 2016

Recovery

from disaster















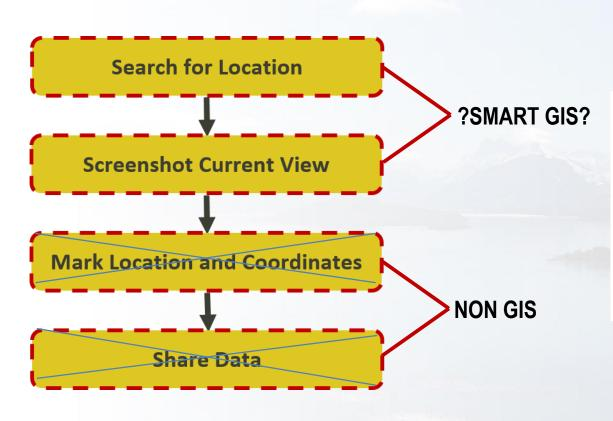




CHRISTCHURCH, NEW ZEALAND 2-6 MAY 2016

Recovery

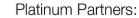
from disaster



















CHRISTCHURCH, NEW ZEALAND 2-6 MAY 2016

Recovery

from disaster


SMARTER SOLUTION

+ Requirements



























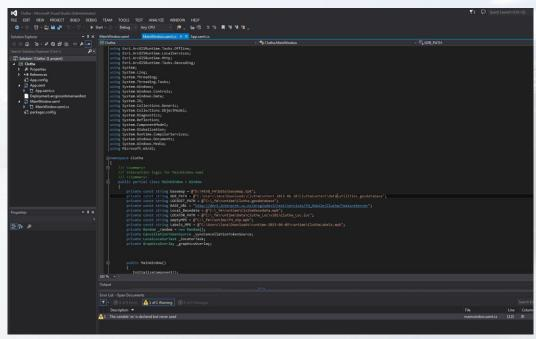
CHRISTCHURCH, NEW ZEALAND 2-6 MAY 2016

Recovery

from disaster

MOBILE MAPPING APP

- + ArcGIS Runtime for .NET
- + Windows Platform
- + #C
- + Microsoft Visual Studio















Diamond Partner



CHRISTCHURCH, NEW ZEALAND 2-6 MAY 2016

Recovery

from disaster

















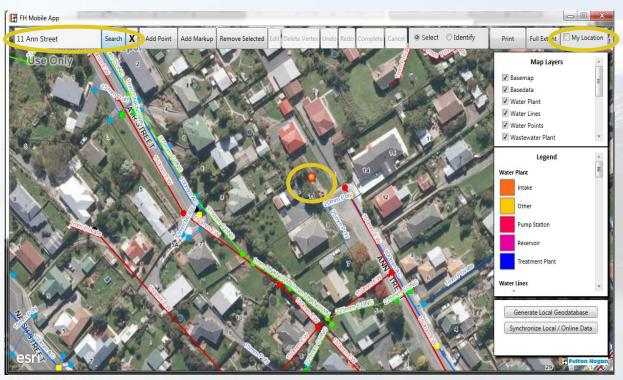


CHRISTCHURCH, NEW ZEALAND 2-6 MAY 2016

Recovery

from disaster



















CHRISTCHURCH, NEW ZEALAND 2-6 MAY 2016

Recovery

from disaster


RUNTIME WORKFLOW

+ Identify













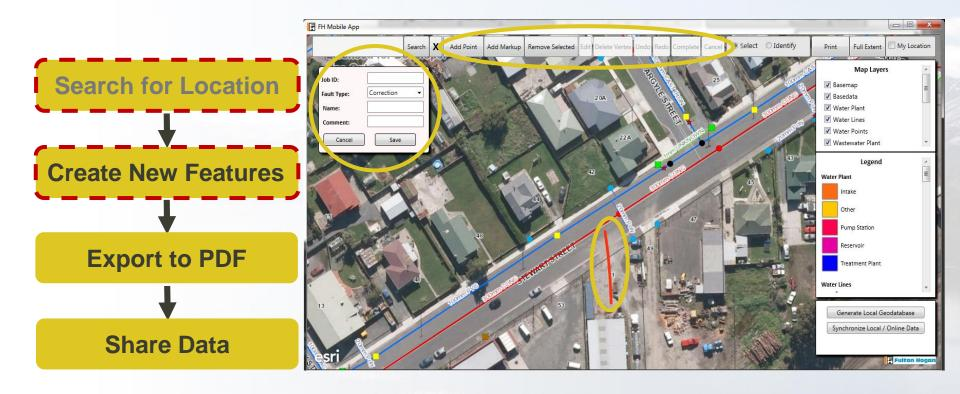




CHRISTCHURCH, NEW ZEALAND 2-6 MAY 2016

Recovery

from disaster















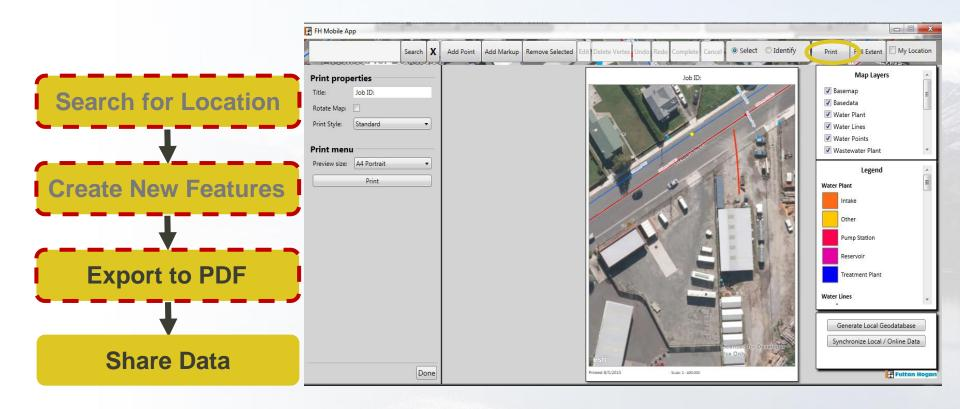


CHRISTCHURCH, NEW ZEALAND 2-6 MAY 2016

Recovery

from disaster

RUNTIME WORKFLOW















Diamond Partner



CHRISTCHURCH, NEW ZEALAND 2-6 MAY 2016

Recovery

from disaster



















CHRISTCHURCH, NEW ZEALAND 2-6 MAY 2016

Recovery

from disaster

RUNTIME WORKFLOW

+ Share/Sync FH Mobile App

















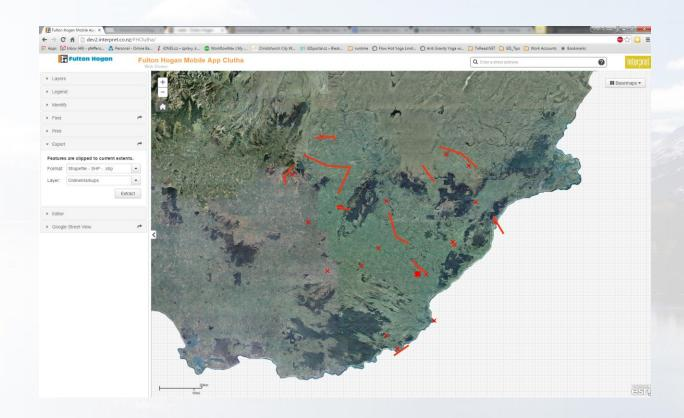
CHRISTCHURCH, NEW ZEALAND 2-6 MAY 2016

Recovery

from disaster

RUNTIME WORKFLOW

+ Share

















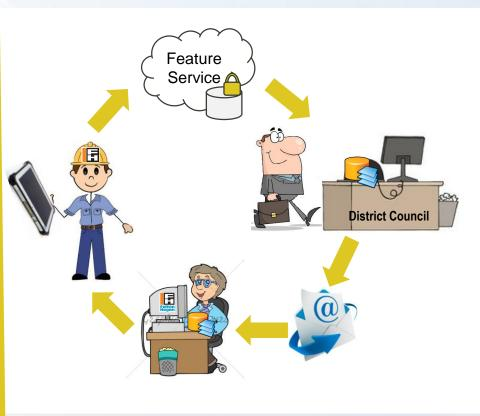
CHRISTCHURCH, NEW ZEALAND 2-6 MAY 2016

Recovery

from disaster


















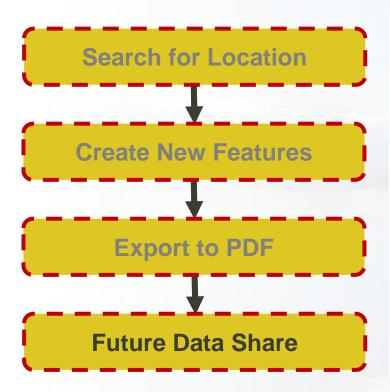




CHRISTCHURCH, NEW ZEALAND 2-6 MAY 2016

Recovery

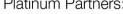
from disaster



















CHRISTCHURCH, NEW ZEALAND 2-6 MAY 2016

Recovery

from disaster

Technology behind

- + Basemaps
 - TPK
- + Basedata
 - MPK
- + Geocoder
 - Composite Locator
- + Operational Data
 - Runtime Geodatabase
- + Editable Data
 - Runtime Geodatabase

















CHRISTCHURCH, NEW ZEALAND 2-6 MAY 2016

Recovery

from disaster

Summary
































CHRISTCHURCH, NEW ZEALAND 2-6 MAY 2016

Recovery

from disaster

ANY QUESTIONS?



JANA PFEFFEROVA

CONSULTANT

T: +64(0)3 367 9075

E: jana.pfefferova@interpret.co.nz











