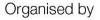


from disaster







Platinum Partners









from disaster

Organised by





Platinum Partners







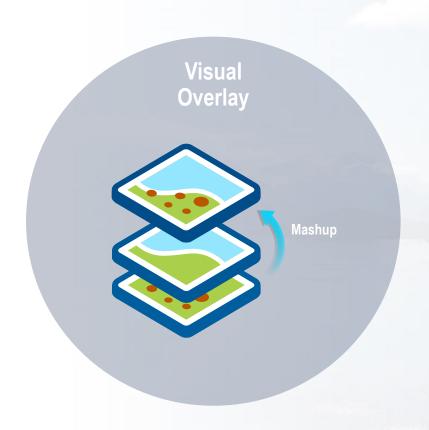


CHRISTCHURCH, NEW ZEALAND 2-6 MAY 2016

Recovery

from disaster

What is GIS? GIS Dynamically Integrates Information



















CHRISTCHURCH, NEW ZEALAND 2-6 MAY 2016

Recovery

from disaster

Combining Information from many different sources

















CHRISTCHURCH, NEW ZEALAND 2-6 MAY 2016

Recovery

from disaster

Applied to Many Different Areas

Location **Enablement**

Discover, use, make, and share maps at work -anywhere, anytime

Constituent **Engagement**

Facilitate and manage communication with stakeholders

Decision Support

Inform execs and management with maps and location intelligence

Field **Mobility**

Get authoritative information into and out of the field

Analytics

Describe, predict, and improve business performance

Location Data **Management**

Collect and organize location data about your assets and resources











Land Information

New Zealand



CHRISTCHURCH, NEW ZEALAND 2-6 MAY 2016

Recovery

from disaster

In Many Different & Emerging Fields

















CHRISTCHURCH, NEW ZEALAND 2-6 MAY 2016

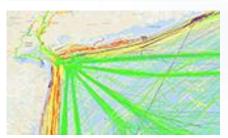
Recovery

from disaster

Recent Developments

Integration of "non-GIS" Data

- Financial
- Big Data
- Social Media





New Areas of Application

- Business
- Smart Cities
- BIM & Indoor





Linking with wider IT

- Sensors & Drones
- WebServices
- Business Systems





Ease of Use and Access

- Focussed Apps
- Apps in your pocket
- 3D Everywhere















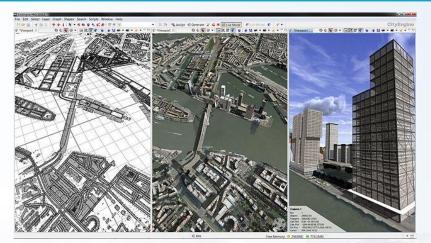





CHRISTCHURCH, NEW ZEALAND 2-6 MAY 2016

Recovery

3D Web for City **Modelling**





















CHRISTCHURCH, NEW ZEALAND 2-6 MAY 2016

Recovery
















CHRISTCHURCH, NEW ZEALAND 2-6 MAY 2016

Recovery

from disaster

3D for **Movies**





















CHRISTCHURCH, NEW ZEALAND 2-6 MAY 2016

Recovery

from disaster

Future Developments?

Digital to Real

- 3D printing
- Self driving cars

More personal Use


- Crowd sourcing vs. privacy
- Consumer use and data

Big and Bigger Data

- Exponential Volume Growth
- Challenge for GIS & Non structured data

Place vs. Space

Removing the barrier between computers and humans



With reference to IDC and M. Goodchild















CHRISTCHURCH, NEW ZEALAND 2-6 MAY 2016

Recovery

Careers

Key Employers

Seek.co.nz

GeoCentric vs GeoEnabled

from disaster

How Do I Get Involved?

Software
Personal Use
NFP
Student

Skills Online Courses University Courses (UG & PG) GIS in Schools

Groups Facebook (Grow GIS & ESP) NZIS SIBA for start-ups

Recognition Young GIS Scholar NZSEA Esri User Group

http://bit.ly/1rsGKx3
















from disaster







Platinum Partners









CHRISTCHURCH, NEW ZEALAND 2-6 MAY 2016

Recovery

from disaster











