FROM THE WISDOM TO THE CHALLENGES OF MODERN WORLD

Role of Surveyors in New Challenges.

By Surv Abiodun A. Awofeko MNIS

WISDOM

Definition:

Can be term as ideas

conceived and used

rightly

Principle of Surveying: Whole to Part Principle



Who is a Surveyor?

He measures the "length and breadth" of a land surface of the earth



MY DEFINITION

A Surveyor is a Geospatial Scientist/Philosopher that acquire Relative Data on Space of the Earth for Development and Monitoring of the Earth



Geospatial?

- Means, the environment, the circumstances, objects or conditions by which a surveyor is surrounded in terms of:
- Globalization
- Demographic changes
- Reducing Poverty
- Energy Supply
- Climate change



GEOS COMPLEMENTARIES

- Geology Science that deals with the dynamic and physical history of the earth in term of material structures, processes with change over time.
- Geophysics Study the earth using gravity, magnetic field and seismic method to find minerals such as Oil, Iron etc
- Geotechnical Engineering term interaction of Structures and the soil

Technology

- Am I still relevant in my "Lenght & Breadth" measurement or the profession is becoming extinct?
- Since hours of work has reduced
- Number of labourers has almost gone
- Computer Automated Draughting (CAD) has sacked my draughtmen
- Am I "Old-schooled"
 - Venier theodolite
 - ❖Gunter's chain
 - Leroy pens are the best



These are not meant for me

- Remote Sensing
- Seismic Survey
- Advanced GIS:- is it applicable especially in my cadastral works?
- Hydrographic Survey
- Cartographic Software/Mobility Tools(Field-to-Finish)
- Field Technologies:- Electronic Theodolite, Digital level, Total Station (Robotic and Scan Station), GNSS/CORS technology, UAV/Drone Technology



HARDWARES

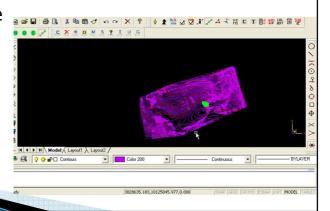
- Am I still a Surveyor without my chains and Vernier theodolite?
 - NTS 372R
 - SOUTH S86T
 - LEICA SCAN STATION C10
 - SCEPTER S10

Just to mention a few



SOFTWARE

- My Leroy pens are better than these
- AutoDesk Software
- Microsurvey Software
- **ESRI Software**



How Do I fall in line

- Rebranding: My practise through skill acquisition, training, conferences (FIG), workshop/seminars and adapting to the tools
- Rebranding My Personality: By partnership and building institution to have different experts in the new technology
- Quality Checks: The principle of whole-topart are still practicable only my output is now quick and faster
- ▶ RUR Principle: READ, UN-READ and RE-READ

CASE STUDY: MICROSURVEY

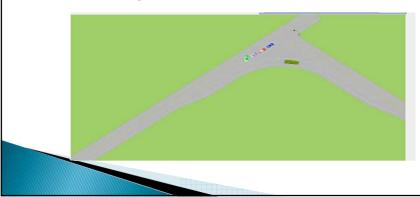
- MicroSurvey CAD 2015
- MicroSurvey Star*Net
- MicroSurvey FieldGenius Seismic Surveyor, Calculator
- MicroSurvey Pointcloud CAD/MicroSurvey CAD
- MicroSurvey Mapscenes/Forensic CAD


MicroSurvey CAD

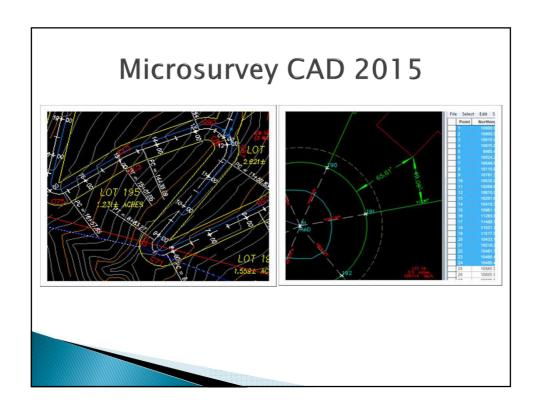
- Read/write AutoCAD (R25 to 2015)
- Auto linetype, hatchfile, shapefile, fontfile compatible
- Right of way design
- Full alpha-numeric point identifier
- Coordinate Transformation (UTM and more)
- Data collector interface (All major brands)
- Traverse Co-ordinate, Closure balancing
- Active drawing technology
- > 3D least square adjustment with blunder detection
- Raster Image Georeferencing
- Surface Modelling
- Field-to-finish layering, symbols placement.

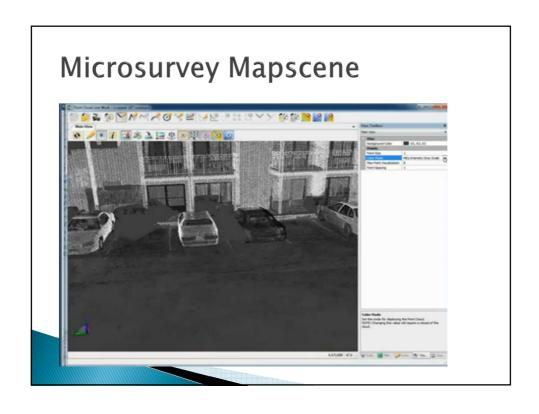
Forensic Mapscene


 For reconstruction of a scene of an accident or crime which helps the court and law enforcement agents to have precise, compelling and irrefutable evidence











CONCLUSION

RUR Principle: <u>Read, Un-Read and Re-Read</u> as to meet up with WISDOM and CHALLENGES of the Modern World

THANK YOU