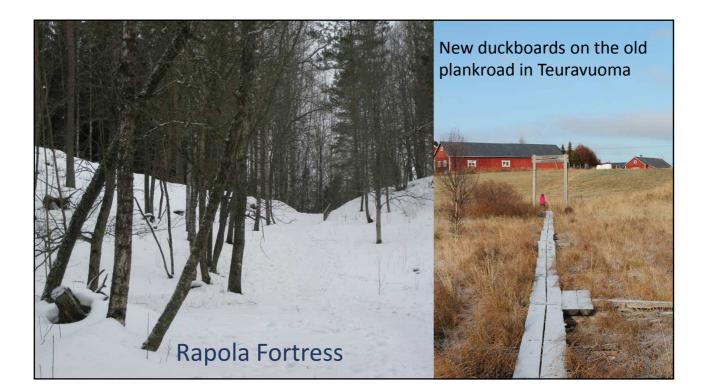



Ancient monuments

- Are protected areas due to the insight they give into the early habitation and history
- Till example they are:
 - Pagan era graves and cemetries
 - Ancient rock paintings and writings
 - Places of worship
 - Ancient homes, workplaces, roads
 - fortresses
- Old boundary marks and measurement places may also be considered antiquities







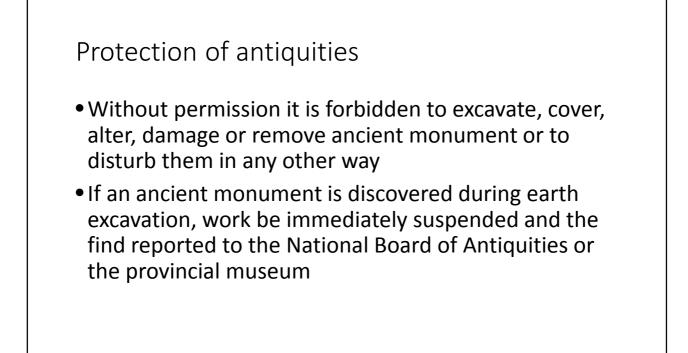







church-tower protected station point of Struves Geodetic Arc In Finland

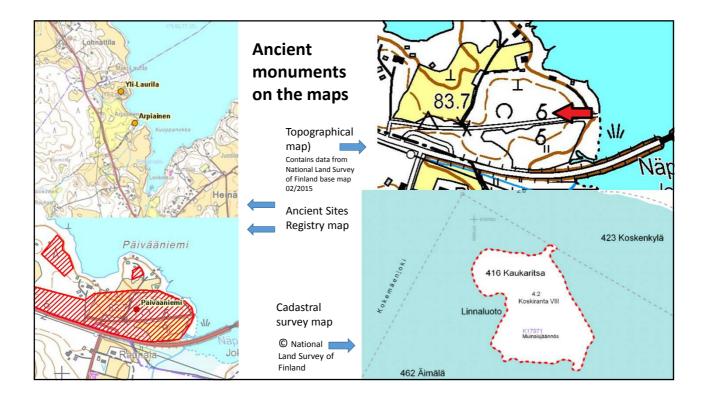
Picture: National Land Survey of





Ancient Sites Registry

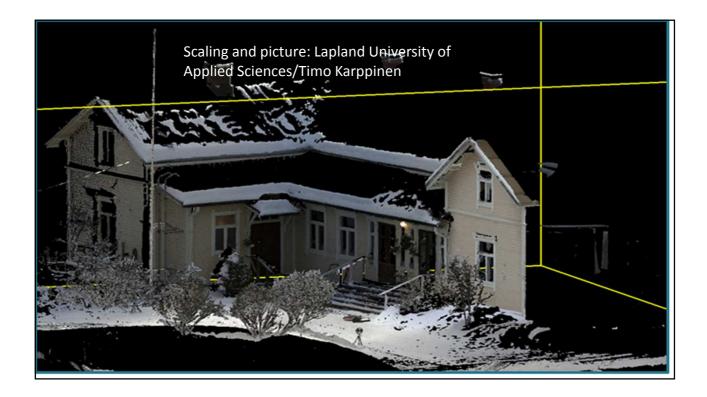
- Contains basic information of ancient monuments in continental Finland
- About 29 000 ancient monuments are registered
- 500-1000 more are registered every year
- Includes location of ancient monuments: point or regional location
- Ancient monuments are marked with points on topographical maps
- Where an ancient monument is in an area pending cadastral survey, the monument and its protective area must be mapped and marked on the survey map



Survey of antiquities

- Many sites require closer examination and survey
- Modern survey technology enables effective survey
- Scanning with unmanned drones and helicopters for preliminary surveys
- Mobile scanning along driving routes
- Multi-beam scanning on underwater sites
- GPS and tacheometry can be used to clearly outlined sites and determine exact coordinates





Threats of ancient monument



- Metal detecting enthusiast
- Lack of resources to research monuments

