






On Reliability of the Annex Map of the 1915 Land Boundary Treaty between Indonesia and Malaysia

Sukanto HADI, Hasanuddin Z. ABIDIN, and Kosasih PRIYATNA

Geodesy Research Group Institute of Technology Bandung, Jl. Ganesha 10, Bandung, Indonesia

FIG Working Week 2015
From the Wisdom of the Ages to the Challenges of the Modern World
Sofia, Bulgaria, 17-21 May 2015



INTRODUCTION

Land boundary demarcation process between Indonesia and Malaysia has lasted nearly 40 years since the signing of the collective agreement between the governments of Indonesia and Malaysia in 1973.

As the legal basis for the boundary demarcation is the London Convention 1891, signed by the Britain and the Netherlands on 28 September 1891 in London.

Land boundary demarcation between Indonesia and Malaysia has not fully resolved yet, although has been started since 1973.

There are still several outstanding boundary problems that have to be resolved, which one of them is the Sinapad and Simantipal Rivers

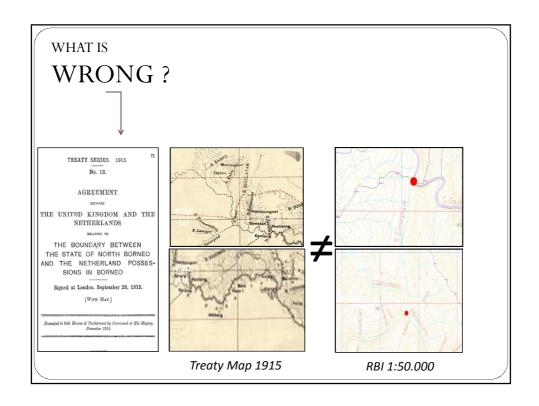
WHAT

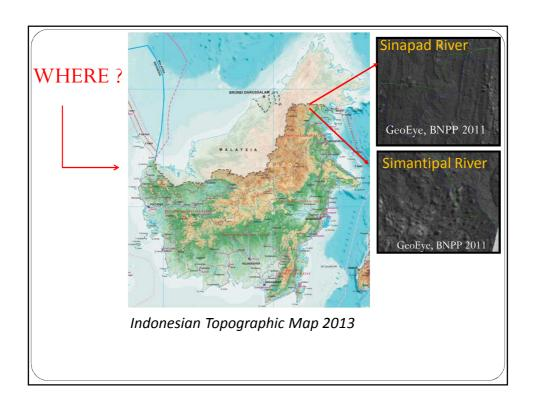
HAPPENED?

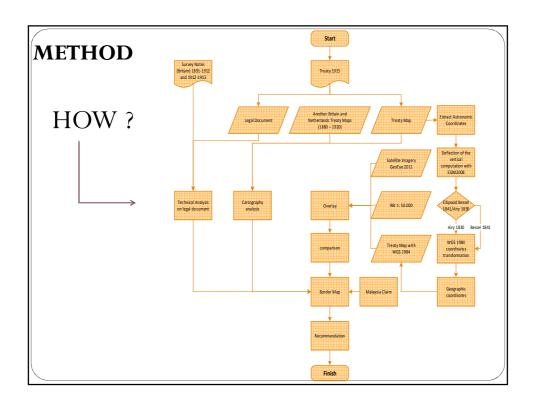
→ Tanjung Datu (Claim the Indonesian), Batu Aum, Nangau Badau, Buan Rivers dan Gunung Raya mountains;

OBP East Sector (East Kalimantan – Sabah) → .

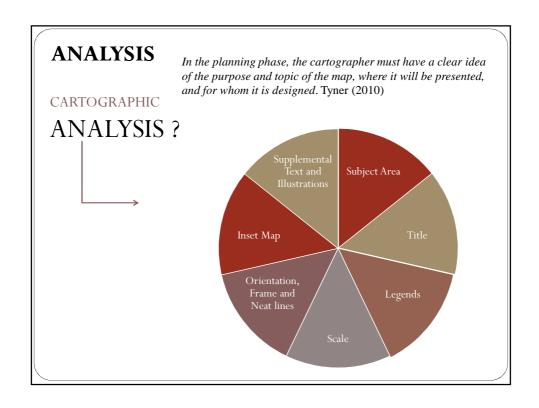
- 1. Problem of Sinapad River,
- 2. Problem of Simantipal River
- 3. Problem of Sebatik Island,
- 4. Non-coincidence problem: Regional Priority II (BC) from the point B2700 s / d B3100,
- 5. Non-coincidence problem: Regional Priority II (CD) from the point C500 s / d C600;




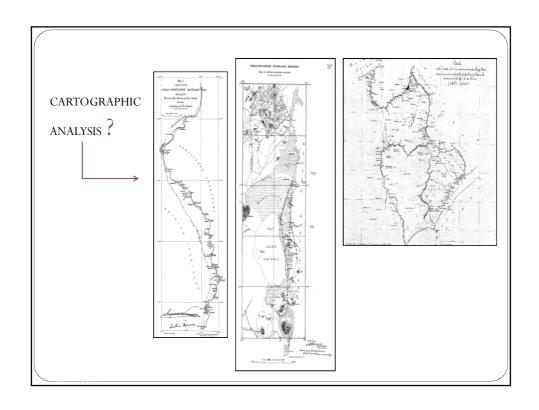




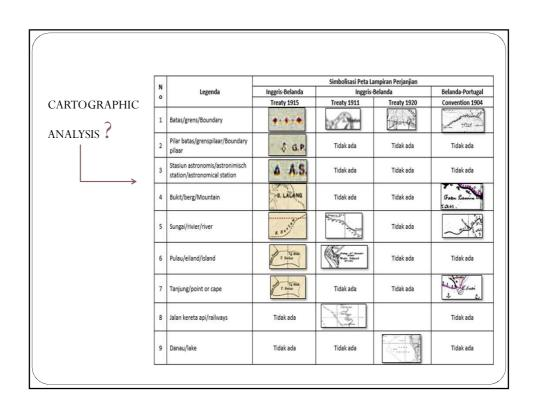


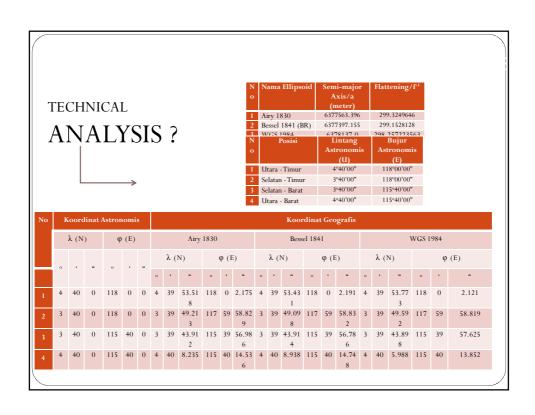





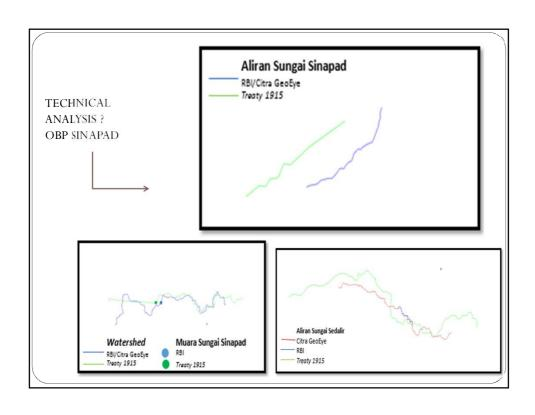


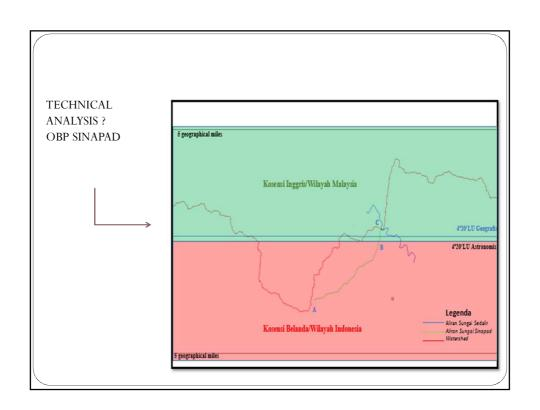
			Peta Lampiran Perjanjian			
CARTOGRAPHIC ANALYSIS ?	No	Unsur Peta	Inggris-Belanda Inggris - I		Portugal Belanda-Portugal	
			Treaty 1915	Treaty 1911	Treaty 1920	Convention 1904
ANALYSIS ?	1	Muka Peta	Ada	Ada	Ada	Ada
	2	Judul	Grensuitzetting	Map of a portion of the Anglo-	Anglo- Portugese (Nyasaland)	Carte de la limite entre leo possessions
			N.O. Borneo,	Portugese Boundary showing the	Boundary, Maps to Illustrate	des ePayo-Bass danslaparlio
			Kaart van Het	Ruo and Shire Rivers and their	agreements concluded in 1911	occidentale et du Portugal dano lo
			Grensgebied	Island between Sankalani and	and 1914 (Inggris)	partie orientale de Pile de Timo
			(Belanda)	Port Herald (Inggris)		(Portugal)
	3	Legenda	Ada	Tidak Ada	Tidak Ada	Ada
	4	Skala	1:500.000	2 Miles to 1 Inch	Ada dalam miles (tidak terbaca)	1:100.000
	5	Orientasi	Tidak Ada	Tidak Ada	Tidak Ada	Tidak Ada
	6	Inset Map	Tidak Ada	Tidak Ada	Tidak Ada	Tidak Ada
	7	Ilustrasi	Ada	Tidak Ada	Tidak Ada	Tidak Ada
	8	Teks Pelengkap	Ada	Tidak Ada	Tidak Ada	Tidak Ada
	9	Garis dan Frame	Ada	Ada	Ada	Ada
	10	Elemen Peta Lainnya	Tanda Tangan Pengesahan	Tanda Tangan Pengesahan	Tanda Tangan Pengesahan	Tanda Tangan Pengesahan

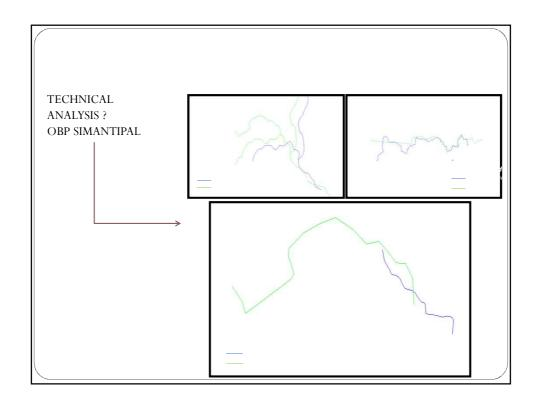


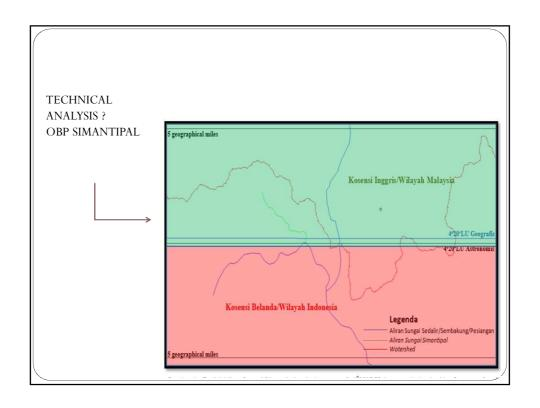












CONCLUSIONS

Based on the assumption is made that the 1915 Treaty Appendix Map an Astronomical maps with reference ellipsoid Bessel in 1841 obtained the following conclusions:

1) A registration method maps the 1915 Treaty attachment assumes that the map coordinates applying Astronomy and refers to the Bessel ellipsoid 1841 is not entirely appropriate.

CONCLUSIONS

- 2) The views of the object pattern shown, Map Appendix 1915 is adequate maps.
- 3) In the Map Appendix Treaty 1915 there are segments not implemented the survey, namely the segment east estuary Sinapad. Therefore accuracy depiction on a map be not accurate enough.

