









## CONFERENCES 26<sup>TH</sup> INTERNATIONAL CARTOGRAPHIC CONFERENCE 25-30 AUGUST 2913, DRESDEN, GERMANY




•3D Cartographic Modeling in Educational Process – prof. Temenoujka Bandrova, UACEG •3D maps - scale, accuracy, level of details - prof. Temenoujka Bandrova, UACEG •Mapping for Crises Management Standards - prof. Temenoujka Bandrova, UACEG •Urban Areas Change Mapping of the Black Sea coastal zone in Bulgaria for the Period 1990 -2006 Based on Remote Sensing Data – Assoc. Prof. Rumyana Vatseva, NIGGG, BAS •Earth Observation Capacity for Environmental Mapping in Bulgaria – Assoc. Prof. Peter Penev, UACEG Thematic Mapping for Disaster Management at Local and Regional Level – eng. Silia Marinova, UACEG

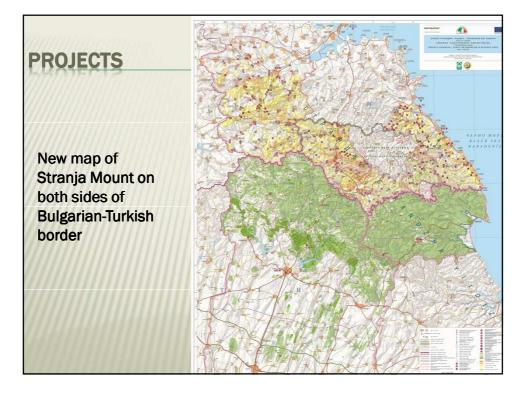






































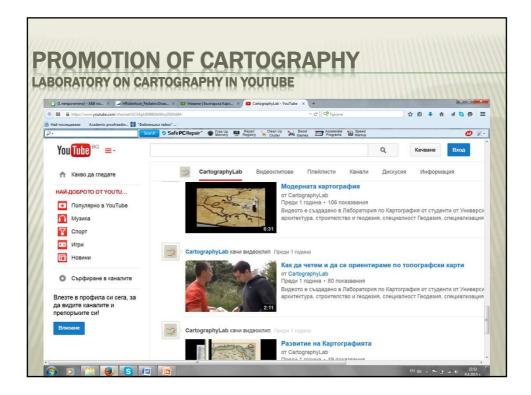
















## <section-header><section-header><section-header><text><text>

