Developing National Geospatial Thematic Information on Land Cover/Land Use: An Implementation of One Map Policy

Nurwadjedi, Suprajaka, Dheny Trie Wahyu Sampurno, Indonesia

Keywords: Thematic Land Cover/Land Use, One Map Policy, integration of Thematic Geospatial Information

ABSTRACT

National Thematic Land Cover/Land Use Geospatial Information of Indonesia have been produced by several Ministries and Institutions more than decades. During the Cabinet Meeting on December 23 2010, the President of Indonesia showed the discrepancy of the land cover maps produced by the Ministry of Forestry and the Minsitry of Environment. The finding of this map dicrepancy gave the spirit to state the importance of One Map Policy. This policy is then strengthened by the Law No. 4/2011 on Geospatial Information. In this Law, BIG is given mandat to implement One Map Policy. As an initial step to implement One Map Policy, in 2013 BIG coordinated the related ministries/agencies to the classification standard of land cover for land cover mapping with the scale of 1: 250.000. This effort resulted the new classfication standard of land cover. Currently, BIG coopertaing with the related Ministries/Agencies are developing one map of national land cover, using the new classfication standard of land cover concerned. The one map of National land cover developed will be used as baseline by stakeholders for any purposes, such as for biomass mapping, food security, national spatial planning, etc.

1. BACKGROUND

Currently, Indonesia has various types of land cover/land uses which are determined by the regional main lands. The numerous typical topographical and morphological features has influenced the land cover/land uses above them. In order to understanding the land cover it is crucial to have better understanding of the earth's fundamental characteristics and process (Giri, 2012). With this various information Indonesia has strategies to develop land cover information concerning the sectorals' purposes.

Land Cover and Land Use is very dynamic and essential for planning, but it is relies on its accuracy and reliable information given (Clawson and Stewart, 1965).

Indonesia has several ministries and institutions producing land cover maps based on their concern. Those are, Ministry of Forestry, Ministry of Environmental, Ministry of Agriculture, Ministry of Public Work, National Land Agency, and Geospatial Information Agency. They have been producing the land cover maps for several years. This map discrepancy makes users of land cover map confused.

The phenomena of the map discrepancy was identified by the Former President of the Republic Indonesia Susilo Bambang Yudoyono (SBY) during the Cabinet Meeting on 23 December 2010. In the Cabinet Meeting President SBY stated that there should be only one map as the national reference. The President statement was formulated as the Presidential Instruction (Inpres No 10/2011). To strengthen this presidential instruction, the Government of Indonesia has ratified the law of Geospatial Information on 21 April 2011.

According to the Law of Geospatial Information, there is a need to integrate thematic geospatial information including land cover maps produced by ministries and agencies, to create an accurate and accountable thematic geospatial information. The Integrating land cover/land use map is an implementation of One Map Policy as main goal of the Law of Geospatial Information.

2. OBJECTIVES

This paper has objectives to show the integration of land cover map as an implementation of one map policy. This presidential issue becomes a governmental policy to show the unity of Indonesian in management of national natural resources. The integration of land cover geospatial information is based on National Land Cover Classification.

3. 2014 NATIONAL LAND COVER CLASSIFICATION

Integrating one map is not an easy task to do. Sectoral concerns must be accounted, such as Ministry of forestry has concerned on the forestry livelihood, and ministry of environmental has a program to increase green environment on regency level. On another issue, National

Indonesia National Standar Land Cover Classification					
2010		2014			
			Natural/Semi-Natural	Forest and Natural/Semi-	
	Cultivated		Vegetation	Natural Vegetation	
374-4-3		Di4 V4-4		Settled Cultivated	
Vegetated	Non-Cultivated	Dominant Vegetation	Cultivated Vegetation	Vegetation	
				Shifted Cultivated	
				Vegetation	
				Natural/Semi-natural Water	
	Open Land		Natural/Semi-Natural Non-	Body	
	Settlement and non		Dominant Vegetation	Natural/Semi-natural Open	
Non-	agriculture	Non-Dominant		Land	
Vagetated		Vegetation		Atrificial Water Body	
	Water Dody		Cultivated Non	Cultivated Open Land and	
	Water Body		Vegetation	emplasement	
				Built Area	

Table 1. Revision of Indonesian Standard Land Cover Classification

Land Agency has a concerned on land status, even though has no relation with land cover, but mostly related to the land uses.

This showed the importance of land cover and land use classification. Governments had collected data especially about land independently and worked without coordination, this may cause duplication data and effort, Anderson (1975). The unparalleled working process showed the necessity for standardization.

To obtain Indonesian National Land Cover, remote sensing data and processing are commonly used by ministries and agencies. These are the outcome from the advance technology and efficient land cover mapping methodology. Landsat imagery has become the main satellite data to obtain land cover information. LAPAN (National Aeronautics and Space Institute) has a duty to serve a national satellite imagery distribution. The methodology and classification are different among the ministries and agencies; the similarity of the methodology is the visual interpretation for land cover classification. The dissimilarity of classifications on land cover has produced one national classification standardized by

Table 2. Matrix of Ministries and Agencies who conducted Land Cover Mapping

	Parameter	Ministry of Forestry	Ministry of Environment	National Land Agency	Ministry of Agriculture	BIG
	Method	Remote Sensing	Remote Sensing	Remote Sensing	Remote Sensing	Remote Sensing
		Field Check	Field Check	Field Check	Field Check	Field Check
	Periode	Yearly	Yearly	Yearly	Once (2010 and 2011)	Random
	Lokasi	National	National	National	National	Priority
			Nauonai			Island
	Focusing	All Classes	All Classes	All Classes	Rice Field	All Classes
	Goal	Deforestation	Indonesian Vegetation Index	Land Status	Rice Field Mapping	Land Cover Mapping
	Number of	23 Classes	15 Classes	12 Classes	4 Classes	20 Classes
	Class	23 Classes	13 Classes	12 Classes	4 Classes	20 Classes
	Scale	1:250.000 1:100.000	1:100.000	1:250.000	1:5.000 and	1:250.000
Iı	Scale	1.250.000	1.100.000	1.250.000	1:10.000	1.250.000

Nurwajedi Nurwajedi, Suprajaka Suprajaka and Tri WS Dheny (Indonesia)

National Standardization Agency. The national classification for land cover had established on 2010. The classification referred to FAO Land Cover/Land Use Classification with ISO 19144-1 for Geographical Information – Classification System.

The new land cover classification has been established in 2014 and it is the abolishment of the late classification in 2010. The structures are still the same with more hierarchical land cover classes. The term of land cover is differ from land use, but it seldom land use classes are called as land covers, for example is paddy field (*sawah*) is a land use, but its nationally recognized as land cover.

The land cover classes are hierarchical according to the map scale, 1:1.000.000; 1:250.000; 1:50.000/1:25.000. These classes is defined by the minimum object recognition on those maps scale compared with satellite imagery spatial resolution with visual interpretation.

4. NATIONAL LAND COVER PRODUCERS




Figure 1. Land Cover Maps by Ministries

Indonesia has several ministries and agencies produce land cover maps. Although they originally named as different names, but they consist as land cover classes. Ministries and agencies who produce them are Geospatial Information Agency, Ministry of Forestry (2014), Ministry of Environment (2014), National Land Agency, and Ministry of Agriculture. These ministries and agencies have different concern on the land cover map, but generally have the same structure of classes.

Ministry of Forestry conducted land cover mapping for deforestation, where Ministry of Environment (before it merged with ministry of Forestry) had a task to improve the vegetation in spatial structure. Ministry of Agriculture have a duty to obtain rice field sustainability information, and National Land Agency is evaluating for land status.

Geospatial Information Agency have a great concept in fulfilling the mandate of one map policy. The sectoral land cover maps is harmonized in one national land cover which is approved by the ministries and agencies. Geospatial Information Agency had managed the synchronizing of the land cover map, especially on the classes and topological features.

5. MAP DISCREPANCY AND ONE MAP POLICY

The Policy of one map as in The Presidential Instruction in 2011 was emerged because there were map discrepancies.

One of the map discrepancy was the land cover map. Because there was different standard lead to the miss count of the total area of forest in Indonesia. The sources of these maps were from Ministry of Environment and Ministry of Forestry.

While the map discrepancy emerged, the discussion was lead to find out the real Forest maps, 2009

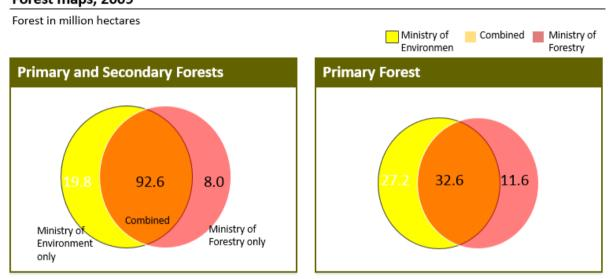


Figure 2. Map Discrepancy show the miscalculate of Forest Cover

issues. There was no similarity of one reference (base map), one standard, One Database, and One Geo-portal.

One reference means one base map. Topographic maps were produced by some ministries/agencies, which have different spatial references. This lead to misapprehend on the geometric accuracy of maps.

One standard in one map policy is included using the same definition, methodology and classification. This standard is to be regulated by Indonesia's National Standard Agency. BIG has one of the technical committee on the geospatial information standard.

One database has important part as one integrated database of spatial and non-spatial information – cross-sectors and cross-levels. The same database and single database can decrease the overlapping and missing information.

One Geo-Portal, one infrastructure of data sharing is the key to eliminate any misdoubt information which produce by stake holders. Any map produced by national and subnational government institution has to be integrated on one geo-portal system for public transparency & participation: Indonesia National Spatial Data Infrastructure (Ina-SDI). The Indonesian Geo-portal: http://tanahair.indonesia.go.id, or http://maps.ina-sdi.or.id.

6. HARMONIZATION LAND COVER MAPS

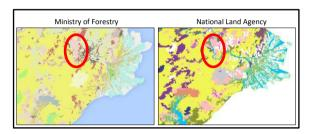


Figure 3. Differences of land cover classes

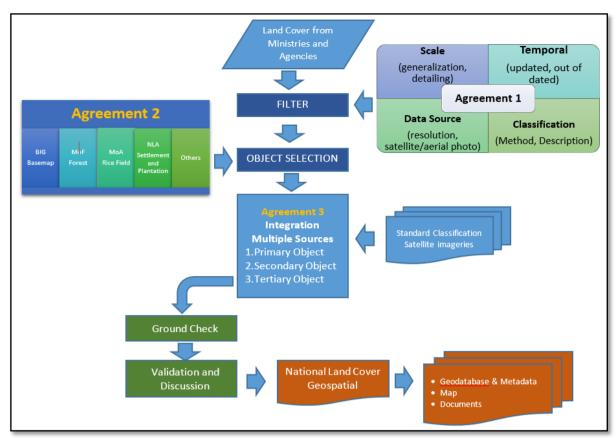


Figure 4. Flow Diagram Integration of National One Map Land Cover

The different concerns of land cover maps on each ministries and agencies has emerged when there was no a standard and regulation on land cover mapping. Otherwise the results of their land cover maps have great different on the national land cover map count on areas.

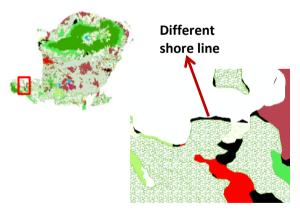


Figure 5. Editing topology for one base map



Figure 6. Discussion among ministries and agencies

The land cover maps show the different classes, undeniably it shows different pattern. They used almost the same sources as satellite imageries with the same recent year, but different technic and human resources creates different result.




Figure 7. Integration and Synchronized Process of Land Cover Maps from Ministry of Forestry (a), Ministry of Environment (b), National Land Agency (c), thru the process (d) and synchronization (e)

Geospatial Information Agency had managed a program to synchronize and harmonized those maps into a single map that refer to one map policy

Several editing topologies performed to create one map with single reference of Indonesian Base Map. The numerous tasks and obstacles found in the process caused by different technic, map scale, and interpretation. These sectoral maps were visually interpreted which may cause the differences.

Table 3. One Map Land Cover Calculation
Data

No	One Map Land Cover	Area (Ha)	%
1	Low Land Forest	30,132,753	15.9
2	High Land Forest	48,310,933	25.6
3	Mangrove Forest	3,054,549	1.62
4	Wetland and Peatland Forest	12,605,493	6.67
5	Plantation Forest	11,500,656	6.08
6	Food Estate	5,038,945	2.66
7	Mixed Food Farm	15,426,784	8.16
8	Bush and Shrubs	20,557,503	10.9
9	Seasonal Dryland Agriculture	17,346,846	9.17
10	Seasonal Wetland Agriculture	8,132,642	4.3
11	Mix Settlement	3,990,688	2.11
12	Built Area non-setttlement	13,045	0.01
13	Open Land	2,810,562	1.49
14	Cultivated Open Land	1,158,119	0.61
15	Savana	2,894,745	1.53
16	Fishpond	918,104	0.49
17	Lake	605,098	0.32
18	Reservoir	32,023	0.02
19	River	1,383,694	0.73
20	Inland Swamp	2,960,854	1.57
21	Coastal Wetland	204,753	0.11
		189,078,789	100

The method used to generate the integration of land cover map is went thru discussions and iteration in harmonization on land cover classification. This hypothetic-inductive discussion method was led by BIG.

6. INDONESIAN NATIONAL LAND COVER MAP

As the result of the integration of land cover maps, the one map land cover was went thru many discussions and editing processions. The goal of one map land cover is the national count for natural resources and spatial planning in national and district level.

The national number for the calculation of area regarding the land cover was published and coincided with the launching of national one map on 22 December 2014. The launching was held by BIG, Ministry of Forestry and Environment, Ministry of Agriculture, Ministry of Agrarian, Ministry of Marine and Fishery, LAPAN, and other stake holders.

This calculation of land cover data was approved by ministries and Agencies, it was also validated by LANDSAT 8 as the verification data



Figure 8. Indonesian National Land Cover Map, 2014

Table 4. One Map Land Cover Classification Compared to Indonesian Standard Classification, and Ministry and Agency's part of Duty

	ONE MAP LAND COVER	INDONESIAN STANDARD LAND COVER	
MINISTRY OR AGENCY	CLASSIFICATION	CLASSIFICATION	
	Primary Dry Land Forest		
	Secondary Dry Land	High land or low land forest (cek evelation)	
	Forest		
	Primary Mangrove Forest		
	Secondary Mangrove	Mangrove Forest	
	Forest		
Ministry of Forestry	Primary Wet Land Forest	Wetland and Peatland Forest	
	Secondary Wet Land		
	Forest		
	Plantation Forest	Plantation Forest	
	Bush and shrubs	Bush and shrubs	
	Dryland Agriculture	Seasonal dry land agriculture	
	Mixed Food Farm	Mixed Food farm (seasonal or annual)	
Ministry of Agriculture and	Rice Field	Seasonal wet land agriculture	
National Land Agency	Kice Fleid		
National Land Agency	fishpond	brackish or salty water pond	
National Land Agency and	Food Estate	Food Estate	
Ministry of Forestry	1 God Estate		
National Land Agency	Settlement/Built Area	Mixed Settlement	
		Built area non-settlement	
BIG	Airport	Built area non-settlement	
BIG	Sea Port	Built area non-settlement	
		rock/sand landscape	
Ministry of Forestry	Open Land	beach sand	
Millish y of Foresh y	Open tuna	mud flats	
		other open land	
National Land Agency and	Mining Area	cultivated open land	
Ministry of Forestry	Milling Area	comvared open idita	
Ministry of Forestry	Savana	savana	
	Lake	Lake	
BIG	River	River	
	Reservoir	Reservoir	
Ministry of Forestry	Swamp	Swamp	

7. FOLLOW-UP PROGRAM ONE MAP POLICY FOR INTEGRATING LAND COVER/LAND USE GEOSPATIAL DATA

One Map Policy as one reference, one standard, one database, and one portal, determined in Indonesian National Standard (SNI). Whereas, Ministries and Agencies have no intention to neglect the standard classification, but they also must fulfill the task given.

Implementation of One Map Policy for Building National Land Cover Map in Indonesia (7485) Nurwajedi Nurwajedi, Suprajaka Suprajaka and Tri WS Dheny (Indonesia)

According to the new standard (2014), the obstacle on national land cover data integration is the mislead terminology of land cover itself, therefore the standard classification has minimize the aspect of classification to the most general aspect, ecology and geospatial aspects. It is not an easy task to minimize sectoral's frictions, especially when it came to their political concerns and projects. Regardless to the argument on them, an agreement had been reached on the approving the national land cover data in 2014.

An Integration of Land Cover/Land Use Map was working in 2014. The several ministries and institutions related to Land Cover/Land Use Map Productions are working together to elaborate an integration method and the data itself.

The point of integrating land cover/land use data is not a scientific technique only but government policies must be accounted. Therefore a harmonization of integration process is important to be remained in every step of this program. The main goal of integrating land cover/land use map is to show the most comprehensive information with the best accuracy to support the national development by creating National Thematic Land Cover/Land Use Geospatial Data.

BIG has task to launch one map land cover every year. It means that BIG must have produce regulation and methodology that are strengthen by regulation which be obeyed by ministries and agency. And for those users will have more accurate and agreement to use the national land cover Data.

In 2014, BIG has construct an agreement with ministries and agency in order to carry out this one map policy. Thing that must be agreed are:

- Project One Map Land Cover is initialized by BIG to synchronize the national land cover data
- Integration of national land cover data is referring to the Indonesian Standard of Land Cover Classification 2014
- One Map Land Cover is dynamic and update annually
- One Map Land Cover data which is approved by Ministries and Agency become Legal National land cover data use for spatial planning and other thematic analyses.
- Ministries and Agency who support this program become a validator.

With one map land cover the development of Republic Indonesia will be organized and the thematic analysis maps derived from can be accountable, such as biomass mapping, food security (food sovereignty), National Spatial Planning, and others.

REFERENCES

- 1. **Antenucci, J., K. Brown, P. Croswell, M. Kevany, & H. Archer**. 1991. Geographic Information Systems: A Guide to the Technology. Chapman and Hall. New York.
- 2. **BIG**, 2013, Land Cover Geo-statistic Indonesia, BIG
- 3. **Chandra P. Giri**, 2012 Brief Overview of Remote Sensing of Land Cover; Remote Sensing of Land Use and Land Cover; CRC Press, 4 p
- 4. **Clawson, Marion, and Stewart, Charles L.**, 1965, Land Use Information. A Critical Survey of U.S. Statistics including possibilities for greater uniformity: Baltimore, Md., The Johns Hopkins Press for Resources for the Future, Inc., 402 p.
- 5. **FAO**. 2000. Land Cover Classification System. Roma: United Nation
- 6. **James R. Anderson, Ernest E. Hardy, John T. Roach and Richard E. Witmer**, 1975, A Land Use and Land Cover Classification System for Use With Remote Sensor Data; Geological Survey Professional Paper 964; Arlington; 2 p
- 7. **Malingreau, Jean-Paul et al**, 1981, A Land Cover/Land Use Classification for Indonesia: The Indonesian Journal of Geography, Faculty of Geography, Gadjah Mada University, Vol. 11
- 8. **National Standard Agency**, 2010, Indonesia National Standard on Land Cover; SNI 7645:2010, Jakarta
- 9. **National Standard Agency**, 2014, Indonesia National Standard on Land Cover, Part 1, small and medium scale; SNI 7645-1:2014, Jakarta
- 10. **Danoedoro, P.** 2014. Remote Sensing Data Utilization for Land System Mapping and Hierarchy Classification; PUSPICS UGM. Yogyakarta.

BIOGRAPHICAL NOTES

Nurwadjedi, born in Malang, 24 April 1959, graduated PhD Degree from Bogor Agricultural University, works as Deputy for Thematic Geospatial Information (Geospatial Information Agency), Indonesia. Expertise in Land Resource Survey

Suprajaka, born in Bantul, 29 September 1964, graduated bachelor in Geomorphology from Gadjah Mada University (1989), graduated master degree in urban and rural planning from Gadjah Mada University (1999), graduated Doctoral Degree in Geography from Gadjah Mada University, works in thematic geospatial information (Geospatial Information Agency) since 1991. Research interests are applied remote sensing and GIS for natural resource analysis, spatial fragmentation analysis, spatial stocktaking analysis. He is also on the editorial boards for Geomantic Journal (Geospatial Information Agency Journal).

Dheny Trie Wahyu Sampurno, M.Eng, born in Bandung, 15 October 1977, graduated double Degree Masters from Gadjah Mada University and Ritsumeikan University, work as mapping and survey analyst for thematic geospatial information (Geospatial Information Agency), active in remote sensing analysis and land cover specialist.

CONTACTS

Deputy of Thematic Geospatial Information

Geospatial Information Agency (BIG) INDONESIA

Jl. Raya Jakarta-Bogor Km 46 Cibinong-Bogor 19611, INDONESIA

Phone/Faks: 021 8790-9587

