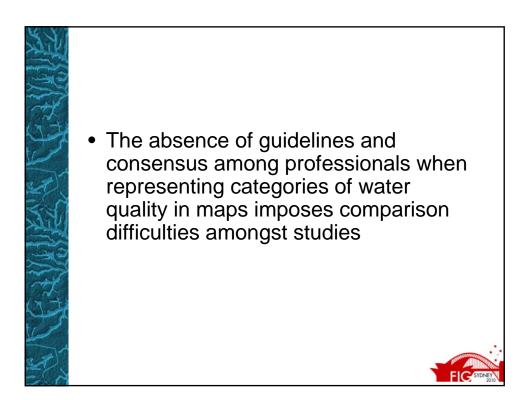
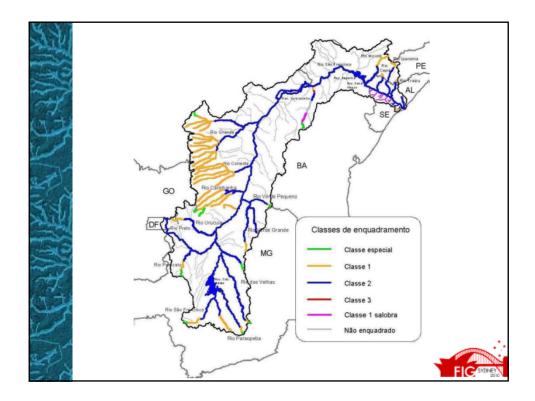
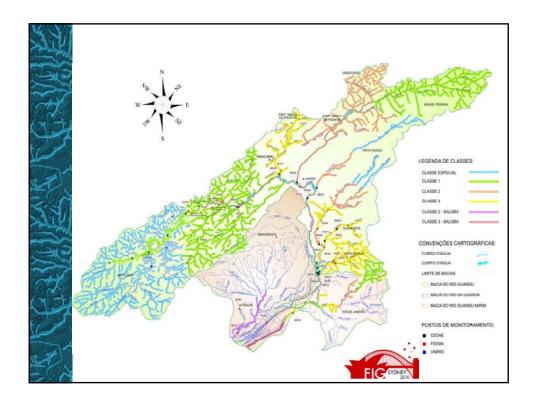


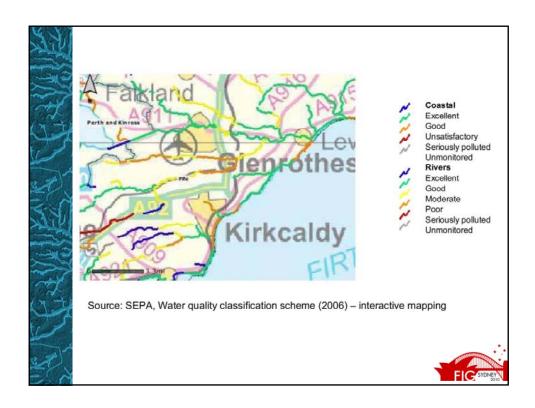


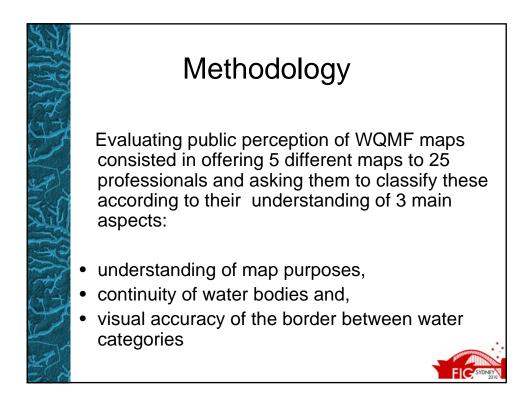
- The water classes (categories) were disciplined by CONAMA resolution number 357 /2005 (CONAMA -Brazilian National Environmental Council).
- These classes mentioned are separated in terms of water quality objectives and environmental goals.
- The water classes represent mainly the water quality aimed for each water body or water body segment.
- There are several water classes established, for continental superficial freshwater there are 5 classes (special, class 1, class 2, class 3 and class 4)
- The cartographic ways of representing these classes, in Brazil, are not yet standardized, what incurs is the use of all sorts of different semiology in maps regarding Water Quality Framework.



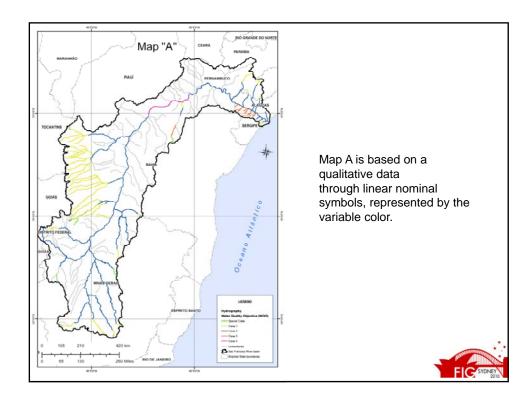


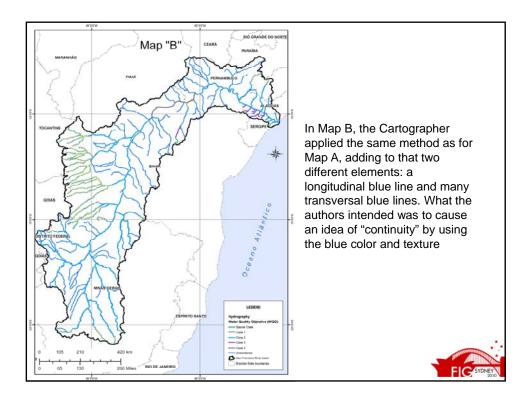


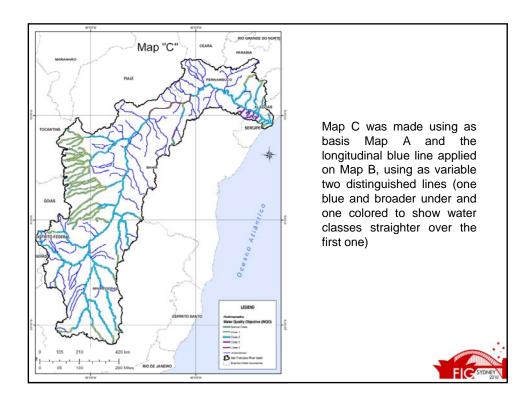


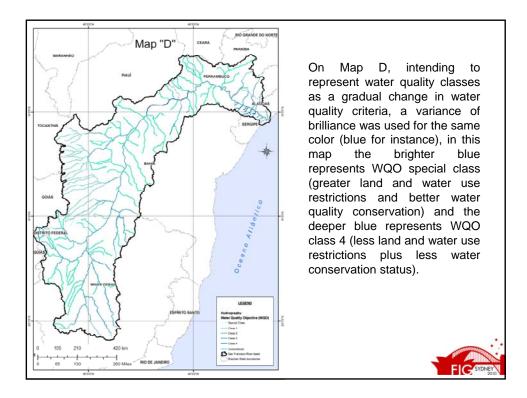


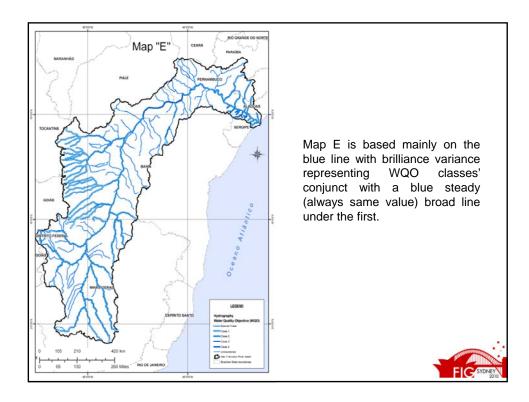












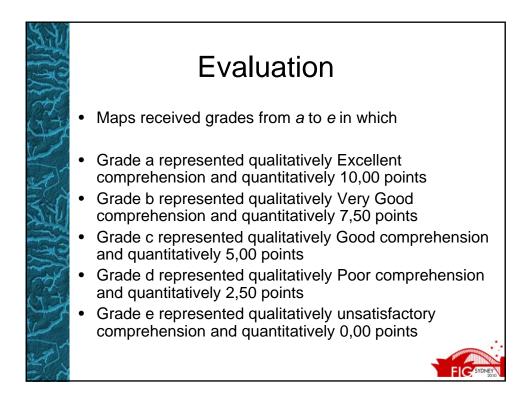


Table 1 – Results of the tests run to perceive the understanding CRITERION	MAP				
	A	B	C	D	E
General Intelligibility	6,2	4,7	5,7	3,4	2,
Continuity of the water body represented	4,9	5,2	6,4	5,3	5,
Visibility of the frontier between Water Quality Objectives	7,5	5,1	6,2	2,6	1,
Average value	6,2	5,0	6,1	3,7	3,
riverage value					3,

