

	Table 1. Surveying/Geomatic/Geodesy and Photogrammetry Engineering Departments in Turkey, 2009						
No	University	Department	City	State			
	Yıldız Teknik University	Dept. of Surveying/Geomatic Engineering	İstanbul	Open-Active			
	Karadeniz Teknik University	Dept. of Surveying/Geomatic Engineering	Trabzon	Open-Activ			
	İstanbul Teknik University	Dept. of Geomatic Engineering	İstanbul	Open-Activ			
	Selçuk University	Dept. of Surveying/Geomatic Engineering	Konya	Open-Activ			
	Zonguldak Karaelmas University	Dept. of Geodesy and Photogrammetry Engineering	Zonguldak	Open-Activ			
	Ondokuzmayıs University	Dept. of Surveying/Geomatic Engineering	Samsun	Open-Activ			
	Afyon Kocatepe University	Dept. of Surveying/Geomatic Engineering	Afyonkarah isar	Open-Activ			
	Erciyes University	Dept. of Surveying/Geomatic Engineering	Kayseri	Open-Activ			
	Kocaeli University	Dept. of Surveying/Geomatic Engineering	Kocaeli	Open-Activ			
)	Gümüşhane University	Dept. of Geodesy and Photogrammetry Engineering	Gümüşhane	Open-Activ			
l	Aksaray University	Dept. of Geodesy and Photogrammetry Engineering	Aksaray	Open-Activ			

	Table 1. Surveying/Geomatic/Geodesy and Photogrammetry Engineering Departments in Turkey (contd)					
	De	partments in Turkey (contu)				
12	Hacettepe University	Dept. of Geodesy and Photogrammetry Engineering	Ankara	Open- Passive		
13	Cumhuriyet University	Dept. of Geodesy and Photogrammetry Engineering	Sivas	Open- Passive		
14	Niğde University	Dept. of Geodesy and Photogrammetry Engineering	Niğde	Open- Passive		
15	Gediz University	Dept. of Geodesy and Photogrammetry Engineering	İzmir	Open- Passive		
16	Okan University	Dept. of Geomatic Engineering	İstanbul	Open- Passive		
17	Harran University	Dept. of Surveying/Geomatic Engineering	Şanlıurfa	Open- Passive		
18	Gaziosmanpaşa University	Dept. of Geodesy and Photogrammetry Engineering	Tokat	Open- Passive		
19	Fırat University	Dept. of Geodesy and Photogrammetry Engineering	Elazığ	Open- Passive		
20	Korkut Ata University	Dept. of Geodesy and Photogrammetry Engineering	Osmaniye	Open- Passive		
21	Çanakkale Onsekiz Mart University	Dept. of Geodesy and Photogrammetry Engineering	Çanakkale	Open- Passive		

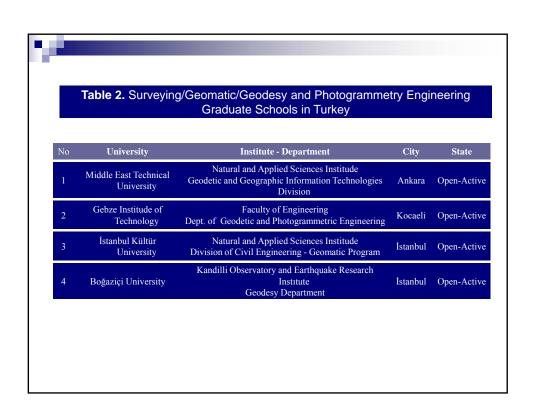
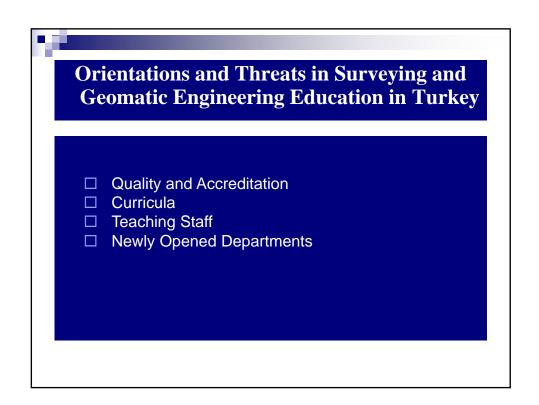
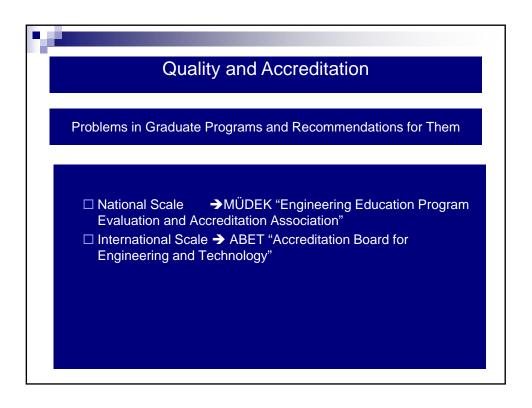
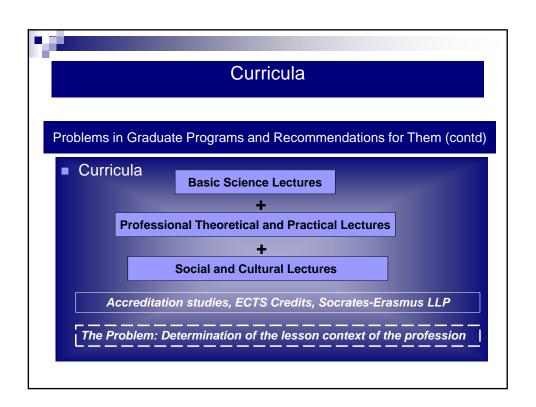


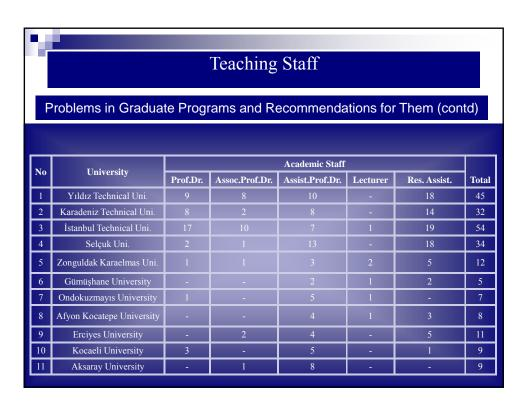
		Table 3. Year 2009 Quotas of Surveying/ Geomatic/ Geodesy and					
	Photogrammetry Engineering Departments in Turkey						
	University	Overall Quota					
No		1.Education	2.Education				
1	Yıldız Technical University	100	100				
2	Karadeniz Technical University	80	80				
3	İstanbul Technical University	70	-				
4	Selçuk University	80	80				
5	Zonguldak Karaelmas University	60	-				
6	Gümüşhane University	40	40				
7	Ondokuzmayıs University	50	50				
8	Afyon Kocatepe University	50	50				
9	Erciyes University	50	50				
10	Kocaeli University	30	-				
11	Aksaray University	40	40				
	Total = 1140	650	490				

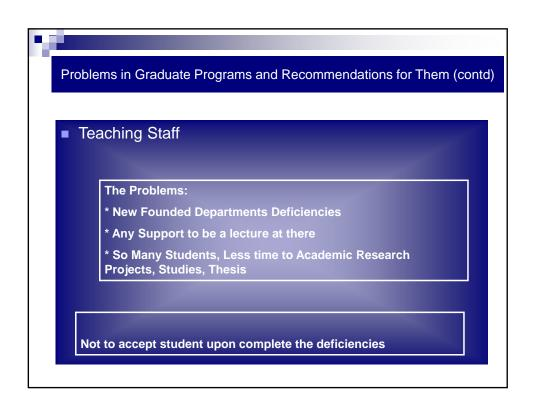


















Conclusion and Recommendations Candidates; * should have a high level cultured * should carry a love for human and nature * should know a foreign language at advance level * should have an advanced knowledge of the current professional software * should know the law related to our profession * should learn the management of the human and knowledge resources, and have management skills * should be well versed/ knowledgeable not only in professional aspects but also in social aspects * must own professional ethic * should specialize in certain issues * should know and follow current professional activities * must detect and evaluate the global strategies * can understand, illustrate the professional problems, and must be able to do cost analysis

