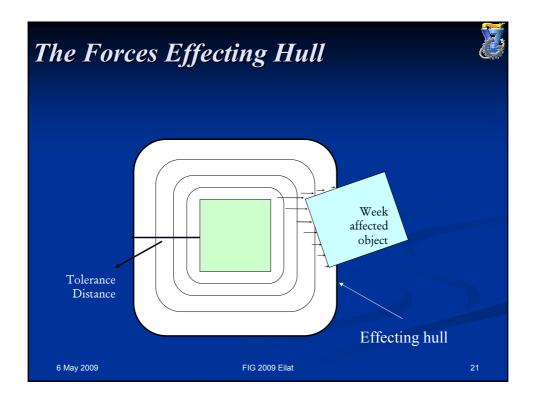
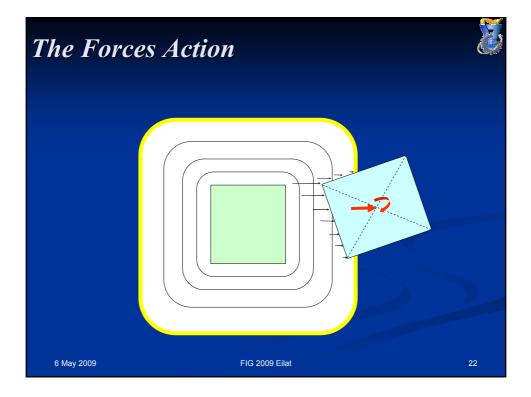


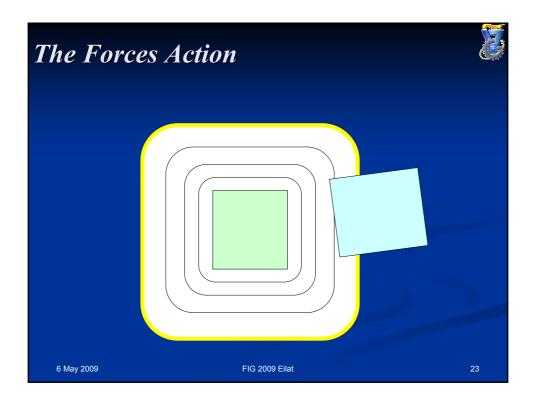


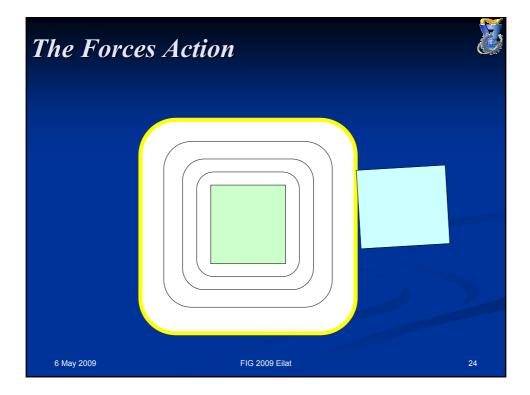
- The affecting hull is composed of a number of shells; each one has its force effects as an inverse function of its distance from the object.
- The scattered forces act on the weak object per distance. The forces act only on the object's part in the tolerance effecting hull.

FIG 2009 Eilat










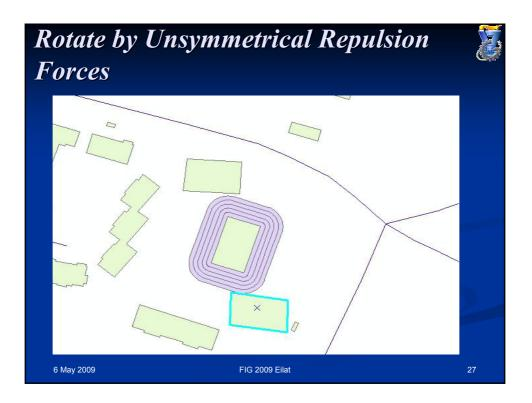


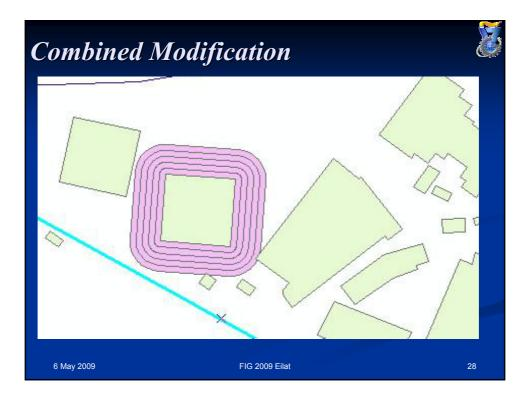
6 May 2009

- Spatial conflict is detected when an object penetrates the other object's "effective hull", that causes the forces between the objects to act and solve the spatial conflict.
- Repulsion forces or attraction forces will act on the weak objects, thus cluster, move or reshape their cartographic symbol.

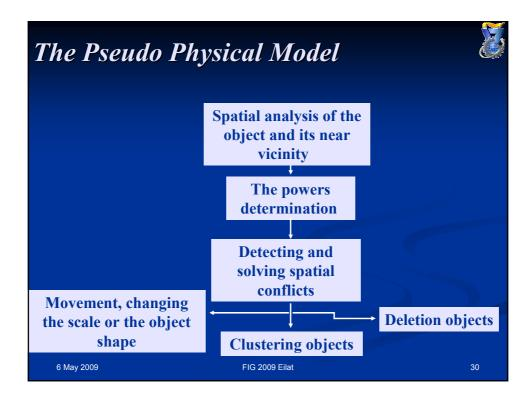
FIG 2009 Eilat

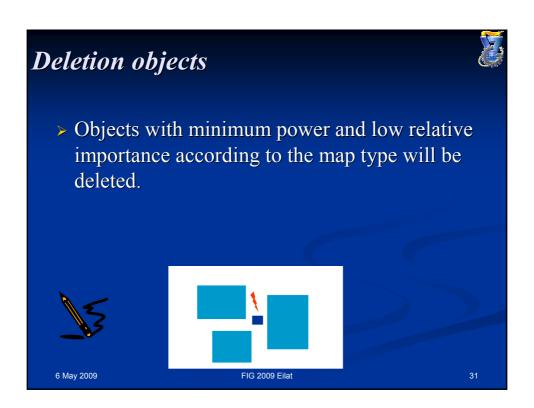


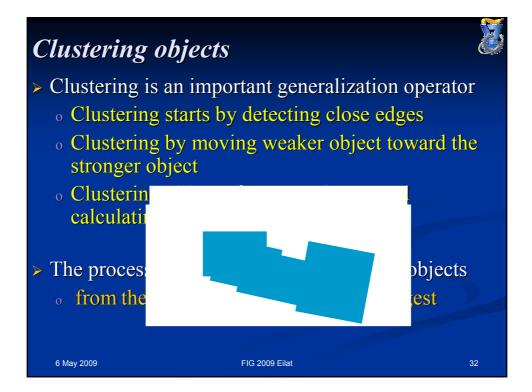


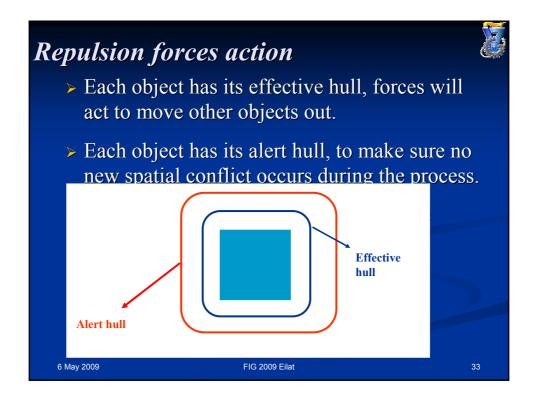


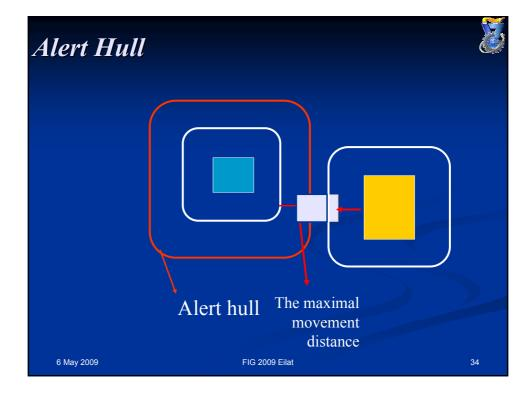


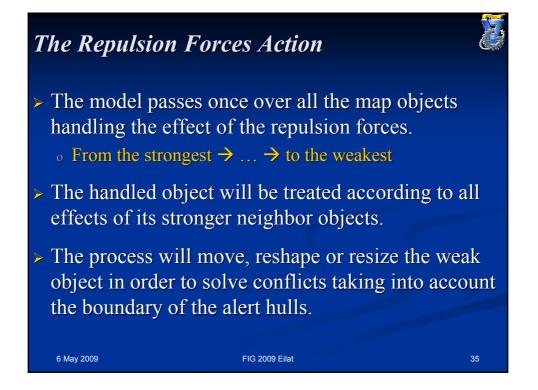


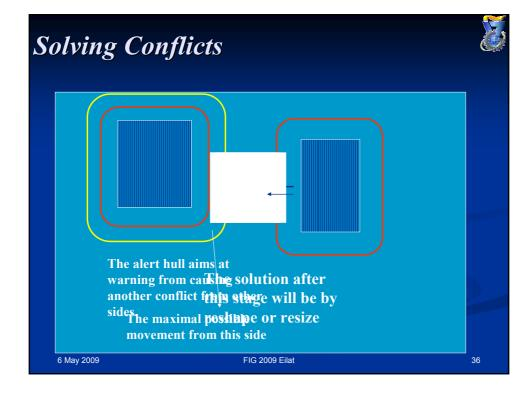


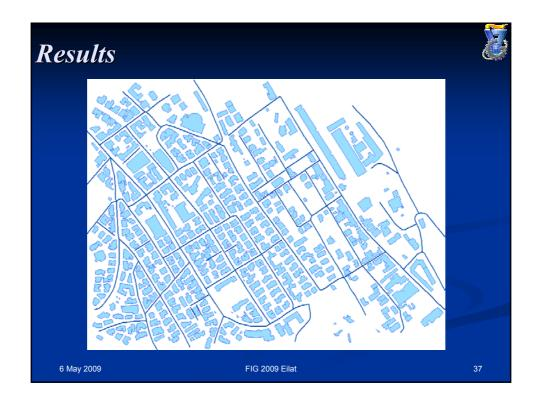







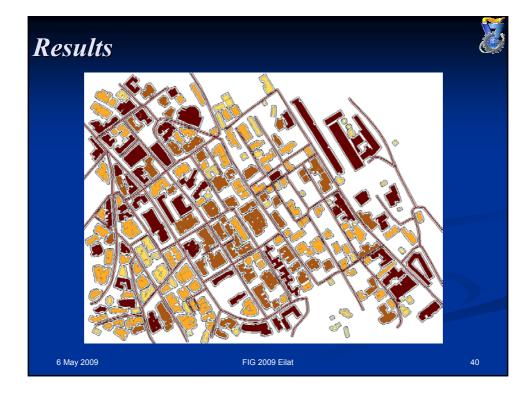


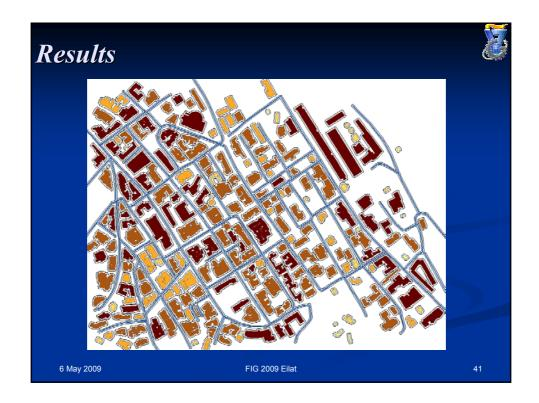

















Summary & Discussion

6 May 2009

- The algorithm examines the generalization process from a new standpoint that views the map as a stage in an electric field.
- The electric field theory enable to describe successfully the behavior of the map objects during the generalization process.
- The suggested model uses spatial data mining to understand the properties of objects and topology in order to determine their behavior.

FIG 2009 Eilat

44

Summary & Discussion

6 May 2009



- The neural network sub model for power determination can be fitted to each user by inputting his own training data.
- The powers highlight the relative importance of the map objects and helps to retain the cartographic constraints.
- The method assures that no new conflict is added during the adjustment process due to "alert hulls".
- The final result of the model is a near real time automated generalization process of digital maps.

FIG 2009 Eilat

