



New evidence of land management in the frame of Common Agricultural Policy of the EU

Needs for standardization

Valentina SAGRIS, Wim DEVOS, Pavel MILENOV and Simon KAY Geoinformation management
Agriculture Unit
Institute for Protection and Security of the Citizen
Joint Research Centre of the European Commission
Ispra, Italy



FIG Working Week, Stockholm, Sweden, 14-19 June 2008

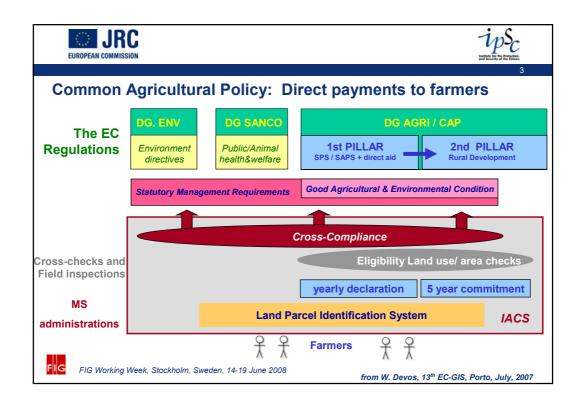


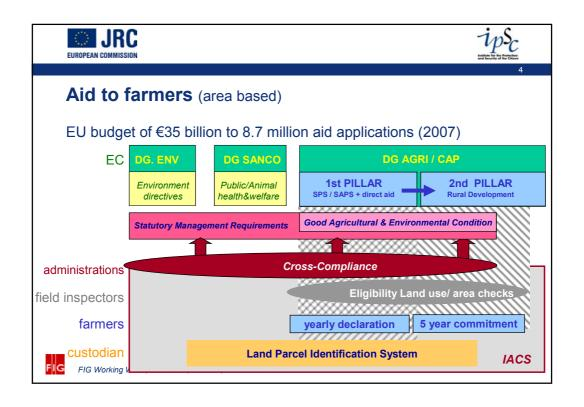



2

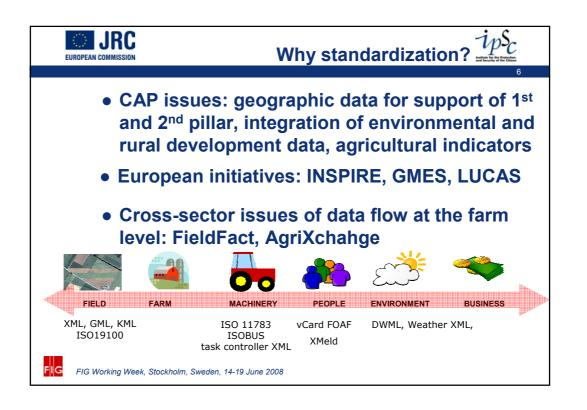
- Background and rational
- Definitions and methodology
 - · Key spatial and non-spatial concepts
- LPIS Core Conceptual Model (LCM)
 - · Model Boundaries
 - · LPIS Data Model
 - · Reference parcel of LPIS
- Conclusions

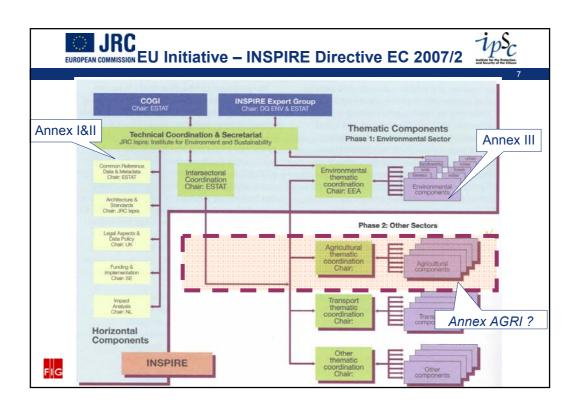














Purpose and Scope



Data interoperability and sharing through harmonisation within a service architecture requires:

- promote tools and international standards (ISO 19100 series, OGC) for creation spatial data infrastructure (SDI),
- introduce the framework of conceptual modelling for thematic data application schemes

In particular, for the IACS-LPIS domain, harmonisation needs:

- 'As-is analysis' inventory and analysE of the European regulatory requirements & National implementations
- develop a generic LPIS Core Model (LCM)
- produce a UML/GML schema and architecture for compliance testing





What is extend of standardisation in LPIS?



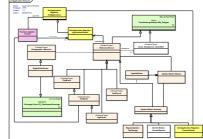
9

OBJECTIVE

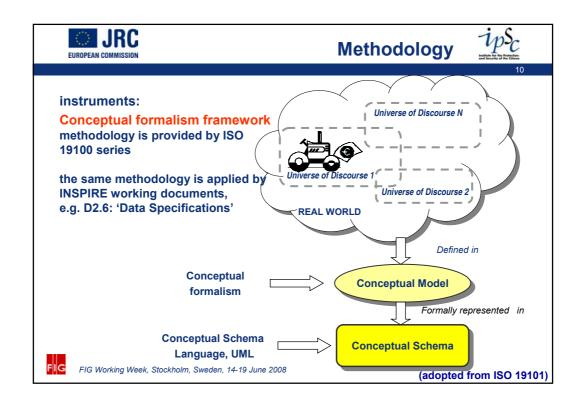
- · Standardization does NOT aim at having a single system running in all MS
- The purpose of standardization consists in identifying and documenting common structures in data and process models

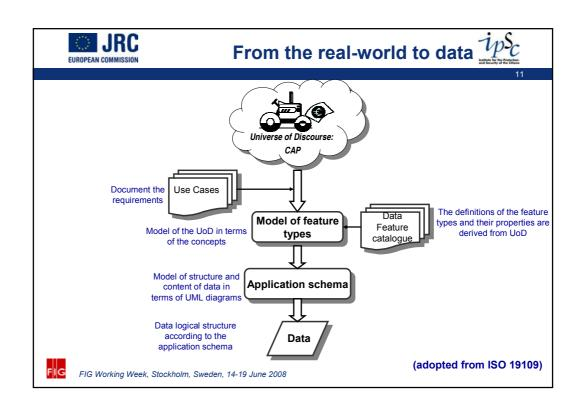
Conceptual Core Model

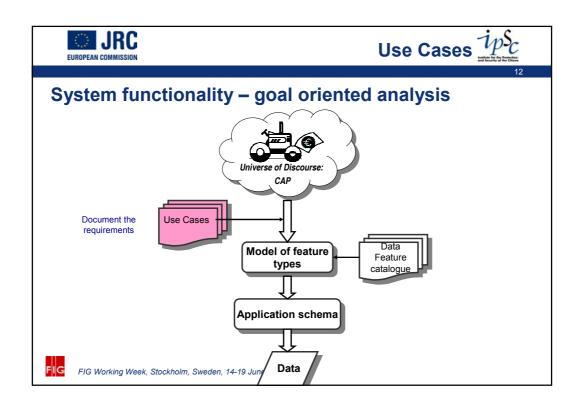
- represents general modelling knowledge that can be reused and permits the translation:
 - →from generic model to national implementation
 - ⇔from one conceptual realm into another.
- domain (national) models used to extract commonalities for the core model,
- domain (national) models will extend the core model according to their own requirements
- to test conformity, individual mapping is needed between each national model and the core model













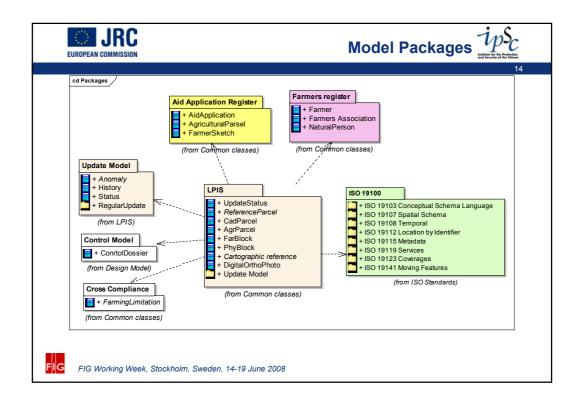
Definition of IACS 1pSc

13

The Regulation (Council Reg (EC) No 1782/2003, Art 17) state that each MS shall set up an Integrated Administration and Control System (IACS) as a tool to manage direct payment support at national level. IACS should be established as (Art.18(1)) 'computerised data base' (read = information system) and containing following components:

- (b) an identification system for agricultural parcels;
- (c) a system for identification of entitlements;
- (d) register for aid applications;
- (e) an integrated control system;
- (f) identification system for farmers.

FIG





Key spatial concepts




15

Commission Regulation (EC) No 796/2004 Art 2

(1a) Agricultural parcel

shall mean a continuous area of land on which a single crop group is cultivated by a single farmer. However, where a separate declaration of the use of an area is required in the context of this Regulation that specific use shall further limit the agricultural parcel;



(26) Reference parcel

shall mean a geographically delimited area retaining a unique identification as registered in the GIS in the Member State's identification system referred to in Article 18 of Regulation (EC) No 1782/2003;

Art 6(1) CR 796/2004

the identification system for agricultural parcels shall operate at **reference parcel** level such as cadastral parcel, or production block which shall ensure unique identification each of reference parcel



FIG

FIG Working Week, Stockholm, Sweden, 14-19 June 2008

from W. Devos, CAPIGI, Dublin, 8-9 April, 2008



Key spatial concepts =



16

Agricultural parcel (AP)

- ➤ Concept of IACS; subject of payment and control
- >Represented in aid application register
- ➤ Related to farmers' register

Reference parcel (RP)

>concept of LPIS for referencing and allocating of AP as well as determining of area:

>core data layer maintained and updated in LPIS

1st step - Modeling Core content

Areas of farming limitation

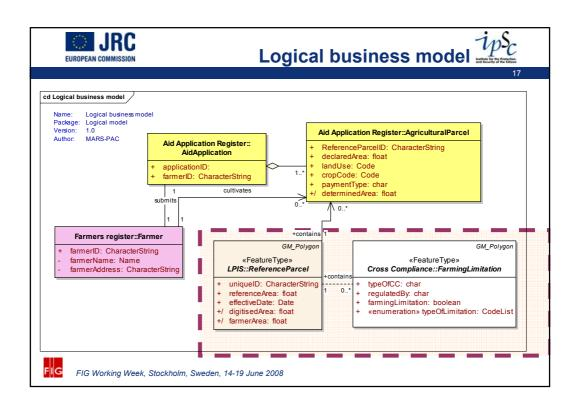
>concepts of SMR's: Environment Directives and Directives on public and animal health

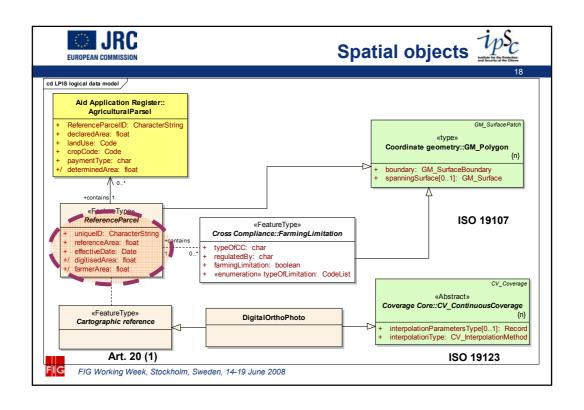
>concepts of good agricultural and environment conditions -GAECs (national measures)


>external data layers from different sources,

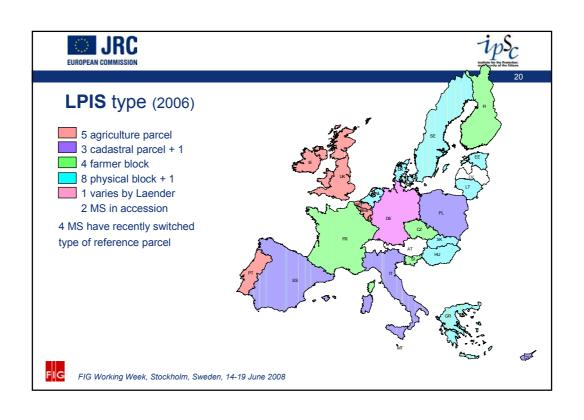
>standardization and harmonization links to INSPIRE directive 2nd modeling step

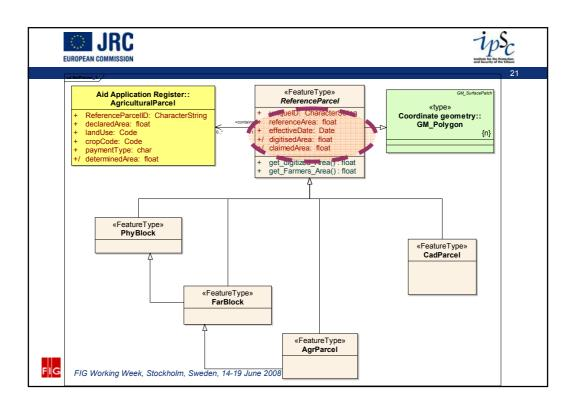














Reference Parcel: mandatory attributes



22

Unique identifier

- ✓ unambiguous geographical identification of agricultural parcels for aid application.
- ✓unique under the national system
- $\checkmark a$ key attribute for connection with other IACS and MS national registers

Reference area

- \checkmark calculation of the aid amount, also referred in the Regulations as 'maximum eligible area' and caps the area of all APs that can be claimed for the RP concerned.
- \checkmark It is an attribute has official status (compare to legal area in cadaster system)
- \checkmark calculated once, at the time when current version of the RP is approved.

Effective date of the parcel

✓ crucial for all bodies working with LPIS register

possible dates are (i) those of the proposal for RP modification made by farmer, LPIS operator or inspector; or (ii) those specified within the time period when it is certain that a change will occur in the future (e.g. changes in use rights, lease contract, activating/transferring of entitlement).

Geometry



