

Ministry of the Environment



Appropriation Directions for 2007


A commission to investigate the necessity to adjust the Swedish legislation in accordance with the INSPIRE directive.

A final report shall be presented to the Ministry of the Environment by the end of October 2007.



Ministry of the Environment

Why regulate?



To guarantee a commonly accepted balance between the needs to protect important interests in society and the user's needs of easy access to the actual information.

- Security
- Vulnerability
- Integrity
- Copyright

To clarify the distribution between rights and duties.

Ministry of the Environment

Ministry of the Environment






Implementation of the Inspire directive in Swedish legislation

- Ministry Publication June 2008
- circulation for comments June August 2008
- proposal to the Council on Legislation January 2009
- Government Bill February 2009
- Parliament Decision April 2009
- come into force 15th May 2009

Ministry of the Environment





Lantmäteriet's role as coordinator

- National responsibility for coordination of basic geographic information and property information (geodata).
- Coordination and support to implementation of EC Directives within the GI sector.









The Geodata Advisory Board

- Lantmäteriet (National Land Survey), chair
- A representative from County administration
- A representative from the Municipalities
- Geological Survey of Sweden
- Swedish Association of Local Authorities and Regions
- Swedish Road Administration
- Swedish Development Council for GI
- Swedish Meteorological and Hydrological Institute
- Swedish Maritime Administration
- Swedish Armed Forces
- Environment Protection Agency







Key principles

- · Based on user-demands
- Flexible and easy adjustment to meet new requirements
- Efficient and cost-effective provision of information
- Co-operation
- Support the development of private sector
- Contribute to e-governance
- International INSPIRE











Influencing factors

- EC-directive INSPIRE
- EC-directive concerning re-use of public information (PSI)
- Other EC-directives and European initiatives
- National investigations
- Development projects
- The government's action plan for e-governance
- User demands













- Co-operation in networks as basis for the infrastructure
- Co-operation between public sector authorities and the private sector
- A common model for co-operation will be developed







Information structure

- The exchange of information should be based on a homogenous, general framework with uniform descriptions of the information and services.
- · A description of the demands that should be placed on datasets for use in a national infrastructure for geodata will be prepared.











Technical infrastructure and Metadata

- A national Geodata portal
- Service oriented architecture and processes
- Communication based on common standards
- National metadata for geodata and services shall be available
- A Swedish profile for the metadata standard ISO 19115









An action programme for R&D and education

- Better national overview and cooperation
- Clarify responsibilities for research
- Create international cooperation
- Stimulate the development of private sector
- Meet the competence needs







