Modern geodetic control in the Czech Republic based on the densification of EUREF network

> Jan Pytel Jan Kostelecky

# 171

### Content

- information about densification of EUREF in the Czech Republic
- · the GPS observation data model
- software background
- www interface



## Densification of EUREF in the Czech Republic

In the Czech Republic there was process called "GPS densification" from 1995 until 2003.

• 174 sites of national GPS reference network DOPNUL represents the national reference frame

• the coordinates of DOPNUL stations were determined by a combined processing based on the data from several national densification capaigns (NULRAD, ...)

• since 1995 this national reference frame has been densified in two parallel ways: "selective maintenance" and "densification"



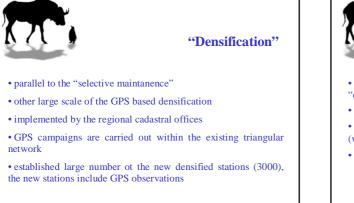
#### "Selective maintenance"

Densification carried out by the Land Survey Office.

based on the national GPS reference network DOPNUL

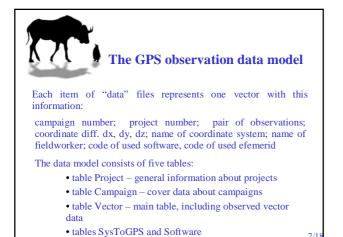
 $\bullet$  the total number of the of GPS stations is 3500 (final density is 1 station per 24 km sq)

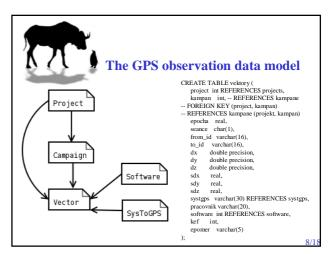
• all stations are identical with the triangulation stations of the national terrestrial triangulation network, their coordinates are available in ETRF89 and in both the official national user system S-JTSK and an improved user system S-JTSK/95




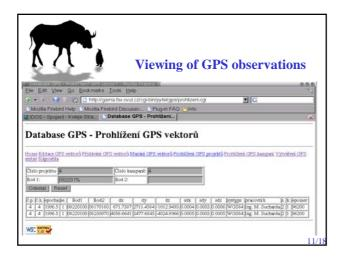


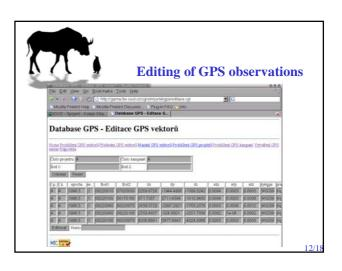
• provision of free access of observations for all users





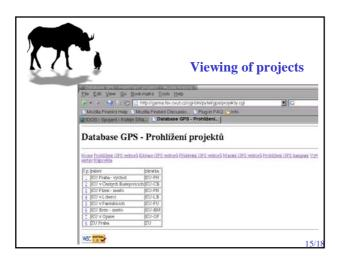


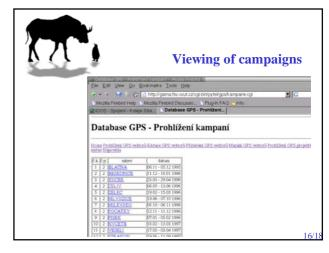




17	ſ	ľ		Ad	ding	g of (	GPS	5 ob	sei	vatio	ns
	Mopila Fe Mopila Fe	(New Seo Boo etied Help IN openi Koleje B	http://gam octila Fanta III. Da	n for court care na Discussio Intabase GPS	Pildaváni	AQ Sinta	9	e (	c		
		en GPS without specific specific					PS provektů t	atz	to banpar	i <u>Votvakeni</u> atz jopates	
	Findat He		\$1. 								13







(71-)		XML input lata format
- Database GHS - Wytymeny sestav - Mo File Edit View Go Bookmarks To	ols Help	
😧 • 💿 - 😪 🏗 🏠 🗋 http://gama		
Mozilla Firebird Help 🕒 Mozilla Firebird	d Discussio 📋 Plug-in FAQ 🍋 Info	
DOS - Spojení - Koleje Stra 🕒 Dat	tabase GPS - Vytváření	
DOG - Spojeni - Koleje Stra. Dat Database GPS - Vytv Ione Prohibed GPS without Editate GPS amplet Migoredia Cisto projekte	tabase GPS - Vytváření   <sup>1</sup> ÁřEní sestav witorů Přidévicí GPS vehorů M solei GPS vehorů ř Čítolo kampaně	Prohilibeni GFS projektů Prohili
IDOS - Spojeni - Koleje Stra. Database GPS - Vytv Database GPS - Vytv dome Perbilleri GPS velterel Editace GPS manual: M goveds Citato projetur Bod 1:	tabase GPS - Vytváření   * <mark>Áření sestav</mark> vettorů Přisléviel GPS vettorů Masiel GPS vettorů f	Prohilžení GPS projektů Prohilž
DOG - Spojeni - Koleje Stra. Dat Database GPS - Vytv Ione Prohibed GPS without Editate GPS amplet Migoredia Cisto projekte	tabase GPS - Vytváření   <sup>1</sup> ÁřEní sestav witorů Přidévicí GPS vehorů M solei GPS vehorů ř Čítolo kampaně	Probilieni GPS projektó Probili

