

The role of UN-GGIM and the Geospatial Societies



1- what is Fig?

It is ...



 a United Nations and World Bank recognized non-governmental organization (NGO)

• covering the whole range of professional fields within the global surveying community, hereunder

Surveying

Cadaster

Mapping

Geodesy

Quantity Surveying

Valuation

Topographic Surveying

Construction Surveying

Engineer Surveying

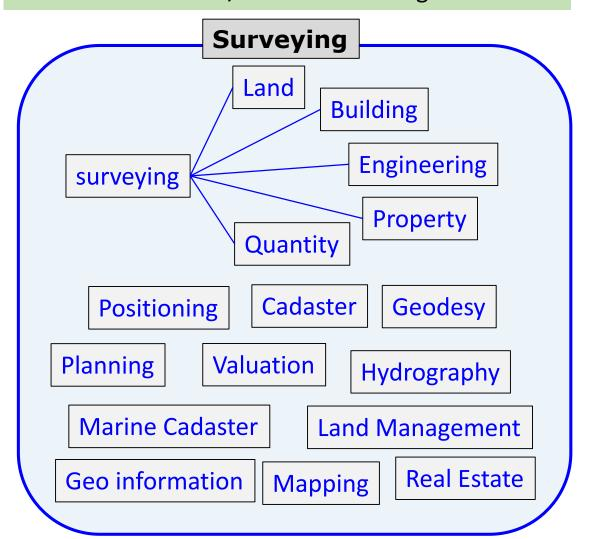
Land Management

Hydrography

Geoinformation

How is Fig using "Surveying"?

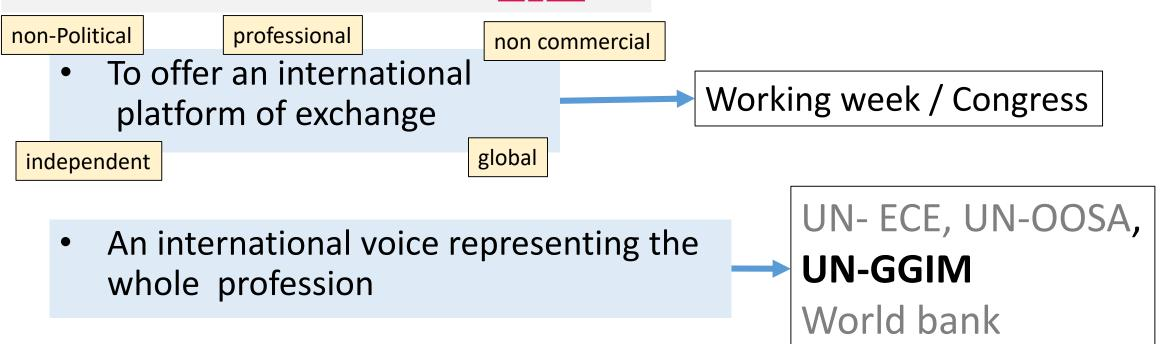
We use SURVEYING / SURVEYOR as a generic term



Commission Structure of FIG

- **1** Professional Standards and Practice
- 2 Professional Education
- **3** Spatial Information Management
- 4 Hydrography
- **5** Positioning + Measurement
- **6** Engineering Surveys
- 7 Cadaster + Land Management
- 8 Spatial Planning + Development
- 9 Valuation + the Management of Real Estate
- **10** Construction Economics + Management

What are the tasks of Fig ?



 To be a living example especially for young and small associations how an organisation representing our profession can be run and organized!

UN-GGIM → The Committee of Experts on Global Geospatial Information Management

is mandated to provide a forum for coordination and dialogue among Member States, and between Member States and relevant international organizations on enhanced cooperation in the field of global geospatial information.

(Annexed to the Economic and Social Council resolution 2011/24 of 27 July 2011)

UN-GGIM / Geospatial societies-2

2011

United Nations
Economic
and Social Council
(ECOSOC)

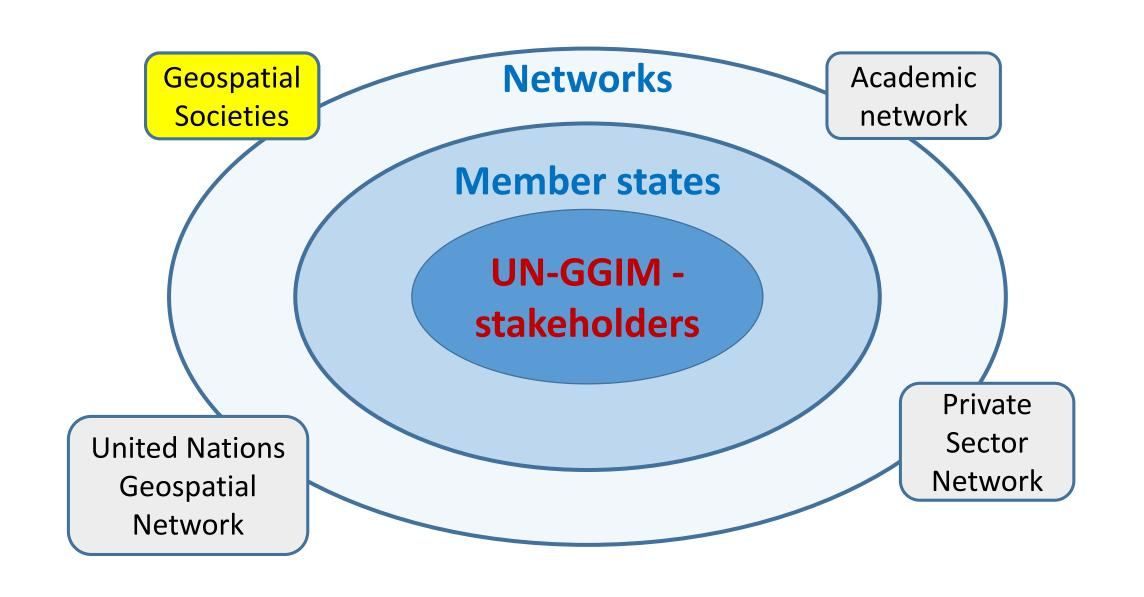


the United Nations Committee of Experts on Global Geospatial Information Management (UN-GGIM)

The idea behind ...

intergovernmental mechanism for making joint decisions and setting directions

the production, availability, and application of geospatial information within national, regional, and global policy frameworks



UN-GGIM - Geospatial Societies (UN-GGIM GS) - is one of the three networks formally recognized by the UN Committee of Experts on Global Geospatial Information Management (UN-GGIM). UN-GGIM GS is a coalition of

2020-2022 Fig is chairing the UN-GGIM - Geospatial Societies

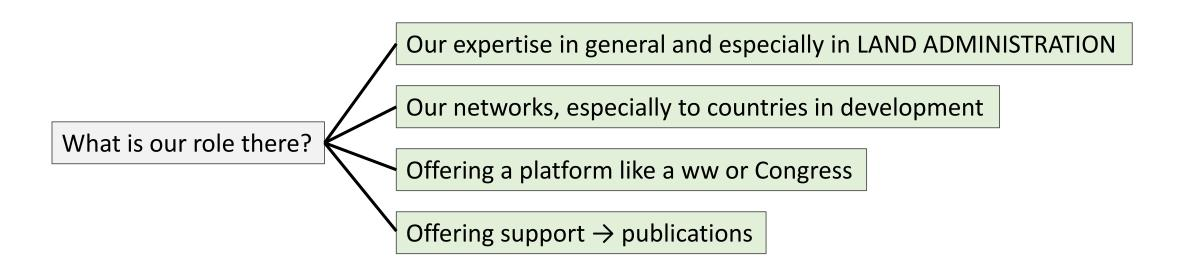
- IEEE Geoscience and Remote Sensing Society (IEEE-GRSS)
- IAG- International Association of Geodesy
- ICA International Cartographic Association
- **FIG** International Federation of Surveyors
- IGU International Geographical Union
- IMIA International Map Industry Association
- ISDE International Society for Digital Earth (ISDE)
- ISPRS International Society of Photogrammetry and Remote Sensing



UN-GGIM / Geospatial societies-3

The stakeholders of **UN-GGIM** are the representatives of the members states

In addition, recognized NGOs like FIG are invited to participate!



UN-GGIM / Geospatial societies-4

Current activities

UN-Center of Excellence for Geodesy in Bonn (Germany)

UN-Center of Excellence for Geoinformation in Deqing (Province Zheijang, China)

IGIF = Integrated Geospatial Information Framework



implementation on country level





Thank you very much for your attention