



New Zealand's CORS Network

The operation, management and the role of New Zealand's CORS Network

Paula Gentle | Senior Geodesist | Land Information New Zealand

Overview



- Introduction to the LINZ PositioNZ Network
 - Purpose
 - Operation
 - Construction
 - Equipment
- Products and Services



- PositioNZ RINEX archive, real time network and post processing service
- Uses and users of the network





Monitoring the New Zealand Geodetic Datum 2000 (NZGD2000)

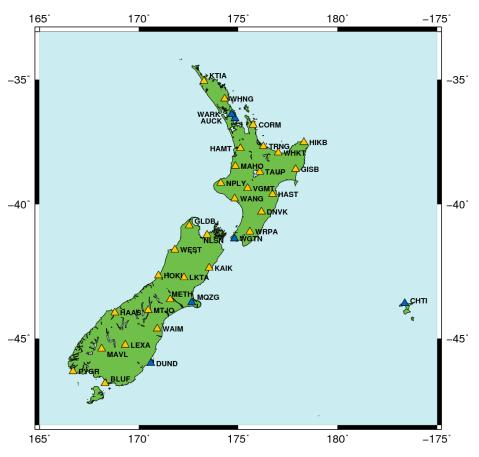
Updating the national deformation model

Recovery of spatial system following natural disaster (earthquake)

Maintaining New Zealand's relationship to the International Terrestrial Reference Frame (ITRF)

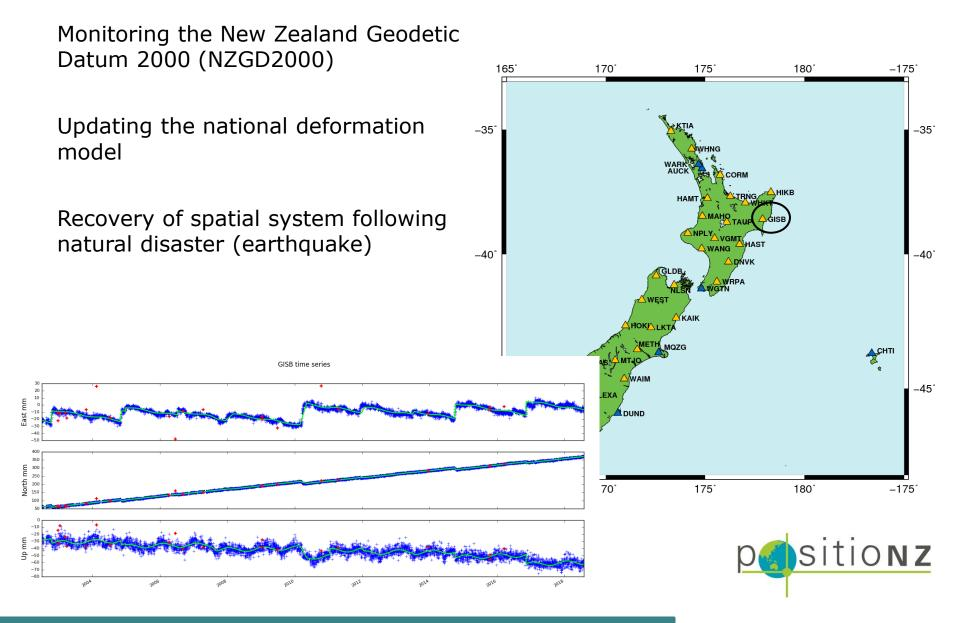
Providing data to the International GNSS Service (IGS)

Fundamental control for all other geodetic marks in New Zealand

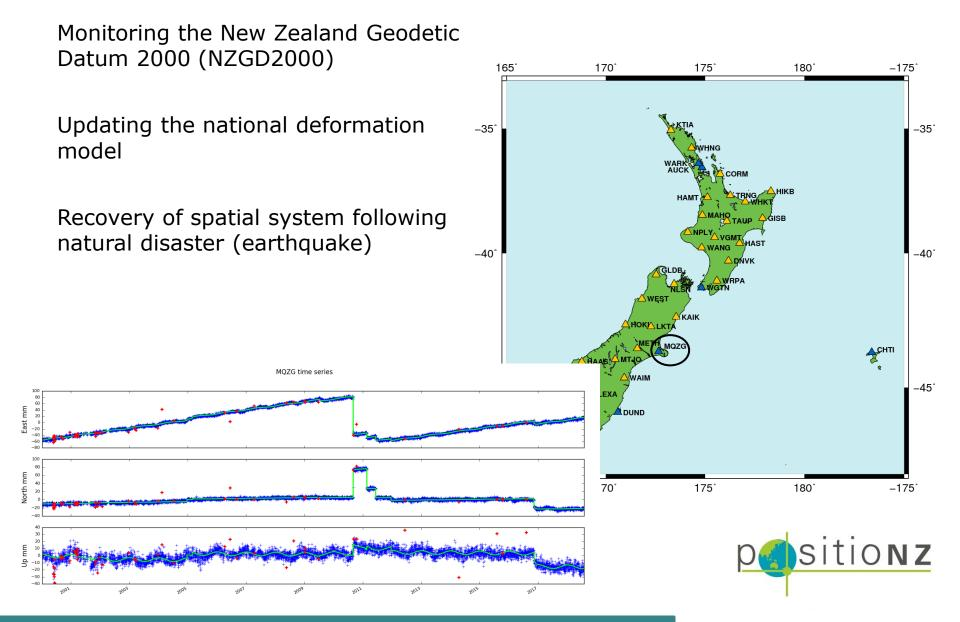




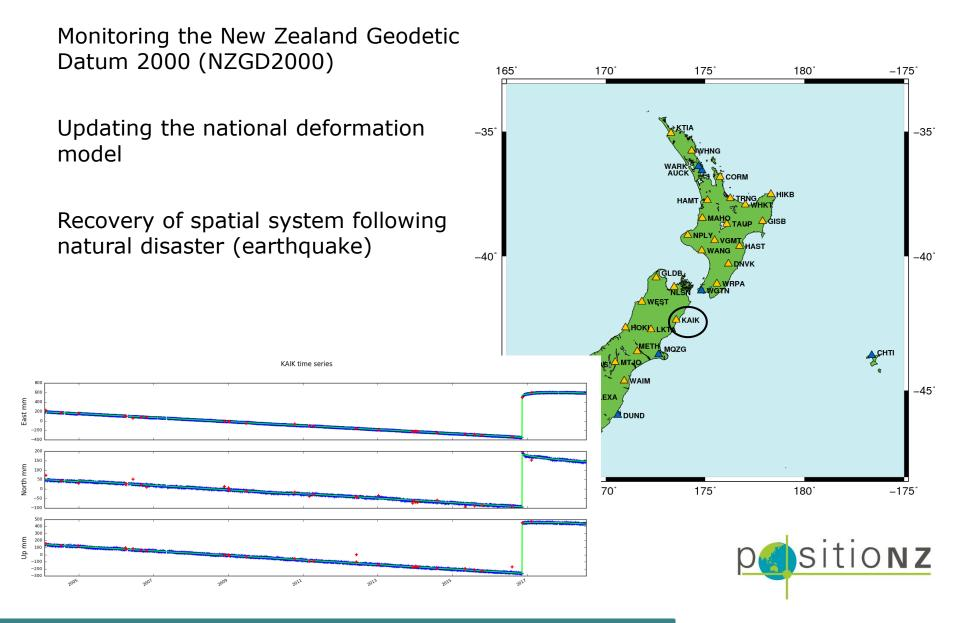














Monitoring the New Zealand Geodetic Datum 2000 (NZGD2000)


Updating the national deformation model

Recovery of spatial system following natural disaster (earthquake)

Maintaining New Zealand's relationship to the International Terrestrial Reference Frame (ITRF)

Providing data to the International GNSS Service (IGS)

Fundamental control for all other geodetic marks in New Zealand







Monitoring the New Zealand Geodetic Datum 2000 (NZGD2000)

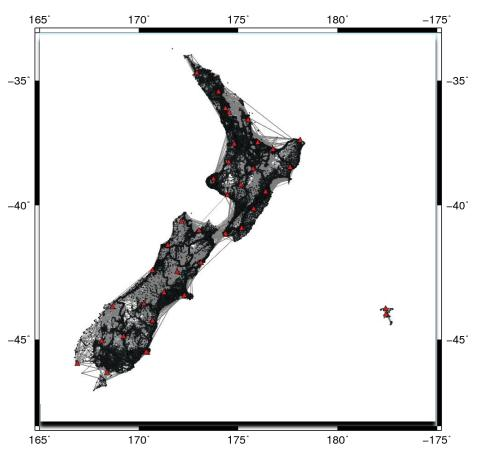
Updating the national deformation model

Recovery of spatial system following natural disaster (earthquake)

Maintaining New Zealand's relationship to the International Terrestrial Reference Frame (ITRF)

Providing data to the International GNSS Service (IGS)

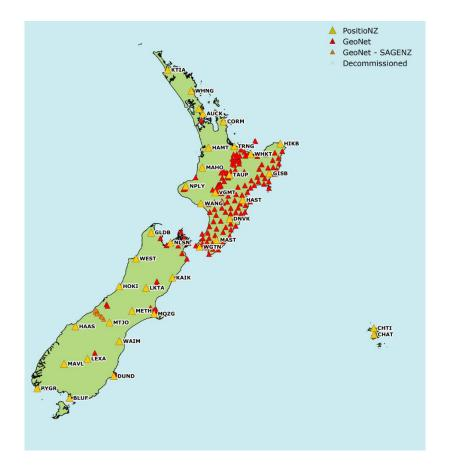
Fundamental control for all other geodetic marks in New Zealand





Operation of the Network





Land Information New Zealand Toitū te whenua







Operation of the Network



Specification for Continuously Operating Reference Stations



Specification can be made available on request

Construction of the Network





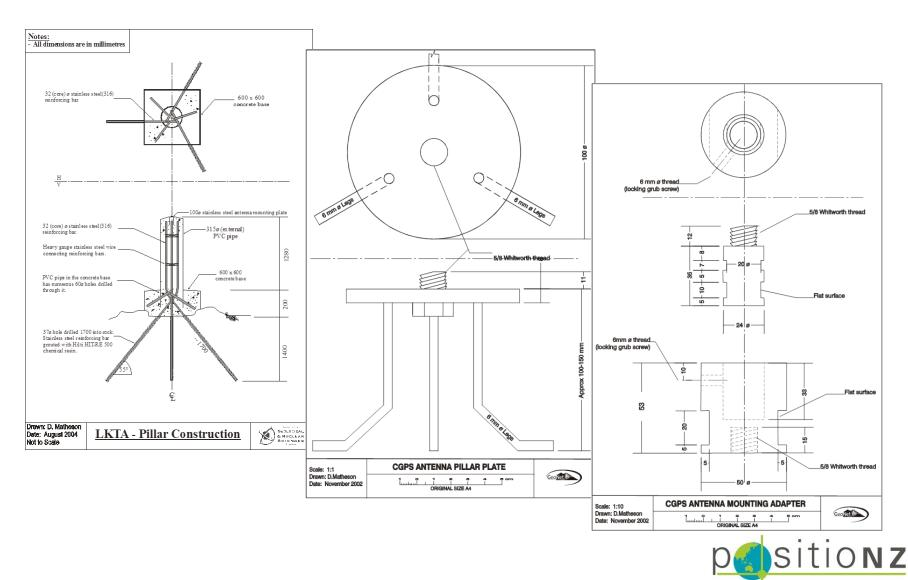
Pillar monument: TAUP - Taupo Airport

Braced monument: WRPA - Wairarapa



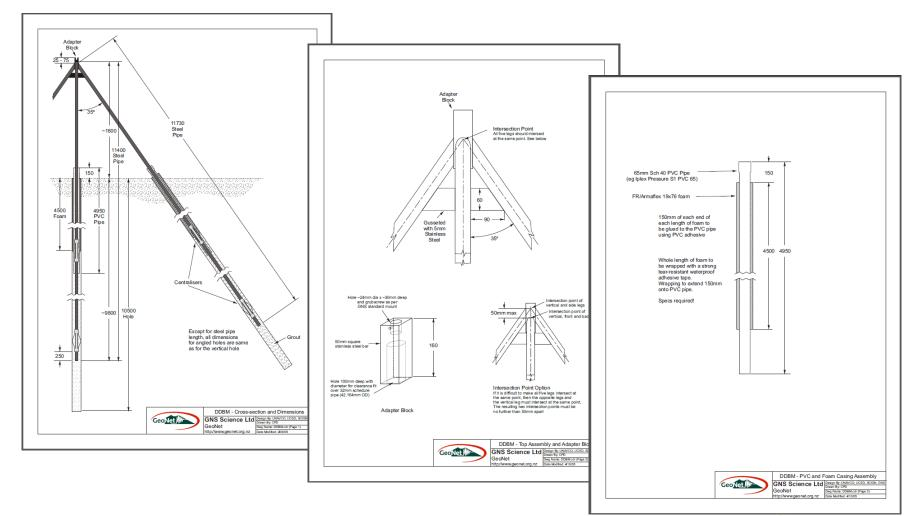
Construction of the Network Pillar monument





Construction of the Network Deep-drill braced monument







Great resource from UNAVCO

http://kb.unavco.org/kb/article/unavco-resources-gnss-station-monumentation-104.html

GNSS equipment



• Current GNSS equipment used by the Network

- Trimble NetR9
- Trimble Zephyr Geodetic 2
- (No longer available)





Equipment will be replaced – GNS Science with assistance from LINZ are currently reviewing proposals from potential suppliers



Auxiliary equipment



• Power



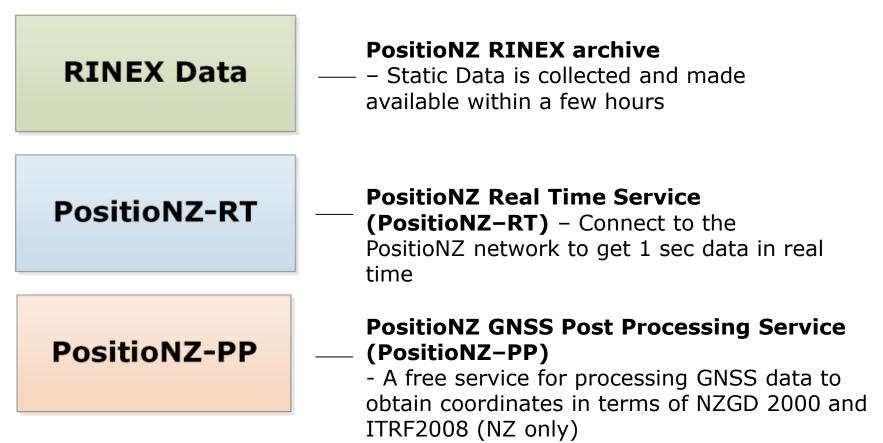




PositioNZ Products and Services



LINZ offers three Products and Services to customers





PositioNZ Products and Services



RINEX Data

Observation Period	24 hr	1 hr	15 min	1 hr
RINEX Version:	2.11	2.11	2.11	3.02
Frequency/Epoch:	30 sec	30 sec	1 sec	30 sec
Availability from end of observation period (95% of the time)	24 hrs	2 hrs	15 min	24 hrs
Available for		6 months	2 months	
Stations	All Stations	All Stations	Streaming stations only	All stations
Constellations	GPS/GLONASS	GPS/GLONASS	GPS/GLONASS	All available constellations

Downloadable from LINZ website

Available on request







PositioNZ Real Time Service PositioNZ-RT

- PositioNZ-RT provides GNSS data in an open format designed to be streamed via the internet in real time
- 1 second streaming data available from the network
- Now streaming multi-gnss (RTCM 3.2)
- Is available at no cost to users
- User registration required to access real time data
- Used by commercial services <u>http://www.linz.govt.nz/positionz-rt</u>







PositioNZ Post Processing Service PositioNZ-PP

PositioNZ-PP is a free automated service that processes GNSS data to obtain local and international coordinates.

- Provides accurate positioning information from PositioNZ Network
- Users upload GNSS RINEX files collected at survey marks that require coordinates
- Users do not need specialised GNSS processing software
- Results produce coordinates in terms of NZGD2000, meridional circuit, vertical datum NZVD2016 and ITRF2008
- Results also provided in SINEX
- Results sent via email to the user
- Currently only available in NZ

http://www.linz.govt.nz/positionz-pp







- PositioNZ network is operated in partnership with GNS Science and requirements given by our specification document
- The network has many purposes including monitoring New Zealand's national datum, maintaining a connect to the International Terrestrial Reference Frame and to aid in spatial recovery following a natural disaster
- The network is the basis for a number of products and services LINZ provides for free to survey and wider communities







67 79

Questions?