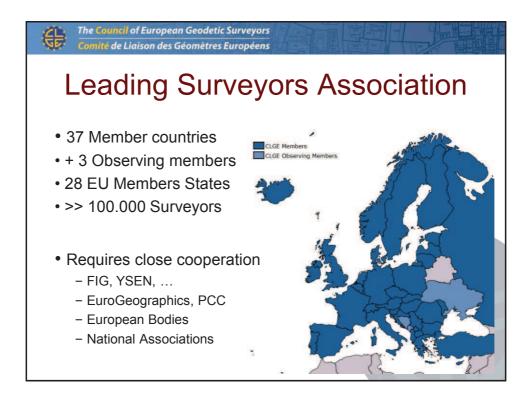


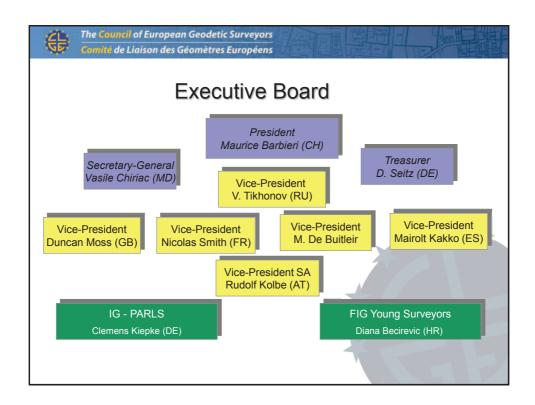
The relation between the private surveyors and the Land Registry / Cadastre


Maurice Barbieri President CLGE

FIG 7 Coimbra 26 10 2016















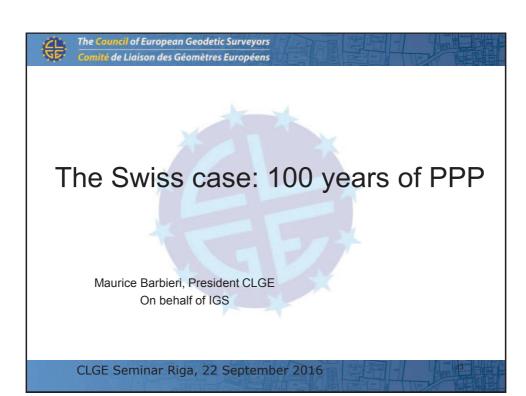


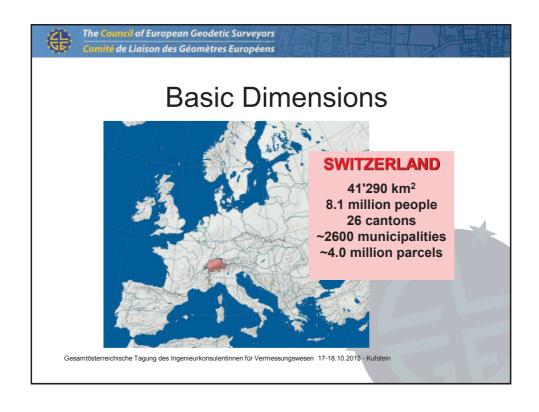


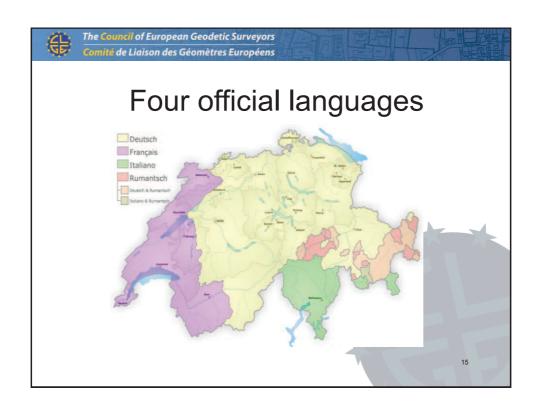





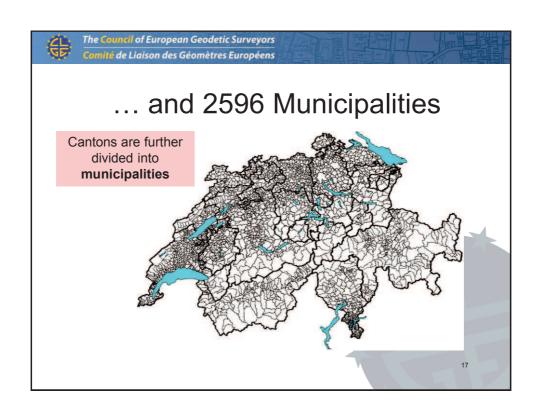


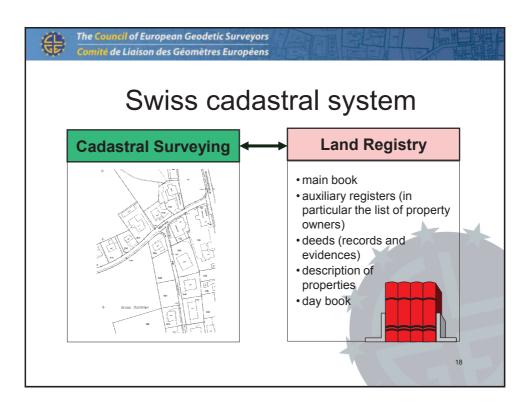


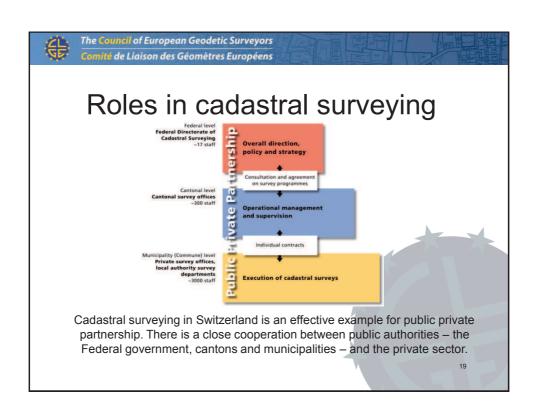


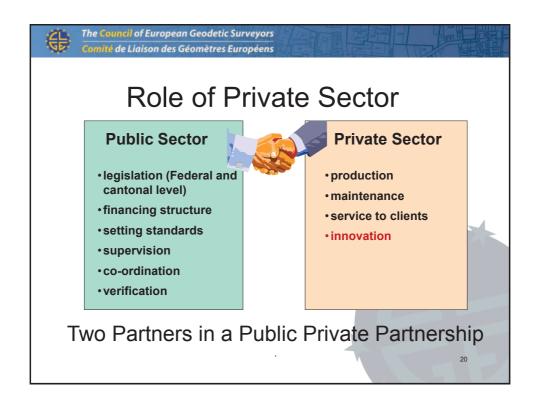


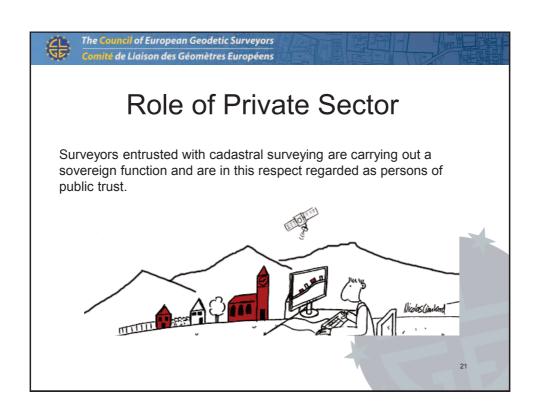


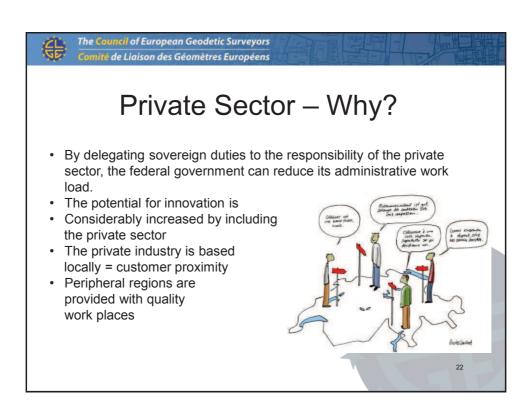


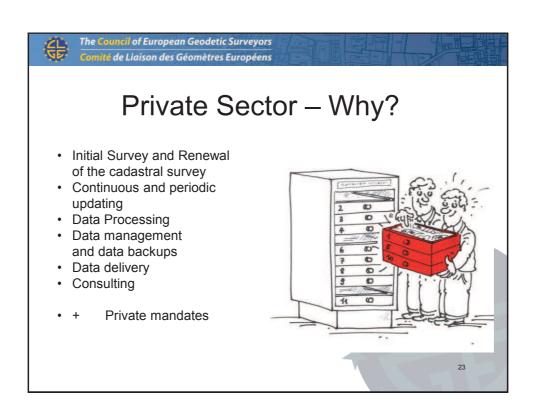


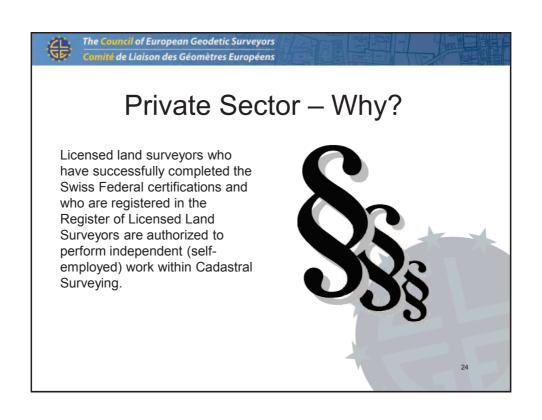


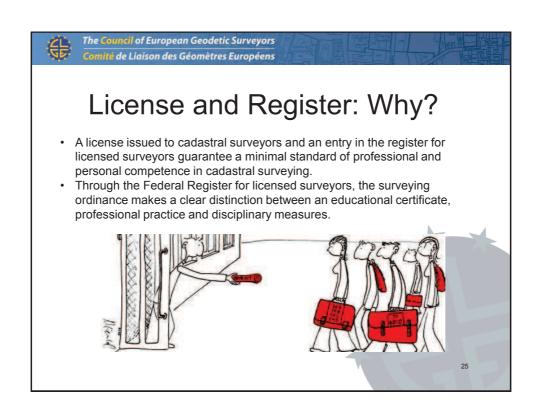


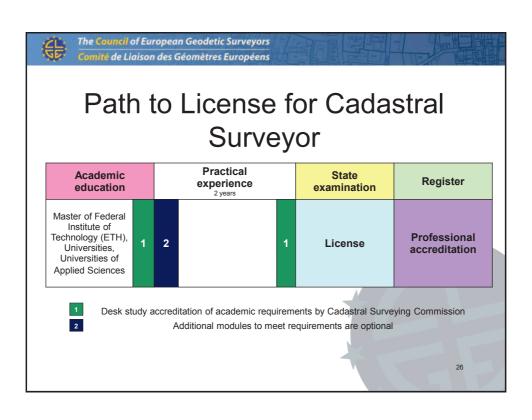


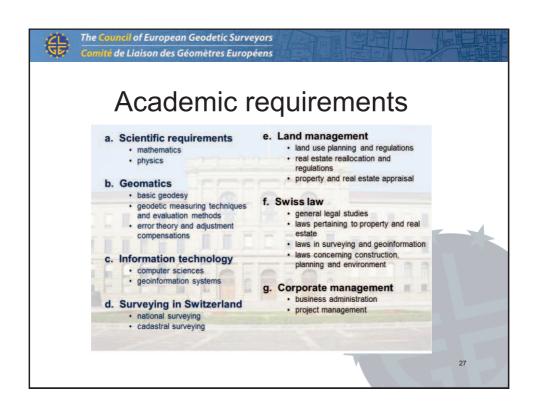




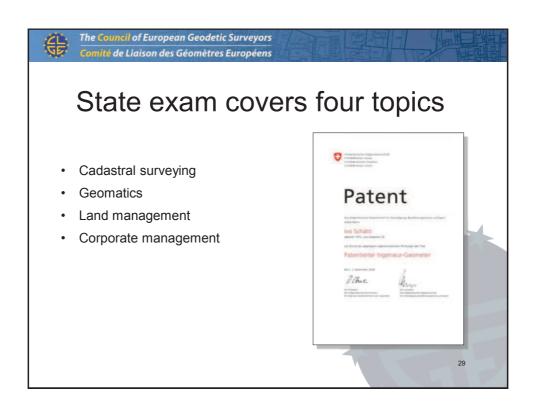


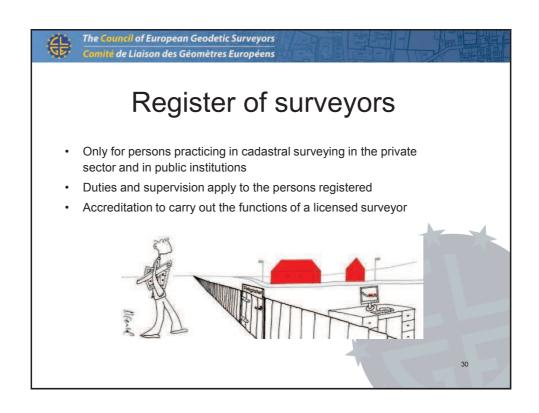














Organization of the PPP in cadastre

In the German speaking part of Switzerland:

- Contracts between the surveyor and the municipalities (in general for 5 years)
- Fixed prices (x% of the official pricing list HO 33)
- · Contracts obtained by public tender
- · Exclusivity of all the official measurement jobs for the contracted surveyor
- The surveyor is also responsible for data hosting and transmission of information (fixed fee per year)
- Only the non-official cadastral jobs and the jobs concerning the whole territory of a municipality (initial survey, renewal, land management,...) are submitted to a public tender

31




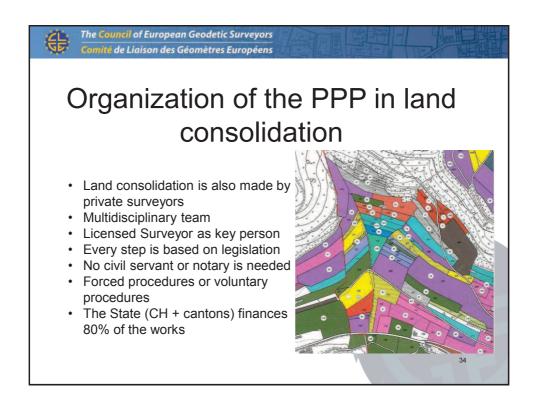
Organization of the PPP in cadastre

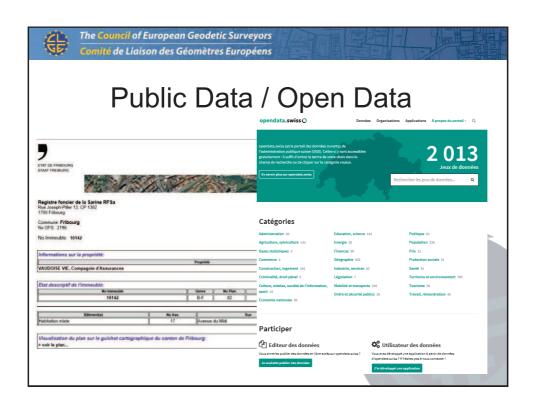
In the French speaking part of Switzerland:

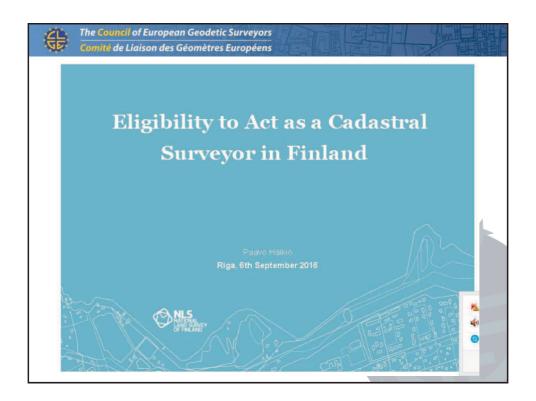
- · All official surveying work is subject to an offer
- The land owner or client can solicit offers from several surveyors.
- Generally, the surveyors use the HO 33 pricing list to establish the offer.
- Only the jobs managed by the administration are submitted to a public tender (initial survey, renewal, land management..).
- For the periodic updating (mostly new constructions), there are many systems (Fribourg: the surveyor is contracted and paid by the canton (HO 33). The owner pays a fixed fee.

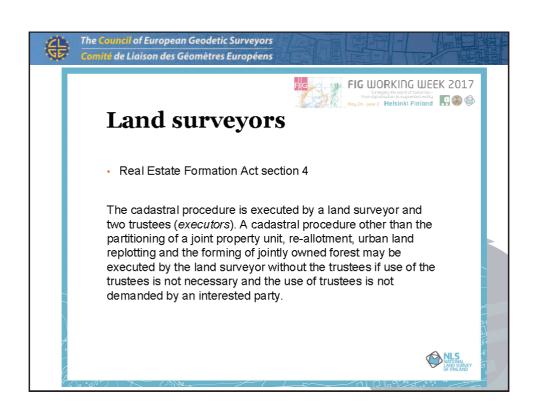
32

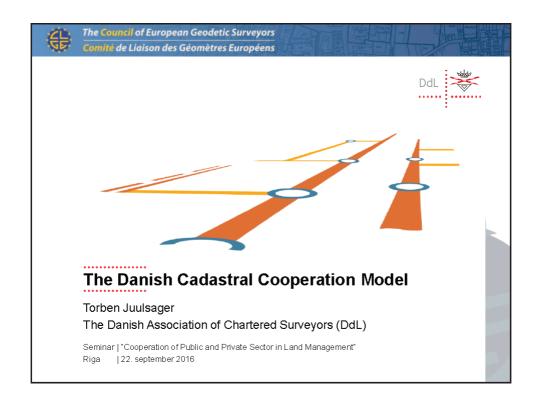


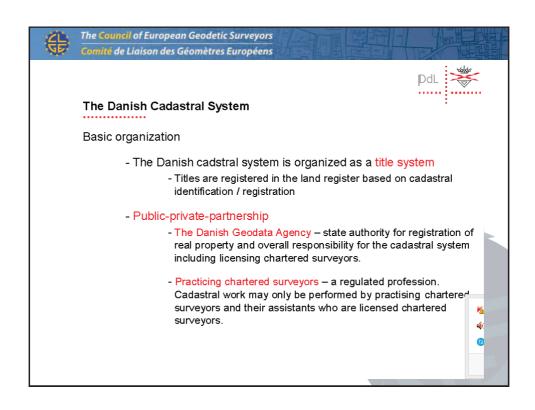




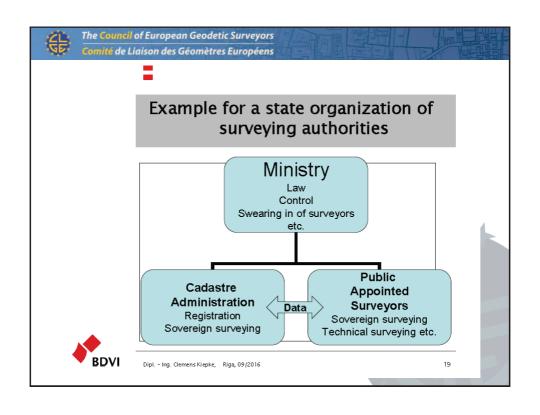


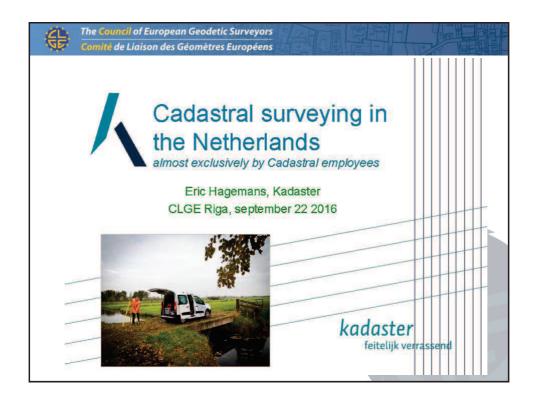







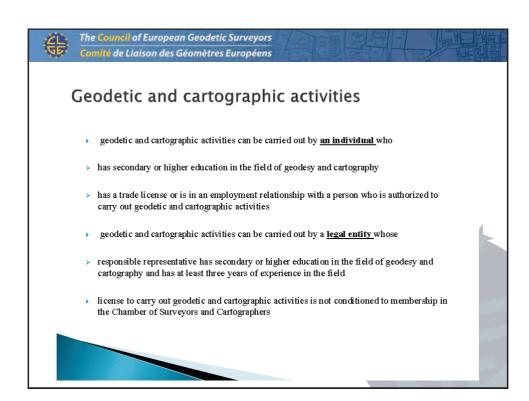





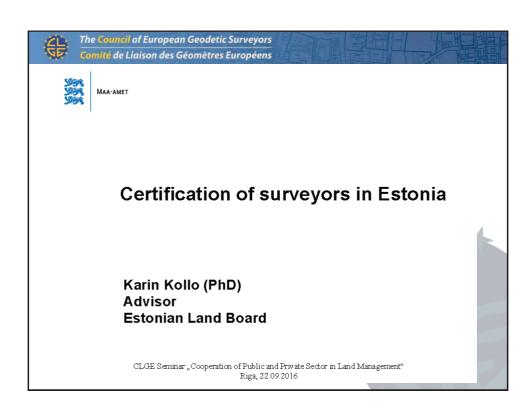


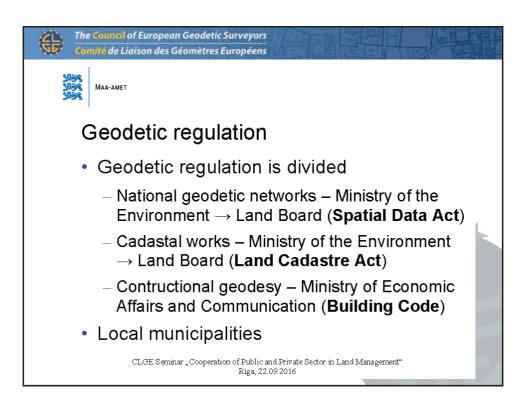














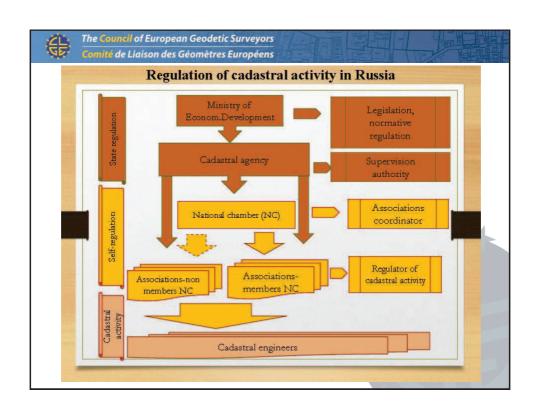



Land consolidation and cadastral surveying

- Professional certificate of land surveyor in the field of land consolidation
- License for cadastral surveys (issued by ELB)
 - person has performed two test assignments and has passed an examination in the theory and practice of land consolidation
 - Requirements: higher education or secondary or vocational secondary education in land consolidation or surveying and 3-years of professional experience

CLGE Seminar "Cooperation of Public and Private Sector in Land Management" Riga, 22.09.2016













Riga Declaration

"The guarantee of immovable property rights is an intrinsic part of our economy and society.

The continuum of systems presented in Riga, based on a mix of public and private surveying, reveals that property rights are typically guaranteed by the State, in its sovereign role, and with varying degrees of participation from the private sector.

The enormous importance of immovable property to our economies underlines the need for the regulation of surveying in order to achieve the adequate protection of property rights and to protect the public interest.

The digital transformation underway in our sector shows that the surveyor has a fundamental role in creating the future geo-digitally enabled world."

