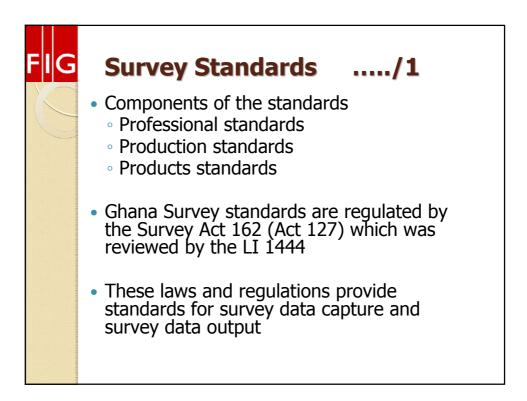
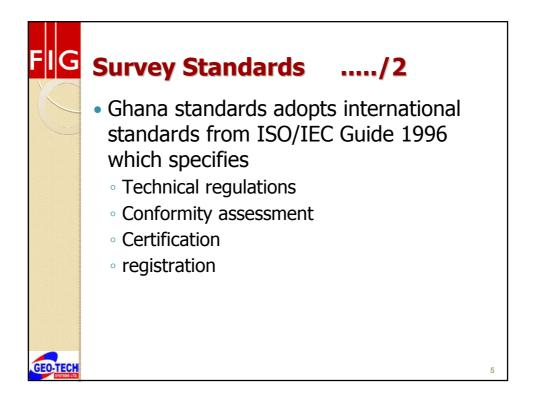


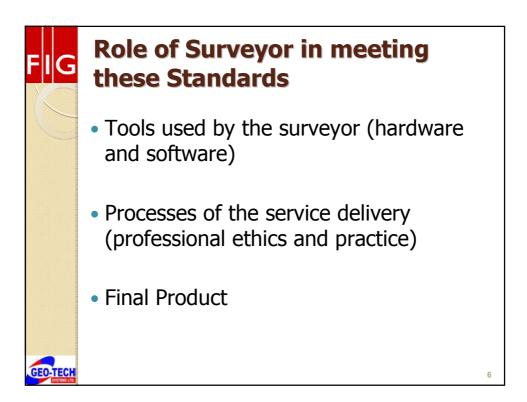
Survey of Ghana

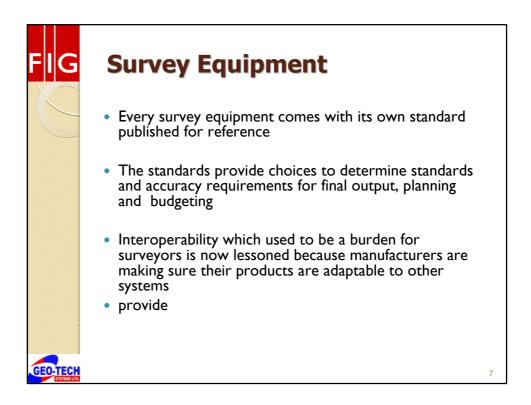
GEO-TEC

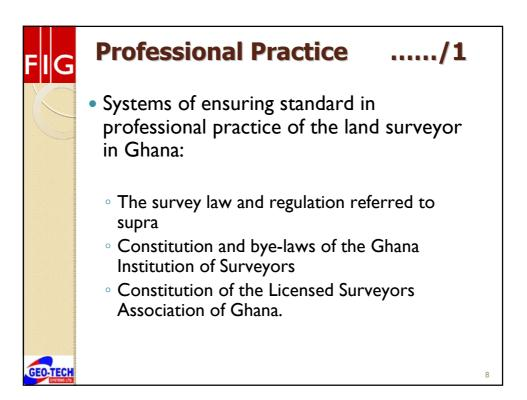
- The mission statement of the Survey Department is "To provide accurate and reliable geographic information services and standards through efficient utilization of appropriate technology for the exploitation and exploration of the natural resources of the land to alleviate poverty and support the socioeconomic development of Ghana in an expeditious and cost effective manner"
- The Survey Department contracts Licensed Surveyors to execute all survey works to meet this objective.

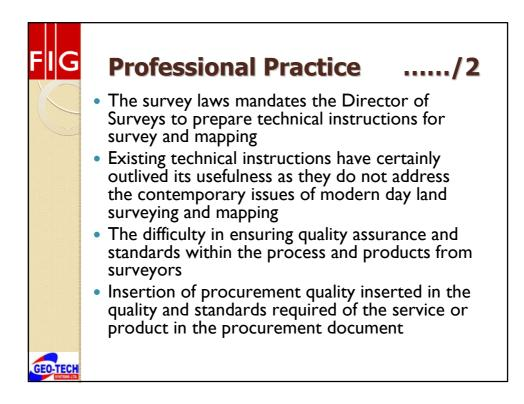


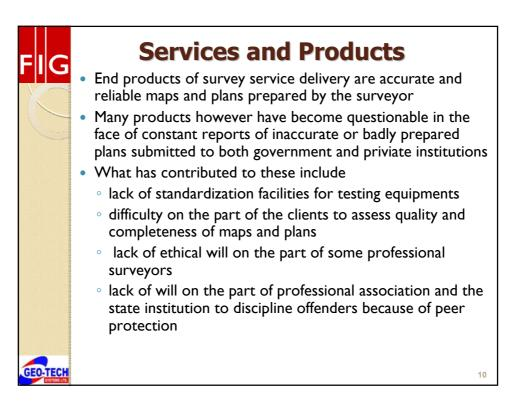


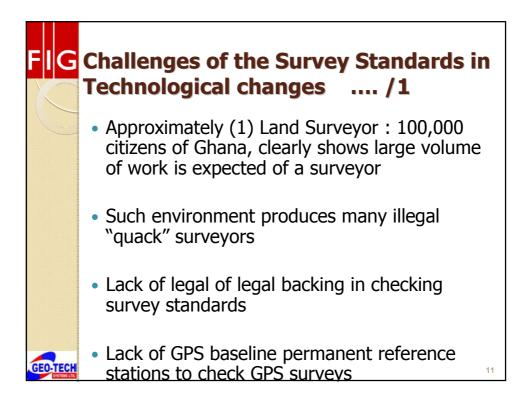


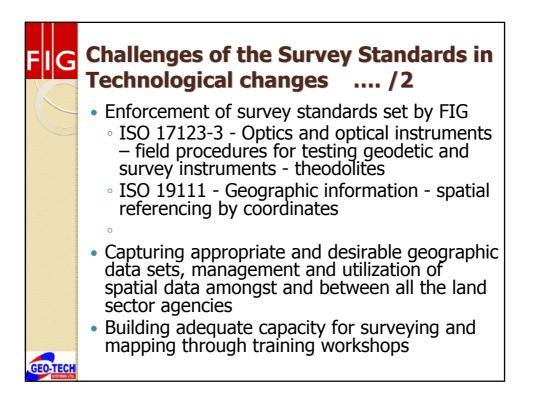














G Challenges of the Survey Standards in Technological changes/3 The main institutions responsible for land administration in Ghana, The Customary Authorities (comprising a chief or head of family and his principal elders) and The Public Sector Institutions (The Lands Commission Land

GEO-TECH

Sector Institutions (The Lands Commission, Land Valuation Board, Land Title Registry, Office of the Administrator of Stool Lands, Survey Department, Town and Country Planning Department and the District Assemblies), each operates under its own legal mandate under statue, whilst the customary institutions operate mainly under customary law.

14

