International Federation of Surveyors Fédération Internationale des Géomètres Internationale Vereinigung der Vermessungsingenieure



# International Federation of Surveyors

# **General Assembly**

# **MINUTES AND APPENDICES**

6 and 10 May 2012

Rome Cavalieri, Rome, Italy

# INTERNATIONAL FEDERATION OF SURVEYORS

# FIG 35<sup>th</sup> GENERAL ASSEMBLY 6 and 10 May 2012 Salone dei Cavalieri 3 & 4, Rome Cavalieri, Rome, Italy

#### **List of Minutes Items**

# Sunday, 6 May, 09:00-12:00 and 13:00-15:00

- 1. OPENING PROCEEDINGS
- 2. ROLL CALL
- 3. APPOINTMENT OF TELLERS
- 4. ADOPTION OF THE AGENDA
- 5. ADOPTION OF THE MINUTES OF THE 34<sup>th</sup> GENERAL ASSEMBLY
- 6. MEMBERSHIP
- 7. APPOINTMENT OF AN HONORARY MEMBER
- 8. PRESIDENT'S REPORT
- 9. REPORTS FROM FIG COMMISSIONS AND FIG NETWORKS 2011-2012
- 10. REPORTS OF TASK FORCES 2011-2012
- 11. REPORTS FROM THE DIRECTORS OF PERMANENT INSTITUTIONS 2011-2012
- 12. REPORT OF THE PRESIDENT OF THE FIG FOUNDATION 2011-2012
- 13. REPORT OF THE WORKING GROUP ON VOTING RIGHTS
- 14. CO-OPERATION WITH THE UNITED NATIONS AND THE WORLD BANK
- 15. LIAISON WITH INTERNATIONAL PROFESSIONAL ORGANISATIONS
- 16. FIG ACCOUNTS FOR 2011 AND AUDITOR'S REPORT AND BUDGETS 2012-2015
- 17. SUBSCRIPTION RATES FOR 2014
- 18. ELECTION OF TWO VICE PRESIDENTS FOR 2013-2016 PRESENTATION BY CANDIDATES
- 19. ELECTION OF COMMISSION CHAIRS ELECT FOR 2013-2014 PRESENTATION BY CANDIDATES
- 20. DECISION OF THE VENUES FOR FIG WORKING WEEK 2015 AND 2016 PRESENTATION BY CANDIDATES

#### Tuesday, 8 May, 16:00-17:30

21. PRESIDENTS' MEETING

Thursday, 10 May, 08:30-10:00

22. FIG PRESIDENT'S' MEETING

# Thursday, 10 May, 10:30-12:00 and 13:00-15:00

- 23. ROLL CALL
- 24. MEMBERSHIP
- 25. ELECTION OF TWO VICE PRESIDENTS FOR 2013-2016
- 26. ELECTION OF COMMISSION CHAIRS ELECT 2013-2014
- 27. DECISION OF THE VENUES FOR FIG WORKING WEEK 2015 AND 2016
- 28. REPORTS FROM COMMISSIONS AND TASK FORCES
- 29. REPORT FROM WORKING GROUP ON VOTING RIGHTS

- 30. CO-OPERATION WITH THE FIG CORPORATE MEMBERS
- 31. REPORT ON THE 8TH FIG REGIONAL CONFERENCE 2012 IN MONTEVIDEO, URUGUAY  $\,$
- 32. REPORT ON THE FIG CONGRESS 2014 IN KUALA LUMPUR, MALAYSIA
- 33. REPORT ON THE FIG WORKING WEEK 2013 IN ABUJA, NIGERIA, 2013
- 34. PRESENTATION OF CERTIFICATES OF APPRECIATION

#### FIG 35<sup>th</sup> GENERAL ASSEMBLY

#### **MINUTES**

of the meetings to be held on Sunday 6<sup>th</sup> May and on Thursday 10<sup>th</sup> May in Salone dei Cavalieri 3 & 4 at the Rome Cavalieri Hotel, Rome, Italy

#### **SUNDAY, 6 MAY**

#### First Session, Sunday, 6 May, 09:00-12:00 and 13:00-15:00

#### 1. OPENING PROCEEDINGS

President CheeHai Teo opened the 35<sup>th</sup> General Assembly and welcomed the members and delegates in Rome, Italy and the second General Assembly of the current four-year term. The President expressed his gratitude to members and delegates for their participation and acknowledged the hard work and generous support of CNGeGL and the local organising committee to assure the high standard of this Working Week. The Working Week in Rome with 1,500 participants from almost 100 countries is the biggest Working Week in FIG history.

Before the official meeting President Fausto Savoldi welcomed the members and delegates to Rome on behalf of CNGeGL.

The President welcomed Honorary Presidents Juha Talvitie, Robert W. Foster and Stig Enemark to the meeting and noted several greetings and apologies that were received from member associations and other members.

The General Assembly stood and observed a moment of silence to honour the memory of Honorary President Prof. Heinz Draheim (Germany), Honorary Member Milan Klimes (Czech Republic) and Dr. David Neale (Commission 4 officer, Trinidad and Tobago) and other colleagues that had passed away during the past year.

#### 2. ROLL CALL

Vice President Rudolf Staiger took the roll call. The roll call was made only for member associations and affiliate members. Delegates representing academic members, corporate members and correspondents as well as honorary presidents and honorary members were entered in the records based on their registration and information given to the FIG Office.

Recorded that based on the decision of the General Assembly in 2006 only those member associations that had paid all their membership fees to the end of 2011 are allowed to vote at the meeting. A list of member associations that are not allowed to vote was published on the FIG web site on 12 April and updated on 9 May 2012.

#### **Appendix to items 2 & 23:** Roll Call

**Appendix to items 2 & 23**: List of member associations that are not allowed to vote at the General Assembly because of unpaid membership fees for 2011 and earlier.

66 member associations out of 107 were present at this session, which is more than one third of the membership needed for the General Assembly to be constitutionally valid. 58 member associations were allowed to vote.

**Motion**: That members present are recorded in the minutes.

**Decision**: The motion was adopted.

#### 3. APPOINTMENT OF TELLERS

The General Assembly shall appoint two persons as tellers following the principle that one of the tellers will represent member associations hosting the preceding ((Ordre National des Ingénieurs Géomètres-Topographes, ONIGT, Morocco) and the current General Assembly (Consiglio Nazionale Geometri e Geometri Laureati, CNGeGL, Italy).

**Motion**: That the General Assembly appoints President Mohamed Chrourou from ONIGT and Secretary General Enrico Rispoli from CNGeGL as the tellers for the two sessions of the General Assembly.

**Decision**: The motion was adopted.

#### 4. ADOPTION OF THE AGENDA

Motion: That the agenda be adopted.

**Decision**: The motion was adopted.

# 5. ADOPTION OF THE MINUTES OF THE 34<sup>th</sup> GENERAL ASSEMBLY

Minutes have been circulated previously.

**Appendix to item 5:** Minutes of the General Assembly in Marrakech, Morocco, May 2011, without appendices.

**Motion**: That the minutes be adopted as recorded.

**Decision**: The motion was adopted.

#### 6. MEMBERSHIP

#### 6.1 Acceptance of new members

#### 6.1.1 China Land Science Society (CLSS)

The China Land Science Society (CLSS) has submitted an application to become the third member association of FIG from China P. R. The association was constituted in 1980 and currently has 1,130 qualified members. The application is supported by the two current Chinese member associations. The application meets the criteria for membership in FIG as a member association. The Council has considered the application and believes that the association meets criteria for membership of FIG as a member association.

**Appendix to item 6.1.1**: Membership application from the China Land Science Society (CLSS).

**Motion**: That the General Assembly admits the China Land Science Society (CLSS) to become a member association of FIG.

**Decision**: The motion was adopted and the FIG President presented Vice Minister Shiyuan Wang, President of CLSS the membership certificate who also addressed the assembly.

# 6.1.2 NP Cadastral Engineers, Russian Federation

NP Cadastral Engineers has submitted an application to become a second member association of FIG from Russian Federation. The association was constituted in 2006 and represents private surveyors in Russia. The association has currently 1,366 members. The application is supported by the current Russian member association Rosreestr that indicates in their supportive letter that it would be good to have the Russian private surveyors represented in FIG. The application meets the criteria for membership in FIG as a member association. The Council has considered the application and believes that the association meets criteria for membership of FIG as a member association.

**Appendix to item 6.1.2:** Membership application from NP Cadastral Engineers

**Motion**: That the General Assembly admits the NP Cadastral Engineers to become a member association of FIG.

**Decision**: The motion was adopted and the FIG President presented Mr. Victor Kislov, President of NP Cadastral Engineers the membership certificate who also addressed the assembly.

## 6.2 Expulsion of member associations

Subscriptions of following member associations are more than three years in arrears:

- Botswana Surveying and Mapping Association, Botswana
- AGEN Association Géomètres-Experts du Niger AGEN, Niger

The General Assembly has powers to expel from the Federation any member association whose fees are in arrears and shall under normal circumstances expel any member association whose fees are three years in arrears. (Article 4.3 of the Statutes). The FIG office has sent a letter to these associations informing that if their membership fees are still in arrears at the time of the General Assembly the General Assembly shall expel these member associations in Rome.

Association des Géomètres et Topographes du Burkina (AGT-B) from Burkina Faso was expelled by the General Assembly in 2011, but AGT-B has since paid its arrears and the Council has restored its membership at its meeting on 3 May 2012.

After acceptance of new member associations and expulsions the number of FIG member associations is 105 from 87 countries.

Motion: That the General Assembly expels the

- Botswana Surveying and Mapping Association, Botswana
- AGEN Association Géomètres-Experts du Niger AGEN, Niger

from the FIG membership if their membership fees remained in arrears by 6 May 2012.

**Decision**: The motion was adopted.

# 6.3 Other membership issues

# Corporate members

The Council has admitted the following companies to become a Corporate Member of FIG after the General Assembly in 2011:

- Meridian+, Russian Federation (category C silver level)
- KQ Geo Technologies Co, China PR (category D bronze level).

Following corporate members have terminated their membership from 1.1.2012:

- Ashtech, USA (category C –silver level)
- Blom ASA, Denmark (category C silver level)
- Geotrilho Topografia Engenharia e Projecto Ida, Portugal (category E basic level)
- Geoexpert, France (category E basic level)
- Geoinformatics, Netherlands (category E basic level)

In addition the membership of International Land Systems (ILS), Inc. has been moved over to Thomson Reuters.

After these changes the number of corporate members is now 25.

## Academic members

The Council has admitted the following universities and institutions to become an academic member:

- Makerere University, Geomatics and Land Management Department, Uganda
- UNIGIS International Association
- Abia State Polytechnic, Surveying and Geoinformatics Dept, Nigeria
- Kazakh National Technical University after K. I. Satpaev, Kazakhstan
- Lebanese Canadian University, Faculty of Science and Art, Lebanon
- Hogere Zeevaartschool, Institute for Hydrography, Belgium
- Universidad de Jaen, Programa Formativo en Catastros, Valoraciones Immobiliarias y Urbanismo, Spain

University College London and Newcastle University from United Kingdom and Universidade de Santiago de Compostela from Spain have terminated their membership.

The Council has expelled following universities because of unpaid membership subscriptions:

- Technological Education Institute of Athens, Greece
- University of Nairobi, Kenya
- Vilnius Gediminas Technical University, Lithuania
- Lithuanian University of Agriculture, Lithuania
- University of Lagos, Nigeria (restored 9 May 2012)
- Nnamdi Azkiwe University, Nigeria (restored 9 May 2012)
- Dunarea de Jos University Galati, Romania
- Ardhi University, Tanzania
- The Pennsylvania State University, USA

The number of Academic Members after these changes is 87.

# Correspondents

Council has terminated membership of correspondents from Benin, Ethiopia, Guyana and Senegal because these countries have joined FIG at higher level or because the correspondent has passed away.

After these decisions the number of correspondents is 14.

**Motion:** That the General Assembly notes the actions that the Council has taken with other membership matters.

**Decision**: The motion was adopted and the new members present at the General Assembly were given their membership certificate.

#### 7. APPOINTMENT OF AN HONORARY MEMBER

#### Matthew B. Higgins

The Surveying and Spatial Sciences Institute, SSSI from Australia has sent the Federation a nomination letter in which it proposes that FIG appoints Mr. Matthew B. Higgins as an Honorary Member of FIG.

According to paragraph 3.1.7 in the statutes "honorary member: an individual who has materially assisted the development and promotion of the surveying profession at the international level". Nomination shall be made by a member association or by the Council, which will consider it and submit it to a vote of the General Assembly. The Council has considered the nomination and considers that it fulfils the criteria (see criteria at: <a href="http://www.fig.net/pub/figpub/pub40/figpub40.htm#Criteria">http://www.fig.net/pub/figpub/pub40/figpub40.htm#Criteria</a> for an Honorary Member and therefore decided to propose to the General Assembly that it appoints Mr. Matt B. Higgins as an Honorary Member of the Federation for the outstanding services rendered to the Federation.

Appendix to item 7: The nomination letter from Surveying and Spatial Sciences Institute, SSSI

The nomination was presented to the General Assembly by Mr. Rob Sarib from SSSI.

**Motion**: That the General Assembly appoints Mr. Matthew B. Higgins as an Honorary Member of FIG.

**Decision**: The General Assembly appointed Mr. Matthew B. Higgins an Honorary Member of FIG. The badge with silver oak leaves and Certificate of Appointment as Honorary Member for his services and contribution to the Federation were presented to Mr. Rob Sarib who received them on behalf of Mr. Higgins.

# 8. PRESIDENT'S REPORT

The written report was appended to the Agenda and taken as read. President CheeHai Teo proceed to orally present his report on the core activities of the Federation since the Working Week in May 2011 as well as his observation on the current standing of the Profession.

#### **Appendix to item 8:**

- **8.1** President's report
- 8.2 Handouts of President's PowerPoint presentation

**Motion**: That the General Assembly accepts the President's report and presentation.

**Decision**: The motion was adopted.

#### 9. REPORTS FROM FIG COMMISSIONS AND FIG NETWORKS 2011-2012

Each Commission Chair, 2011-2014, has submitted a written report on the Commission activities covering period from Working Week in Marrakech to Working Week in Rome. These reports include reports of the Commission chair and Commission working groups. The reports include also the two FIG networks: Standards Network and Young Surveyors Network.

Vice President Rudolf Staiger, Chair of ACCO, gave an overall report on Commission activities at the meeting.

# **Appendices to item 9**: Commission reports:

- **9.01** Commission 1
- **9.02** Commission 2
- **9.03** Commission 3
- **9.04** Commission 4
- **9.05** Commission 5
- **9.06** Commission 6
- **9.07** Commission 7
- **9.08** Commission 8
- 2.06 Commission 6
- **9.09** Commission 9
- **9.10** Commission 10
- **9.11** Standards Network
- **9.12** Young Surveyors Network
- 9.13 Handouts of Vice President Staiger's report

**Motion**: That the General Assembly adopts reports of the Commission and Network Chairs and records its thanks to the chairs and other officers of the Commissions and Networks for their on going contributions.

**Decision**: The motion was adopted and the General Assembly recorded its thanks to all chairs and Commission officers for their work during the past year.

#### 10. REPORTS OF TASK FORCES 2011-2012

FIG has currently four Task Forces: 1) Task Force on Spatially Enabled Society, chaired by Dr. Daniel Steudler (Switzerland) will get its work completed by publishing its final report at the General Assembly in Rome; 2) FIG Africa Task Force (2009–2014), chaired by Dr. Diane Dumashie (United Kingdom); 3) Task Force on Surveyors and the Climate Change (2011-2014) chaired by Prof. John Hannah (New Zealand); and 4) Task Force on Property and Housing (2011-2014) chaired by Prof. Chryssy Potsiou (Greece).

#### **Appendices to item 10**: Task Force reports:

- **10.1** Task Force on Spatially Enabled Society
- **10.2** FIG Africa Task Force
  - Handouts of PowerPoint presentation
- 10.3 Task Force on Surveyors and the Climate Change
- **10.4** Task Force on Property and Housing

- Handouts of PowerPoint presentation
- FIG Publication No. 58: Spatially Enabled Society. Joint publication of FIG-Task Force on Spatially Enabled Society in cooperation with GSDI Association and with the support of Working Group 3 of the PCGIAP. FIG Report 2012. Hard copies were distributed at the General Assembly.

**Motion**: That the General Assembly records all Task Force reports and records its thanks to the Chairs of the Task Forces and their members for their work and contributions.

**Decision**: The motion was adopted and the General Assembly recorded its special thanks to the Task Force on Spatially Enabled Society for successfully completing its task, its report and its publication (FIG Publication No. 58) and recorded its thanks and appreciation to the members and Chair of the Task Force.

#### 11. REPORTS FROM THE DIRECTORS OF PERMANENT INSTITUTIONS 2011-2012

# 11.1 International Office of Cadastre and Land Records (Office International du Cadastre et du Régime Foncier) OICRF

Mr. Christiaan Lemmen, Director of OICRF had prepared a report on the OICRF activities since the General Assembly in Marrakech. He gave a supplementary oral report at the General Assembly.

**Appendix to item 11.1**: Report from the International Office of Cadastre and Land Records (Office International du Cadastre et du Régime Foncier) OICRF.

**Motion**: That the General Assembly adopts the report and records its thanks to the Director and members of OICRF for their past year's work and contribution.

**Decision**: The motion was adopted.

# 11.2 International Institution for the History of Surveying and Measurement, Permanent Institution of FIG

Mr. Jan de Graeve, Director of the IIHSM had prepared a report on the IIHSM activities since the General Assembly in Marrakech. He gave a supplementary oral report at the General Assembly drawing special attention to the celebrations of Mercator in 2012.

**Appendix to item 11.2**: Report from the International Institution for the History of Surveying and Measurement, Permanent Institution of FIG.

**Motion**: That the General Assembly adopts the report and records its thanks to the Director and the members of the permanent institution for their past year's work and contribution.

**Decision**: The motion was adopted.

#### 12. REPORT OF THE PRESIDENT OF THE FIG FOUNDATION 2011-2012

Mr. John Hohol, President of the FIG Foundation had prepared a report on the FIG Foundation activities from May 2011 to February 2012. He made a supplementary report orally at the General Assembly.

**Appendix to item 12**: Report of the FIG Foundation activities 2011-2012

**Motion**: That the General Assembly adopts the report of the President of the FIG Foundation and records its thanks to the President and members of the Board of Directors of the FIG Foundation for their past year's work and efforts.

**Decision**: The motion was adopted.

#### 13. REPORT OF THE WORKING GROUP ON VOTING RIGHTS

The Working Group on voting rights was established in Marrakech by the General Assembly that also appointed the members to the Working Group from member associations from Belgium, Canada, Denmark, Germany, Hong Kong SAR, Ireland, Italy, Kenya, Lebanon, New Zealand, Netherlands, South Africa and USA. The group elected Brian Coutts from New Zealand as the Chairperson and Henning Elmstroem as the Vice Chair.

The Chairperson had prepared a report for the General Assembly. The report included the summary of the discussions and chairperson's conclusions. As appendices there were reports on the development of the voting rights in FIG (prepared by Henning Elmstroem, Denmark) and on participation to FIG General Assemblies 2000-2011 (prepared by Maria Joao Henriques, Portugal).

The Chairperson presented the interim report at the first session of the General Assembly followed by questions on clarification from members from OGE, France; HKIS, Hong Kong SAR, China; GhIS, Ghana; ONIGT, Morocco; GIN, Netherlands; NZIS, New Zealand; NIS, Nigeria; and RICS, United Kingdom followed by a summary from Vice Chair Henning Elmstroem. The members were encouraged and invited to continue the discussion at a Presidents' Meeting on Tuesday 8 May 16:00-17:30.

The Chairperson was requested to report back to the General Assembly in its second session. The General Assembly will then guide the Council and Working Group how to proceed with the voting right issues.

Appendix to item 13, 21 and 29: Working Group on Voting Rights – Chairperson's report

**Annex 1**: History of Voting Rights in FIG

Annex 2: Participation of Member Associations of FIG in the General Assemblies 2000-2011

- Handouts of Chairperson's report
- Handouts of Vice Chairs report

**Motion**: That the General Assembly records the report and discussion and request the Chair of the Working Group to report back to the General Assembly at its second session 10 May 2012.

**Decision**: The motion was adopted.

#### 14. CO-OPERATION WITH THE UNITED NATIONS AND THE WORLD BANK

The main partners in the co-operation with the United Nations and the World Bank since the FIG Working Week in Marrakech have been:

- World Bank
- United Nations Global Geospatial Information Management
- United Nations Human Settlement Programme (UN-HABITAT)
- Global Land Tool Network
- Food and Agriculture Organization (FAO)
- United Nations Group of Experts on Geographical Names (UNGEGN)
- United Nations Office for Outer Space Affair (UNOOSA)

- United Nations Economic Commission for Africa (UNECA)
- United Nations sponsored Permanent Committee on GIS Infrastructure for Asia and the Pacific (PCGIAP)

The activities with these bodies are described in the President's report, **appendix to item 8**.

UN ECA have prepared and signed a Memorandum of Understanding and forwarded to FIG. Council proposed that is MoU be presented to the General Assembly for its endorsement.

Appendix to item 14: Memorandum of Understanding between UN ECA and FIG

**Motion**: That the General Assembly

- adopts the report on the co-operation between FIG and the United Nations, its agencies and the World Bank and records its thanks to all those who have contributed to this co-operation.
- endorse the Memorandum of Understanding between UN ECA and FIG.

**Decision**: The motion was adopted.

#### 15. LIAISON WITH INTERNATIONAL PROFESSIONAL ORGANISATIONS

The Joint Board of Spatial Information Societies JB-GIS was formally established during the FIG Working Week in Cairo in 2005 and meets annually during a major conference. The meeting of JB-GIS in 2011 was held in Paris in July 2011 where Prof. William Cartwright was elected as the new chairperson of JB-GIS.

Co-operation with international and regional organisations is covered in President's report, **appendix** to item 8.

FIG has bilateral agreements of co-operation with several other international associations like ISM, IFHP, CIB, ION, ICEC, FIABCI, IFHS and PAQS. Some of the partners are also working together within the Habitat Professionals Forum.

FIG is a member of the International Council for Science (ICSU) and working together with ISO and International Valuation Standards Committee (IVSC) on standards.

**Motion**: That the General Assembly records the report on the liaison with other international associations.

**Decision**: The motion was adopted.

# 16. FIG ACCOUNTS FOR 2011 AND AUDITOR'S REPORT AND BUDGETS 2012-2015

Vice President Iain Greenway has prepared a report on the FIG Financial Issues that he presented to the General Assembly. This report included summary of 2011 accounts, an updated budget for 2012 and proposals for budgets 2012-2015 with notes and proposal for membership fees for member associations in 2014.

The Auditors Report includes the auditors report from 2011, official accounts (income statement 2011) and balance sheet 31 December 2011.

**Appendix to item 16:** Report on Financial Issues (including 2011 accounts and budgets 2012-2015) Annexes:

- **16A** Auditor's Report, Income Statement for 2011 and Balance Sheet at 31 December 2011.
- **16B** FIG Result 2011
- **16C** FIG Budgets 2012-2015
- **16D** List of member associations whose membership fees are in arrears for 2010 and earlier and that are not allowed to vote, 12 April 2012.
- 16E Vice President Greenway's finance presentation at the General Assembly handouts of presentation

Motion: That the General Assembly

- adopts the audited accounts for 2011 and
- adopts budgets for 2012–2015

**Decision**: The motion was adopted.

#### 17. SUBSCRIPTION RATES FOR 2014

The General Assembly has to set levels of fees for member associations two years in advance of the year in which they become payable. Fees are payable in respect of each individual member up to a maximum of 5,500 members. Membership fee structure was changed in 2009. Membership fees have been discussed as part of the finance report, **appendix to item 16**.

The 2011 General Assembly approved membership fees for 2013 as follows:

<u>Year</u>	Per capita fee	Minimum fee	Maximum fee
2013	4.48 €per member up to a maximum of 5,500 members  Member associations from countries	20 members or 50 € (whichever is greater)	5,500 members (24,640 €)
	listed by the World Bank as low- income economies or lower-middle- income economies shall pay 2.24 €		
	member up to a maximum of 5,500 members.		

The World Bank lists of the low-income economies and the lower-middle-income economies are available at:

 $http://web.worldbank.org/WBSITE/EXTERNAL/DATASTATISTICS/0,, contentMDK: 20421402 \sim page PK: 64133150 \sim piPK: 64133175 \sim the Site PK: 239419, 00. html$ 

The Council proposes to the General Assembly to keep the membership fees for member associations for 2014 at the same level as endorsed by the General Assembly in 2011 for 2013. In the draft budgets for 2012-2015 the membership fees are planned to be kept at the 2012 level for all membership categories for 2013-2015.

**Motion**: That the General Assembly adopts following membership fees payable by member associations in 2014:

Year	Per capita fee	Minimum fee	Maximum fee
2014	4.48 €per member up to a maximum	20 members or 50 €	5,500 members (24,640
	of 5,500 members	(whichever is greater)	€)
	Member associations from countries		

	sted by the World Bank as low- come economies or lower-middle-		
	come economies shall pay 2.24 €	1	
m	ember up to a maximum of 5,500		
m	embers.		

**Decision**: The motion was adopted.

# 18. ELECTION OF TWO VICE PRESIDENTS FOR 2013-2016 – PRESENTATION OF CANDIDATES

The FIG Council has received three proposals for the two open posts of FIG Vice President: Dr. Pengfei Cheng, CSGPC, China PR, Mr. Bruno Razza, CNGeGL, Italy and Mr. Yaacoub Saade, OSL, Lebanon. The profile templates of each candidate were attached to the agenda. In the first session of the General Assembly each candidate was given equal time (5 minutes) to introduce himself and to make a presentation focusing on his ideas and goals for developing the FIG agenda.

The actual election will take place at the second session of the General Assembly by blind votes on Thursday 10 April. The election will take place one position at a time. If there will be no absolute majority in the first voting, second vote will be organised between those two candidates that have most votes.

## **Appendix to item 18 and 25**: Profiles of the candidates

- Dr. Pengfei Cheng, CSGPC, China PR
- Mr. Bruno Razza, CNGeGL, Italy
- Mr. Yaacoub Saade, OSL, Lebanon

**Motion**: That the General Assembly notes the presentations of the candidates and makes its decisions at the elections during the second session of the General Assembly on the 10<sup>th</sup> May according to FIG statutes and internal rules.

**Decision**: The motion was adopted.

# 19. ELECTION OF COMMISSION CHAIRS ELECT FOR 2013-2014 – PRESENTATION OF CANDIDATES

According to the FIG Statutes and Internal Rules the General Assembly appoints Commission Chairs Elect at its meeting two years prior to the Congress. These Chairs Elect will then automatically become Chairs of the Commissions for the next term of office. Thus the General Assembly shall appoint at this meeting Commission Chairs Elect for term of office 1.1.2013-31.12.2014 and these Chairs Elect will then become Commission Chairs for the term of office 1.1.2015-31.12.2018.

Member associations have made following nominations for the open posts during the nomination period:

Commission 1: Mr. Brian J. Coutts, NZIS, New Zealand

Dr. Ping Xiao, CSGPC, China PR

Commission 2: Ms. Liza Groenendijk, GIN, Netherlands

Commission 3: Mr. Enrico Rispoli, CNGeGL, Italy

Commission 4: Ms. Angela Kesiena Etuonovbe, NIS, Nigeria

Commission 5: Prof. Volker Schwieger, DVW, Germany

Commission 6: Dr. Ivo Milev, USLMB, Bulgaria

Commission 7: Ms. Claire Galpin, OGE, France

Ms. Gerda Schennach, OVG, Austria

Dr. Daniel Steudler, geosuisse, Switzerland

Commission 8: Mr. Raymond Chan Yuk Ming, HKIS, Hong Kong SAR, China

Mr. Kwame Tenadu, GhIS, Ghana

Commission 9: Prof. Liao Jinping (Patrick), CIREA, China PR

Commission 10: no proposals

As there were no nominations for Commission 10, the Council has discussed about the situation with this Commission. As a result of these studies, the Council proposes to the General Assembly that Council finds a suitable candidate and that the appointment of Chair Elect to Commission 10 be postponed to the General Assembly in 2013. This will still allow enough time for the appointed Chair Elect to prepare his/her agenda and work plan for the next term of office.

**Appendices to item 19 and 26**: Nomination templates of candidates to Commission Chairs Elect for 1.1.2013-31.12.2014:

Commission 1: Mr. Brian J. Coutts, NZIS, New Zealand

Dr. Ping Xiao, CSGPC, China PR

Commission 2: Ms. Liza Groenendijk, GIN, Netherlands

Commission 3: Mr. Enrico Rispoli, CNGeGL, Italy

Commission 4: Ms. Angela Kesiena Etuonovbe, NIS, Nigeria

Commission 5: Prof. Volker Schwieger, DVW, Germany

Commission 6: Dr. Ivo Milev, USLMB, Bulgaria

Commission 7: Ms. Claire Galpin, OGE, France

Ms. Gerda Schennach, OVG, Austria

Dr. Daniel Steudler, geosuisse, Switzerland

Commission 8: Mr. Raymond Chan Yuk Ming, HKIS, Hong Kong SAR, China

Mr. Kwame Tenadu, GhIS, Ghana

Commission 9: Prof. Liao Jinping (Patrick), CIREA, China PR

At the first session of the General Assembly each candidate was given 3 minutes to introduce him/herself and his/her agenda how to develop the Commission if he/she will be elected. All candidates made their presentations except Ms. Etunonovbe who was introduced by Dr. Michael Sutherland, Chair of Commission 4, because of her problems in getting a visa.

The election for Chairs Elect will take place at the second session of the General Assembly on 10<sup>th</sup> May. The election will take place in one election, in which all commission chairs elect are elected at the same time. If there will be no absolute majority in the first voting for any commission, second vote will be organised between those two candidates that have most votes.

**Motion**: That the General Assembly notes the presentations and makes its decision at the election during the second session of the General Assembly on the  $10^{th}$  May.

**Decision**: The motion was adopted.

# 20. DECISION OF THE VENUES FOR FIG WORKING WEEK 2015 AND 2016 – PRESENTATION OF CANDIDATES

The FIG Working Weeks are organised by FIG together with the local member association. FIG will have full responsibility of the arrangements and also of the financial result, naturally together with the local member association. This offers FIG better opportunities in terms of organising events and

generating funds. Therefore the Council has to ensure that all candidates are aware about the role of FIG and split of responsibilities for organising the Working Week.

At the meeting in Rome the General Assembly will decide on the hosts for two Working Weeks.

The FIG Council has received three bids to host the FIG Working Week 2015 and three bids to host the Working Week Congress 2016:

#### Working Week 2015

- Chamber of Graduated Surveyors Bulgaria, Bulgaria
- Nepal Institution of Chartered Surveyors, NICS, Nepal
- Union of Romanian Geodesy, UGR and Romanian Association of Private Surveyors, APCGC, Romania

#### Working Week 2016

- Chamber of Graduated Surveyors Bulgaria, Bulgaria
- New Zealand Institution of Surveyors, NZIS, New Zealand
- Union of Romanian Geodesy, UGR and Romanian Association of Private Surveyors, APCGC, Romania

The Council prepared a desktop evaluation report on the bids that was published 26 April 2012. In the evaluation report following issues will be described for comparison:

- Rotation of the conferences (region);
- Country (hosting of earlier FIG events);
- Member association (its activeness, commitment to FIG and to FIG 2015/2016);
- Supporting organisations (local support to the Working Week);
- Host city (characteristics and interest from congress programme point of view);
- Venue (technical issues of proposed congress centre, hotels etc.);
- Access (flight connections);
- Safety and security (including political stability);
- Environment issues;
- Proposed dates (in relation to FIG requirements);
- Technical programme (coverage of all FIG Commissions, potential partners);
- Technical tours (coverage of all FIG Commissions);
- Social programme (attractiveness and variety);
- Attendance (expectation of international, regional and local attendance);
- Accommodation (hotel costs);
- Finances (estimate of surplus and financial risks;
- Sponsorship (estimate sponsorship and exhibition income);
- Attractiveness (general attractiveness as congress destination).

The evaluation report does not give a recommendation or a preference to any candidate but it lists their qualifications on each subject above and summarises the pros and cons of each candidate to assist the member association in making their decision. During the last years the influence of economy as well as security concerns has increased in the decision making process. This relates both to participation and registration fees, hence the overall costs and anticipated returns to the organisers. The purpose of the evaluation process is to maintain the high standard and quality of the FIG conferences.

The Council has considered the bids and decided to present all submitted bids to the General Assembly for its decision.

# Appendix to item 20 and 27:

Evaluation Report on the Bids for Working Week 2015 and 2016, 26 April 2012 Bidding documents for Working Week 2015:

- Chamber of Graduated Surveyors Bulgaria, Bulgaria
- Nepal Institution of Chartered Surveyors, NICS, Nepal
- Union of Romanian Geodesy, UGR and Romanian Association of Private Surveyors, APCGC, Romania

Bidding documents for Working Week 2016:

- Chamber of Graduated Surveyors Bulgaria, Bulgaria
- New Zealand Institution of Surveyors, NZIS, New Zealand
- Union of Romanian Geodesy, UGR and Romanian Association of Private Surveyors, APCGC, Romania

At the first session of the General Assembly each candidate was given the same time (10 minutes for those Bulgaria and Romania who are bidding for 2015 and 2016 and 10 minutes for Nepal and New Zealand) to make a presentation of their destination and framework of the Working Week and their bid.

Decision on the venue of FIG Working Week 2015 and Working Week 2016 will be made at the second session of the General Assembly on 10<sup>th</sup> May. The voting will be made by blind votes. If there will be no absolute majority in the first voting for any of the Working Weeks, second vote will be organised between those two candidates that have most votes. If the applicant that has applied for Working Week 2015 is not successful it will go for the selection of the venue for the Working Week 2016.

**Motion**: That the General Assembly records the presentations and decides to make its decision on the venue at its second session.

**Decision**: The motion was adopted.

#### **TUESDAY 8 MAY, 2012**

# Presidents' Meeting, Tuesday, 8 May, 16:00-17:30, San Giovanni, Rome Cavalieri

#### 21. PRESIDENTS' MEETING

This session was aimed for Presidents or Heads of delegation (or their representatives) of member associations to discuss issue of their common interest. The main topic discussed this year was the report from the Working Group on Voting Rights. President Fausto Savoldi, CNGeGL chaired the Presidents' meeting as chair of the host association with Mr Brian Coutts, NZIS as the Rapporteur.

**Appendix to item 13, 21 and 29**: Working Group on Voting Rights – Chairperson's report **Annex 1**: History of Voting Rights in FIG – only short version; full version on the web **Annex 2**: Participation of Member Associations of FIG in the General Assemblies 2002-2011

**Appendix to item 21 and 29:** Recommendation from the Working Group on Voting Rights to the General Assembly

**Motion:** Summary notes from the meeting including discussion on voting rights will be recorded and presented back to the General Assembly in its second session on 10<sup>th</sup> May 2012.

**Decision:** The motion was adopted.

#### THURSDAY 10 MAY, 2012

Presidents' Meeting, Thursday, 10 May, 8:30-10:00 (by invitation only), Ellisse, Rome Cavalieri

#### 22. FIG PRESIDENT'S MEETING

A total of 44 persons attended this Presidents' Meeting out of which 37 were Presidents or Heads of delegations. At the meeting challenges facing the member associations and relations between member associations and FIG were discussed as well as experiences from the FIG Working Week 2012. A separate memorandum of this meeting is circulated to the participants of the meeting and to the Presidents of member associations. There was positive feedback on this year's format for networking and interaction amongst Presidents and Heads of Delegation including support to the concept that in the future Presidents' meetings could be convened over two sessions.

**Appendix to item 22**: Memo of the Presidents' meeting

General Assembly, Second Session, Thursday, 10 May, 10:30–12:00 and 13:00-15:00 Salone dei Cavalieri 3 & 4, Rome Cavalieri

23. ROLL CALL

Vice President Staiger took the roll call.

The roll call was made only for member associations and affiliate members. Delegates representing academic members, corporate members and correspondents as well as honorary presidents and honorary members were entered in the records based on their registration and information given to the FIG Office.

Recorded that based on the decision of the General Assembly in 2006 only those member associations that had paid all their membership fees to the end of 2011 were allowed to vote at the meeting. A list of member associations that are not allowed to vote was published on the FIG web site 12 April and updated 9 May 2012.

To be noted that the General Assembly had appointed President Mohamed Chrourou from ONIGT, Morocco and Secretary General Enrico Rispoli from CNGeGL, Italy as tellers to this session of the General Assembly.

#### **Appendix to items 2 & 23:** Roll Call.

65 member associations out of 105 were present at this session, which is more than one third of the membership needed for the General Assembly to be constitutionally valid. 58 member associations were allowed to vote.

**Motion**: That members present are recorded in the minutes.

**Decision**: The motion was adopted.

#### 24. MEMBERSHIP

The Council has decided to accept following new academic member at its meeting 9 May 2012:

The University of Nottingham Ningbo China, China P. R.

The Council has also restored the academic membership of the University of Lagos (Nigeria) and Nnamdi Azkiwe University (Nigeria) after they had paid their arrears in Rome.

After this the number of academic members is 90.

**Motion**: That the General Assembly endorses the Council decision on academic members.

**Decision**: The motion was adopted.

#### 25. ELECTION OF TWO VICE PRESIDENTS FOR 2013-2016

The General Assembly heard presentations of the three candidates for the FIG Vice President 2013-2016 at the first session. The election took place between Dr. Pengfei Cheng, CSGPC, China PR, Mr. Bruno Razza, CNGeGL, Italy and Mr. Yaacoub Saade, OSL, Lebanon.

The election took place by blind votes following the FIG statutes and internal rules. The election was carried one position at a time. In the case that there would not be an absolute majority in the first voting, second vote shall be organised between those two candidates that have most votes.

#### Appendix to item 18 and 25: Profiles of the candidates

- Dr. Pengfei Cheng, CSGPC, China PR
- Mr. Bruno Razza, CNGeGL, Italy
- Mr. Yaacoub Saade, OSL, Lebanon

**Motion**: That the General Assembly elects two Vice Presidents for FIG for term of office 1.1.2013-31.12.2016.

**Decision**: At the election in the first round Mr. Bruno Razza got 33 votes, Mr. Yaacoub Saade 14 votes and Dr. Pengfei Cheng 10 votes (with one invalid vote). As Mr. Razza secured more than half of the valid votes he was elected as the Vice President of the Federation for 1.1.2013-31.12.2016. In the second round of the election Dr. Cheng got 30 votes while Mr. Saade got 27 votes (with one invalid vote), so Dr. Cheng was elected for the second open post of FIG Vice President for 1.1.2013-31.12.2016.

#### 26. ELECTION OF COMMISSION CHAIRS ELECT FOR 2013-2014

The General Assembly listened to the presentations of the candidates for the position of the Commission Chairs Elect at its first meeting. At this meeting the General Assembly appointed or elected the Chairs Elect for the term of office 1.1.2013-31.12.2014. The Chairs Elect will under normal circumstances be automatically elected as Chair of their Commission for the term of office 1.1.2015-31.12.2018.

The election will take place on the following candidates:

 Commission 1: Mr. Brian J. Coutts, NZIS, New Zealand Dr. Ping Xiao, CSGPC, China PR

- Commission 2: Ms. Liza Groenendijk, GIN, Netherlands
- Commission 3: Mr. Enrico Rispoli, CNGeGL, Italy
- Commission 4: Ms. Angela Kesiena Etuonovbe, NIS, Nigeria
- Commission 5: Prof. Volker Schwieger, DVW, Germany
- Commission 6: Dr. Ivo Milev, USLMB, Bulgaria
- Commission 7: Ms. Claire Galpin, OGE, France
  - Ms. Gerda Schennach, OVG, Austria
  - Dr. Daniel Steudler, geosuisse, Switzerland
- Commission 8: Mr. Raymond Chan Yuk Ming, HKIS, Hong Kong SAR, China Mr. Kwame Tenadu, GhIS, Ghana
- Commission 9: Prof. Liao Jinping (Patrick), CIREA, China PR

Because there was only one candidate for Commission 2, 3, 4, 5, 6 and 9, these candidates were appointed as Commission Chair Elect by the General Assembly.

For Commissions 1 and 8 there are two candidates for each Commission, so the election took place between these two candidates. For Commission 7 there were three candidates, so the election took place between these three. If there would not be absolute majority in the first round of voting, a second vote shall be organised between those two candidates that have most votes.

The Council had proposed to postpone the election for Commission 10 to the General Assembly in 2013.

**Appendices to item 19 and 26**: Nomination templates of candidates to Commission Chairs Elect for 1.1.2013-31.12.2014:

Commission 1: Mr. Brian J. Coutts, NZIS, New Zealand

Dr. Ping Xiao, CSGPC, China PR

Commission 2: Ms. Liza Groenendijk, GIN, Netherlands

Commission 3: Mr. Enrico Rispoli, CNGeGL, Italy

Commission 4: Ms. Angela Kesiena Etuonovbe, NIS, Nigeria

Commission 5: Prof. Volker Schwieger, DVW, Germany

Commission 6: Dr. Ivo Milev, USLMB, Bulgaria

Commission 7: Ms. Claire Galpin, OGE, France

Ms. Gerda Schennach, OVG, Austria

Dr. Daniel Steudler, geosuisse, Switzerland

Commission 8: Mr. Raymond Chan Yuk Ming, HKIS, Hong Kong SAR, China

Mr. Kwame Tenadu, GhIS, Ghana

Commission 9: Prof. Liao Jinping (Patrick), CIREA, China PR

**Motion**: That the General Assembly appoints or elects the Chair Elect to Commissions 1, 2, 3, 4, 5, 6, 7. 8 and 9 as described above and that the General Assembly decides to postpone the election of Chair Elect to Commission 10 to next General Assembly in 2013.

**Decision**: In the election for Chair Elect in Commission 1 Mr. Brian Coutts got 49 votes and Dr. Ping Xiao 9 votes and in Commission 8 Mr. Kwame Tenadu got 40 votes and Mr. Raymond Chan 18 votes. In Commission 7 elections on the first round, Dr. Daniel Steudler got 25 votes, Ms. Gerda Schennach 21 votes and Ms. Claire Galpin 12 votes. The second round of voting for Commission 7 Chair Elect was then carried out between Dr. Steudler and Ms. Schennach and Ms. Schennach got 27 votes and Dr. Steudler 25 votes (with 6 invalid votes).

The General Assembly appointed or elected following persons to Commission Chairs Elect for period 1.1.2013-31.12.2014:

Commission 1: Mr. Brian J. Coutts, NZIS, New Zealand

Commission 2: Ms. Liza Groenendijk, GIN, Netherlands

Commission 3: Mr. Enrico Rispoli, CNGeGL, Italy

Commission 4: Ms. Angela Kesiena Etuonovbe, NIS, Nigeria

Commission 5: Prof. Volker Schwieger, DVW, Germany

Commission 6: Dr. Ivo Milev, USLMB, Bulgaria

Commission 7: Ms. Gerda Schennach, OVG, Austria

Commission 8: Mr. Kwame Tenadu, GhIS, Ghana

Commission 9: Prof. Liao Jinping (Patrick), CIREA, China PR

#### 27. DECISION OF THE VENUES FOR FIG WORKING WEEK 2015 AND 2016

Candidates for hosting the FIG Working Week 2015 and Working Week 2016 made their presentations in the first session of the General Assembly. The decision was made between:

#### Working Week 2015

- Chamber of Graduated Surveyors Bulgaria, Bulgaria
- Nepal Institution of Chartered Surveyors, NICS, Nepal
- Union of Romanian Geodesy, UGR and Romanian Association of Private Surveyors, APCGC, Romania

# Working Week 2016

- Chamber of Graduated Surveyors Bulgaria, Bulgaria
- New Zealand Institution of Surveyors, NZIS, New Zealand
- Union of Romanian Geodesy, UGR and Romanian Association of Private Surveyors, APCGC, Romania

#### Appendices to item 20 and 27:

Evaluation Report on the Bids for Working Week 2015 and 2016, 26 April 2012

- Bidding documents for Working Week 2015:
- Chamber of Graduated Surveyors Bulgaria, Bulgaria
- Nepal Institution of Chartered Surveyors, NICS, Nepal
- Union of Romanian Geodesy, UGR and Romanian Association of Private Surveyors, APCGC, Romania

Bidding documents for Working Week 2016:

- Chamber of Graduated Surveyors Bulgaria, Bulgaria
- New Zealand Institution of Surveyors, NZIS, New Zealand
- Union of Romanian Geodesy, UGR and Romanian Association of Private Surveyors, APCGC, Romania

The voting was made by blind votes. If there would be no absolute majority in the first voting for any of the Working Weeks, second vote will be organised between those two candidates that have most votes. If the applicant that has applied for Working Week 2015 is not successful it will go for the selection of the venue for the Working Week 2016.

**Motion**: That the General Assembly decides on the venue for FIG Working Week 2015 and Working Week 2016.

**Decision**: In the selection for the venue of FIG Working Week 2015 Bulgaria got 34 votes, Nepal 10 votes and Romania 10 votes. The General Assembly had thus decided that the Working Week 2015 will be held in Sofia, Bulgaria co-organized with the Chamber of Graduated Surveyors Bulgaria.

Decision on the venue of the Working Week 2016 was made between New Zealand and Romania. In the voting New Zealand got 43 votes and Romania 10 votes. The General Assembly had decided that the Working Week 2016 will be held in Christchurch, New Zealand co-organized with the New Zealand Institution of Surveyors.

#### 28. REPORTS FROM COMMISSIONS AND TASK FORCES

Commission Officers (ACCO), Commissions and Task forces had their annual and other administrative meetings in Rome. Vice President Rudolf Staiger reported back to the General Assembly on the main outcome of the meetings. None of these require an endorsement of the General Assembly at this stage.

**Motion**: That the General Assembly records the reports and decides on any recommendations arising from the reports.

**Decision**: The motion was adopted.

#### 29. REPORTS FROM WORKING GROUP ON VOTING RIGHTS

Chairperson presented his report on the Working Group activities at the first session of the General Assembly. The report was further discussed at the Presidents' Meeting on Tuesday. The Chairperson reported back to the General Assembly on the recommendations from the Presidents' meeting. The recommendations were accepted at the Presidents' meeting with a clear majority.

**Appendix to item 13, 21 and 29**: Working Group on Voting Rights – Chairperson's report **Annex 1**: History of Voting Rights in FIG – only short version; full version on the web **Annex 2**: Participation of Member Associations of FIG in the General Assemblies 2000-2011

**Appendix to item 21 and 29:** Recommendation from the Working Group on Voting Rights to the General Assembly

**Motion**: That the General Assembly records the report and decides on next steps or proposals to the Council on how to proceed with the voting right issue.

**Decision**: The General Assembly unanimously adopted the recommendations of the Presidents and Heads of Delegations present at the President's Meeting of 8<sup>th</sup> May 2012 as presented by the Chair of the Working Group on Voting Rights, which are as follows:

- 1) the voting system be changed;
- 2) that the right to vote remains with members associations;
- 3) that a sliding scale of voting, relative to association's membership numbers, be adopted;
- 4) that Council prepare a proposal (and after consultation with the members) to be adopted no later than at the 1<sup>st</sup> session and to be used at the 2<sup>nd</sup> session of the General Assembly at Kuala Lumpur in 2014.

The General Assembly recorded its thanks to the Presidents and Heads of Delegations present at the President's Meeting of 8<sup>th</sup> May for a recommendation that is clear, the Chair, Vice Chair and Members of the General Assembly's Working Group on Voting Rights for its work and report. The General Assembly agreed that the work of the Working Group on Voting Rights has now completed and applauded its deliberations and efforts.

#### 30. CO-OPERATION WITH THE FIG CORPORATE MEMBERS

A meeting for FIG Corporate Members was organised in Rome. A report on co-operation between FIG and its Corporate Members was given at the meeting by Brent Jones, Esri.

**Appendix to item 30**: Handouts of the presentation of Brent Jones

**Motion**: That the General Assembly records the report.

**Decision**: The motion was adopted.

# 31. REPORT ON THE 8<sup>th</sup> FIG REGIONAL CONFERENCE IN MONTEVIDEO, URUGUAY

President Nelma Bénia from the Asociación de Agrimensores Uruguay gave a presentation on preparations of the 8<sup>th</sup> FIG Regional Conference (www.fig.net/uruguay) in Montevideo, Uruguay and invited the members to attend this important meeting for Latin America.

**Motion**: That the General Assembly records the report for information.

**Decision**: The motion was adopted.

## 32. REPORT ON THE CONGRESS 2014 IN KUALA LUMPUR, MALAYSIA

President Mohammad Azmi Mohd Zin from the Association of Authorised Land Surveyors Malaysia and representatives of the Organising Committee of FIG 2014 (www.fig.net/fig2014) gave a presentation on preparations of FIG Congress 2014.

**Motion**: That the General Assembly records the report for information.

**Decision:** The motion was adopted.

#### 33. REPORT ON THE FIG WORKING WEEK 2013 IN ABUJA, NIGERIA, 2013

President Yakubu Maikano from the Nigerian Institution of Surveyors and representatives of the Organising Committee of FIG Working Week 2013 (www.fig.net/fig2013) gave a presentation on preparations of FIG Working Week 2013. The greeting from the President of Nigeria was presented by the Ambassador of Nigeria to Italy.

**Motion**: That the General Assembly records the report for information.

**Decision:** The motion was adopted.

## 34. PRESENTATION OF CERTIFICATES OF APPRECIATION

At the Closing Ceremony certificates of appreciation were given to Geom. Fausto Savoldi, President of CNGeGL, Congress Director Enrico Rispoli, Secretary General of CNGeGL and Ms. Maria Scorza, Conference Coordinator, FIG 2012 and other members of the organising committee, CNGeGL office and Italian young surveyors.

#### **CLOSING CEREMONY**

President CheeHai Teo presented a summary of the main outcome and highlights of the FIG Working Week 2012 and thanked all parties, participants and accompanying persons for a memorable event.

Appendix: Handouts of the President's Closing Address.

At the closing ceremony the FIG banner was handed over by Geom. Fausto Savoldi, President of CNGeGL to Mr. Yakubu Maikano, President of NIS. The FIG Working Week 2013 will be held in Abuja, Nigeria, 6-10 May 2013. President Teo formally closed the 35th General Assembly of FIG as well as the Working Week.

# 35<sup>th</sup> General Assembly Rome, Italy, 6 and 10 May 2012

# **Roll Call**

MEMBER ASSOCIATIONS	6 May	10 May
***) Albania Albania Association of Geodesy		
***) Algeria Ordre des Géomètres-Experts Fonciers	X	х
***) <b>Argentina</b> Federación Argentina de Agrimensores FADA		
Australia Surveying and Spatial Sciences Institute SSSI	X	X
Austria Österreichische Gesellschaft für Vermessung und Geoinformation		
(Austrian Society for Surveying and Geoinformation) OVG	X	X
Belarus Land Reform Association		Х
Belgium Union Belge des Géomètres-Experts Immobiliers	X	Х
***) Benin Ordre des Géomètres Experts du Benin		X
Bosnia-Herzegovina Geodetic Association of Herceg-Bosnia		
*) Botswana Botswana Surveying and Mapping Association		
***) Brazil Brazilian Society of Cartography, Geodesy, Photogrammetry		
and Remote Sensing SBC		
Brunei Darussalam Brunei Institution of Geomatics, BIC		
Bulgaria Union of Surveyors and Land Managers in Bulgaria	X	X
Bulgaria Chamber of Graduate Surveyors	X	X
<b>Burkina</b> Faso Association des Géomètres et Topographes du Burkina		
AGT-B	X	X
Cameroon Ordre National des Geometres du Cameroun OGEC		
(National Order of Cameroon Surveyors NOCS)	X	X
Canada Canadian Institute of Geomatics CIG	X	X
China P.R. Chinese Society of Geodesy, Photogrammetry and		
Cartography	X	X
China P. R. China Institute of Real Estate Appraisers and Agents CIREA	X	X
**) China P. R. China Land Science Society CLSS	X	X
Congo D. R. Federation des Ingenieurs Geometres-Topographes	X	X
***) Costa Rica Colegio de Ingenieros Topógrafos de Costa Rica CFIA	A	A
Croatia Croatian Geodetic Society HGD	X	х
Cyprus Association of Rural Surveying Engineers of Cyprus	A	A
Cyprus Cyprus Association of Property Valuers	X	X
Czech Republic Czech Union of Surveyors and Cartographers CSVTS	X	
Czech Republic Czech Association of Certified Property Appraisers	Λ	X
CSCOM	v	v
<b>Denmark</b> Den danske Landinspektørforening DdL	X	X
Egypt Egyptian Committee of Surveying and Mapping ECSM	X	X
Estonia Eesti Geodeetide Ühing EGÜ	X	X
(Association of Estonian Surveyors)		
***) Ethiopia Ethiopian Surveying Professionals Association (ESPA)		
Fiji Fiji Institute of Surveyors		

(The Finnish Association of Surveyors)  Finland Maanmitausalan ammattikorkeakoulu- ja opistoteknisten Liitto MAKLI ry  France Ordre des Géomètres-Experts OGE  ****) France Association Française de Topographie AFT  Georgia Society of Professionals of Land Information Technologies  SPLIT  Germany DVW — Deutscher Verein für Vermessungswesen — Gesellschaft für Geodsise, Geoinformation und Landmanagement  ****) Greece Hellenic Association of Surveyors GhIS  ****) Greece Hellenic Association of Rural and Surveying Engineers  HARSE  Hong Kong SAR, China The Hong Kong Institute of Surveyors HKIS  ****) Hong Kong SAR, China The Hong Kong Institution of Engineering  Surveyors HKInstES  Hungary Hungarian Society of Surveying, Mapping and Remote Sensing  MFETT  Indonesia Ikatan Surveyor Indonesia ISI  ****) Iran, Islamic Republic Iranian Society of Surveyors SCS  Ireland The Irish Institution of Surveyors IIS  Israel Association of Licensed Surveyors in Israel ALSI  Islay Consiglio Nazionale Geometri & Geometri Laureati CNGeGL  Jamaica The Land Surveyors Association of Jamaica LSAJ  Japan Nippon Sokuryosha Remmei  (Japan Federation of Surveyors KS)  Kenya Institution of Surveyors of Kenya ISK  Korea, Republic of Korea Confederation of Surveyors  ****) Latvia Latvian Association of Surveyors LMB  Lebanon Ordre des Géomètres-Topographes du Liban  Libraic Cadastral Surveyors Association of Surveyors Malaysia AALSM  **** Latvian Lithuanian Association of Surveyors  Mali Ordre des Geometres-Topographes du Liban  Libraic Cadastral Surveyors Association of Froperty Valuers LTVA  ***** Latvian Latituanian Association of Surveyors  ********  Mongolia Mongolian Association of Godesy and Cartography MAGaC  Morocco Ordre National des Ingénieurs Géomètres-Topographes ONIGT  *****  Netherlands Geo-informatie Nederland GIN  New Zealand New Zealand Institution of Surveyors NZIS  ****  Nigeria Nigerian Institution of Surveyors NISI  ****  Nigeria Nigerian Institution of Surveyors NISI  ****  ****  Nigeria Nigerian Institution of Surveyors	Finland Suomen Maanmittausinsinöörien Liitto MIL		
Finland Maanmittausalan ammattikorkeakoulu- ja opistoteknisten Liitto MAKLI ry  MAKLI ry  France Ordre des Géomètres-Experts OGE  ****) France Association Française de Topographie AFT  Georgia Society of Professionals of Land Information Technologies  SPLIT  Germany DVW – Deutscher Verein für Vermessungswesen – Gesellschaft für Geodäsie, Geoinformation und Landmanagement  Ghana Ghana Institution of Surveyors GhIS  ****) Greece Technical Chamber of Greece TEE  *****) Greece Technical Chamber of Greece TEE  *****) Greece Hellenic Association of Rural and Surveying Engineers  HARSE  Hong Kong SAR, China The Hong Kong Institute of Surveyors HKIS  ****) Hong Kong SAR, China The Hong Kong Institution of Engineering  Surveyors HKInstES  Hungary Hungarian Society of Surveying, Mapping and Remote Sensing  MFITT  **** Iran, Islamic Republic Iranian Society of Surveyors ISS  ****) Iran, Islamic Republic Iranian Society of Surveyors SCS  Ireland The Society of Chartered Surveyors SCS  Ireland The Irish Institution of Surveyors IIS  Israel Association of Licensed Surveyors in Israel ALSI  Isapan Nippon Sokuryosha Renmei  (Japan Federation of Surveyors Kenya ISK  Kenya Institution Association of Surveyors  **** Latvia Latvian Association of Surveyors LMB  Lebanon Ordre des Géomètres-Topographes du Liban  Libuanian Libuanian Association of Property Valuers LTVA  **** Latvan Latvian Association of Property Valuers LTVA  **** Luxembourg Ordre Luxembourg des Géomètres OLG  Malaysia Association of Surveyors Malaysia AALSM  Mali Ordre des Geomètres-Topographes oNIGT  *** X  Mongolia Mongolian Association of Geodesy and Cartography MAGaC  Morocco Ordre National des Ingénieures Géomètres-Topographes ONIGT  X X  Nepal Nepal Institution of Chartered Surveyors  Netherlands Geo-informatic Nederland GIN  X X  Nepal Nepal Institution of Surveyors NZIS  **Noiler Association of Surveyors NZIS  **Noiler Association of		x	x
MAKLI ry France Ordre des Géomètres-Experts OGE  x x x  ****) France Association Française de Topographie AFT Georgia Society of Professionals of Land Information Technologies SPLIT Georgia Society of Professionals of Land Information Technologies SPLIT Germany DVW — Deutscher Verein für Vermessungswesen — Gesellschaft für Geodäsie, Geoinformation und Landmanagement x x  Ghana Ghana Institution of Surveyors GhIS x x  ****) Greece Technical Chamber of Greece TEE  ****) Greece Hellenic Association of Rural and Surveying Engineers HARSE Hong Kong SAR, China The Hong Kong Institute of Surveyors HKIS  ****) Hong Kong SAR, China The Hong Kong Institution of Engineering Surveyors HKInstES  Hungary Hungarian Society of Surveying, Mapping and Remote Sensing MFITT  Indonesia Ikatan Surveyor Indonesia ISI  ****) Iran, Islamic Republic Iranian Society of Surveyors ISS  ****) Iran, Islamic Republic Iranian Society of Surveyors SCS  Ireland The Irish Institution of Surveyors IIS  Israel Association of Licensed Surveyors in Israel ALSI  Israel Association of Licensed Surveyors in Israel ALSI  Israel The Land Surveyors Association of Jamaica LSAJ  Japan Nippon Sokuryosha Remmei (Japan Federation of Surveyors of Kenya ISK  Korea, Republic of Korea Confederation of Surveyors  x x  Kosovo Kosova Association of Surveyors LMB  Lebanon Ordre des Géomètres-Topographes du Liban  Lithuania Lithuanian Association of Property Valuers LTVA  x x  Lithuania Lithuanian Association of Property Valuers LTVA  x x  Luxembourg Ordre Luxembourg des Géomètres OLG  Malaysia Association of Authorised Land Surveyors Malaysia AALSM  x x  Mali Ordre des Geometres Experts du Mali OGE  Malayia Association of Chartered Surveyors  Netherlands Geo-informatic Nederland GIN  x x  Nepal Nepal Institution of Chartered Surveyors  Netherlands Geo-informatic Nederland GIN  x x  Nepal Nepal Institution of Surveyors Experts du Niger AGEN		A	A
France Ordre des Géomètres-Experts OGE  ****) France Association Française de Topographie AFT Georgia Society of Professionals of Land Information Technologies SPLIT Germany DVW — Deutscher Verein für Vermessungswesen — Gesellschaft für Geodäsie, Geoinformation und Landmanagement  ****		X	X
****) France Association Française de Topographie AFT  Georgia Society of Professionals of Land Information Technologies SPLIT  Germany DVW – Deutscher Verein für Vermessungswesen – Gesellschaft für Geodäsie, Geoinformation und Landmanagement  \$\frac{\text{Special}}{x} x x x \$  ****) Greece Technical Chamber of Greece TEE  ****) Greece Technical Chamber of Greece TEE  ****) Greece Hellenic Association of Rural and Surveying Engineers  HARSE  HARSE  HONG Kong SAR, China The Hong Kong Institute of Surveyors HKIS  ****) Hong Kong SAR, China The Hong Kong Institution of Engineering Surveyors HKINstES  Hungary Hungarian Society of Surveying, Mapping and Remote Sensing MFTTT  **** Indonesia Ikatan Surveyor Indonesia ISI  ****) Iran, Islamic Republic Iranian Society of Surveyors ISS  ****) Ireland The Society of Chartered Surveyors SCS  Ireland The Irish Institution of Surveyors IIS  Israel Association of Licensed Surveyors In Israel ALSI Italy Consiglio Nazionale Geometri e Geometri Laureati CNGeGL  *** Jamaica The Land Surveyors Association of Jamaica LSAJ  Japan Nippon Sokuryosha Renmei (Japan Federation of Surveyors of Kenya ISK  Korea, Republic of Korea Confederation of Surveyors  ****) Latvia Latvian Association of Surveyors  **** Latvia Latvian Association of Surveyors LMB  Lebanon Ordre des Géomètres-Topographes du Liban  Lithuania Lithuanian Association of Property Valuers LTVA  Lithuania Lithuanian Association of Property Valuers LTVA  Lithuania Lithuanian Association of Surveyors  Mali Ordre des Geomètres Experts du Mali OGE  Malta The Malta Institution of Surveyors  **** Association of Chartered Surveyors  Mongolia Mongolian Association of Geodesy and Cartography MAGaC  Mongolia Mongolia	•		
Georgia Society of Professionals of Land Information Technologies SPLIT  Germany DVW — Deutscher Verein für Vermessungswesen — Gesellschaft für Geodäsie, Geoinformation und Landmanagement  x  x  Ghana Ghana Institution of Surveyors GhIS  ****) Greece Technical Chamber of Greece TEE  ****) Greece Hellenic Association of Rural and Surveying Engineers  HARSE  Hong Kong SAR, China The Hong Kong Institute of Surveyors HKIS  ****) Hong Kong SAR, China The Hong Kong Institution of Engineering  Surveyors HKInstES  Hungary Hungarian Society of Surveying, Mapping and Remote Sensing  MFTTT  ****) Iran, Islamic Republic Iranian Society of Surveyors ISS  ****) Ireland The Society of Chartered Surveyors SCS  Ireland The Irish Institution of Surveyors IIS  Israel Association of Licensed Surveyors in Israel ALSI  Israel Association of Licensed Surveyors in Israel ALSI  Isapan Nippon Sokuryosha Remei  (Japan Federation of Surveyors JFS)  Kenya Institution of Surveyors of Kenya ISK  Korea, Republic of Korea Confederation of Surveyors  Kosovo Kosova Association of Surveyors  **** Latvia Latvian Associations of Surveyors LMB  Lebanon Ordre des Géomètres-Topographes du Liban  Lithuania Lithuanian Association of Property Valuers LTVA  *** Luxembourg Ordre Luxembourg des Géomètres OLG  Malta The Malta Institution of Surveyors Malaysia AALSM  *** Mali Ordre des Geometres Experts du Mali OGE  Malta The Malta Institution of Surveyors  Nongolia Mongolian Association of Geodesy and Cartography MAGaC  Morocco Ordre National des Ingénieurs Géometres-Topographes ONIGT  *** Nepal Nepal Institution of Chartered Surveyors  Netherlands Geo-informatic Nederland GiN  *** Niger Association des Géomètres Experts du Niger AGEN			
SPLIT Germany DVW – Deutscher Verein für Vermessungswesen – Gesellschaft für Geodäsie, Geoinformation und Landmanagement  x			
Germany DVW – Deutscher Verein für Vermessungswesen – Gesellschaft für Geodäsie, Geoinformation und Landmanagement x x x  *** Ghana Ghana Institution of Surveyors GhIS x x x  ****) Greece Technical Chamber of Greece TEE x x x  ****) Greece Hellenic Association of Rural and Surveying Engineers  HARSE x x  ***Hong Kong SAR, China The Hong Kong Institute of Surveyors HKIS x x  **** Hong Kong SAR, China The Hong Kong Institution of Engineering Surveyors HKInstES  Hungary Hungarian Society of Surveying, Mapping and Remote Sensing MFTTT x x x  Indonesia Ikatan Surveyor Indonesia ISI  ****) Iran, Islamic Republic Iranian Society of Surveyors ISS x x x  ****) Iran, Islamic Republic Iranian Society of Surveyors ISS x x x  ****) Ireland The Society of Chartered Surveyors SCS  Ireland The Irish Institution of Surveyors IIS  Israel Association of Licensed Surveyors in Israel ALSI x x Italy Consiglio Nazionale Geometri e Geometri Laureati CNGeGL x x x  Japan Nippon Sokuryosha Remnei (Japan Federation of Surveyors JFS) x x x  Kenya Institution of Surveyors of Kenya ISK x x x  Korea, Republic of Korea Confederation of Surveyors x  Kosovo Kosova Association of Surveyors LMB  Lebanon Ordre des Géomètres-Topographes du Liban x x x  Liberia Cadastral Surveyors Association of Surveyors LMA x x Luxembourg Ordre Luxembourg des Géomètres OLG  Malaysia Association of Surveyors Malaysia AALSM x x x x x x x x x x x x x x x x x x x			
für Geodäsie, Geoinformation und Landmanagement  Shana Ghana Institution of Surveyors GhIS  ****) Greece Technical Chamber of Greece TEE  ****) Greece Hellenic Association of Rural and Surveying Engineers  HARSE  Hong Kong SAR, China The Hong Kong Institute of Surveyors HKIS  ****) Hong Kong SAR, China The Hong Kong Institution of Engineering  Surveyors HKInstES  Hungary Hungarian Society of Surveying, Mapping and Remote Sensing  MFTTT  **** Iran, Islamic Republic Iranian Society of Surveyors ISS  ****) Ireland The Society of Chartered Surveyors SCS  Ireland The Irish Institution of Surveyors IIS  Srael Association of Licensed Surveyors in Israel ALSI  Italy Consiglio Nazionale Geometri e Geometri Laureati CNGeGL  *** Jamaica The Land Surveyors Association of Jamaica LSAJ  Japan Nippon Sokuryosha Renmei  (Japan Federation of Surveyors JFS)  *** Korea, Republic of Korea Confederation of Surveyors  **** Korea, Republic of Korea Confederation of Surveyors  **** Korea, Republic of Korea Confederation of Surveyors  Lebanon Ordre des Géomètres-Topographes du Liban  ****) Latvia Latvian Association of Property Valuers LTVA  Lithuania Lithuanian Association of Property Valuers LTVA  Lithuania Lithuanian Association of Property Valuers LTVA  Luxembourg Ordre Luxembourg des Géomètres OLG  Malaysia Association of Authorised Land Surveyors Malaysia AALSM  Mali Ordre des Geometres Experts du Mali OGE  Malaysia Association of Surveyors  Malta The Malta Institution of Surveyors  Malta The Malta Institution of Surveyors  Mongolia Mongolian Association of Geodesy and Cartography MAGaC  Morocco Ordre National des Ingénieurs Géometres-Topographes ONIGT  Nepal Nepal Institution of Chartered Surveyors NZIS  New Zealand New Zealand Institute of Surveyors NZIS  New Zealand New Zealand Institute of Surveyors NZIS  New Zealand New Geomètres Experts du Niger AGEN			
Ghana Ghana Institution of Surveyors GhIS  **** Greece Technical Chamber of Greece TEE  **** Greece Technical Chamber of Greece TEE  **** Greece Hellenic Association of Rural and Surveying Engineers  HARSE  *** Hong Kong SAR, China The Hong Kong Institute of Surveyors HKIS  **** Hong Kong SAR, China The Hong Kong Institution of Engineering  Surveyors HKInstES  *** Hungary Hungarian Society of Surveying, Mapping and Remote Sensing  MFTTT  *** Indonesia Ikatan Surveyor Indonesia ISI  ****) Iran, Islamic Republic Iranian Society of Surveyors ISS  ****) Iran, Islamic Republic Iranian Society of Surveyors SCS  Ireland The Irish Institution of Surveyors IIS  Israel Association of Licensed Surveyors in Israel ALSI  Israel Association of Licensed Surveyors in Israel ALSI  Israel Association of Surveyors Association of Jamaica LSAJ  Japan Nippon Sokuryosha Renmei  (Japan Federation of Surveyors JFS)  Kenya Institution of Surveyors JFS)  Kenya Institution of Surveyors Kenya ISK  Korea, Republic of Korea Confederation of Surveyors  ****) Latvia Latvian Association of Surveyors LMB  Lebanon Ordre des Géomètres-Topographes du Liban  Libuania Lithuanian Association of Property Valuers LTVA  x Lithuania Lithuanian Association of Property Valuers LTVA  x Luxembourg Ordre Luxembourg des Géomètres OLG  Malaysia Association of Authorised Land Surveyors Malaysia AALSM  Mali Ordre des Geometres Experts du Mali OGE  Malata The Malta Institution of Surveyors  Malta The Malta Institution of Geodesy and Cartography MAGaC  Morocco Ordre National des Ingénieurs Géometres-Topographes ONIGT  x x x  *** Netherlands Geo-informatic Nederland GIN  New Zealand New Zealand Institute of Surveyors NZIS  ** Noter Association des Géomètres Experts du Niger AGEN	,	X	X
***) Greece Technical Chamber of Greece TEE  ****) Greece Hellenic Association of Rural and Surveying Engineers  HARSE  ***HARSE  ***Hong Kong SAR, China The Hong Kong Institute of Surveyors HKIS  ****Hong Kong SAR, China The Hong Kong Institution of Engineering Surveyors HKInstES  ***Hungary Hungarian Society of Surveying, Mapping and Remote Sensing MFTTT  ***Indonesia Ikatan Surveyor Indonesia ISI  ****I Iran, Islamic Republic Iranian Society of Surveyors ISS  ****I Iran, Islamic Republic Iranian Society of Surveyors ISS  ****I Irand The Irish Institution of Surveyors IIS  Israel Association of Licensed Surveyors in Israel ALSI  Israel Association of Licensed Surveyors in Israel ALSI  Israel Association of Licensed Surveyors in Israel ALSI  Israel Association of Surveyors Association of Jamaica LSAJ  Japan Nippon Sokuryosha Renmei  (Japan Federation of Surveyors JFS)  Kenya Institution of Surveyors of Kenya ISK  Korea, Republic of Korea Confederation of Surveyors  ****Stativa Latvian Association of Surveyors LMB  Lebanon Ordre des Géomètres-Topographes du Liban  Lithuania Lithuanian Association of Surveyors LMA  Lithuania Lithuanian Association of Property Valuers LTVA  Luxembourg Ordre Luxembourg des Géomètres OLG  Malaysia Association of Authorised Land Surveyors Malaysia AALSM  Mali Ordre des Geometres Experts du Mali OGE  Malaysia Association of Authorised Land Surveyors Malaysia AALSM  Mali Ordre des Geometres Experts du Mali OGE  Malaysia Association of Chartered Surveyors  Mongolia Mongolian Association of Geodesy and Cartography MAGaC  Morocco Ordre National des Ingénieurs Géometres-Topographes ONIGT  Nepal Nepal Institution of Chartered Surveyors  Netherlands Geo-informatie Nederland GIN  New Zealand New Zealand Institute of Surveyors NZIS  * Notherlands Geo-informatie Nederland GIN  New Zealand New Zealand Institute of Surveyors NZIS  * Notherlands Geo-informatie Nederland GIN  New Zealand New Zealand Institute of Surveyors NZIS  * Notherlands Geo-informatie Nederland GIN  New Zealand New Zealand In			
###) Greece Hellenic Association of Rural and Surveying Engineers HARSE ## Hong Kong SAR, China The Hong Kong Institute of Surveyors HKIS ###) Hong Kong SAR, China The Hong Kong Institution of Engineering Surveyors HKInstES ### Hungary Hungarian Society of Surveying, Mapping and Remote Sensing MFTTT ### Iran, Islamic Republic Iranian Society of Surveyors ISS ### Iran, Islamic Republic Iranian Society of Surveyors ISS ### Iran, Islamic Republic Iranian Society of Surveyors ISS ### Iran, Islamic Republic Iranian Society of Surveyors ISS ### Iran, Islamic Republic Iranian Society of Surveyors ISS ### Iran, Islamic Republic Iranian Society of Surveyors ISS ### Iran, Islamic Republic Iranian Society of Surveyors ISS ### Iran, Islamic Republic Iranian Society of Surveyors ISS ### Iran, Islamic Republic Iranian Society of Surveyors ISS ### Iran, Islamic Republic Iranian Society of Surveyors ISS ### Iran, Islamic Republic Iranian Society of Surveyors IIS ### Iran, Islamic Republic Iranian Society of Surveyors IIS ### Iran, Islamic Republic Iranian Society of Surveyors IIS ### Iran, Islamic Republic Iranian Society of Surveyors IIS ### Iran, Islamic Republic Iranian Society of Surveyors IIS ### Iran, Islamic Republic Iranian Society of Surveyors ISS ### Iran, Islamic The Land Surveyors JESD ### Iran, Islamic Republic Iranian Society of Surveyors ISS ### Iran, Islamic The Iranian Irani		X	
HARSE Hong Kong SAR, China The Hong Kong Institute of Surveyors HKIS  **** Hong Kong SAR, China The Hong Kong Institution of Engineering Surveyors HKInstES  Hungary Hungarian Society of Surveying, Mapping and Remote Sensing MFTTT  **** Indonesia Ikatan Surveyor Indonesia ISI  ***** Iran, Islamic Republic Iranian Society of Surveyors ISS  ****) Ireland The Society of Chartered Surveyors SCS  Ireland The Irish Institution of Surveyors IIS  Israel Association of Licensed Surveyors in Israel ALSI  Israel Association of Licensed Surveyors in Israel ALSI  Japan Nippon Sokuryosha Renmei  (Japan Federation of Surveyors of Kenya ISK  Korea, Republic of Korea Confederation of Surveyors  **** Kosovo Kosova Association of Surveyors  **** Kosovo Kosova Association of Surveyors  **** Latvia Latvian Association of Surveyors LMB  Lebanon Ordre des Géomètres-Topographes du Liban  **Liburia Lithuanian Association of Property Valuers LTVA  **Lithuania Lithuanian Association of Surveyors Malaysia AALSM  *** Mali Ordre des Geometres Experts du Mali OGE  **Mongolia Mongolian Association of Geodesy and Cartography MAGaC  **Morocco Ordre National des Ingénieurs Géometres-Topographes ONIGT  **Nepal Nepal Institution of Chartered Surveyors  *** Nepal Nepal Institution of Chartered Surveyors  **** Netherlands Geo-informatic Nederland GIN  **** New Zealand Institute of Surveyors NZIS  **** Niger Association des Géomètres Experts du Niger AGEN	, ,		
Hong Kong SAR, China The Hong Kong Institute of Surveyors HKIS x x**) Hong Kong SAR, China The Hong Kong Institution of Engineering Surveyors HKInstES  Hungary Hungarian Society of Surveying, Mapping and Remote Sensing MFTTT x x x  Indonesia Ikatan Surveyor Indonesia ISI x***) Iran, Islamic Republic Iranian Society of Surveyors ISS x x x  ****) Iran, Islamic Republic Iranian Society of Surveyors ISS x x x  ****) Iraland The Society of Chartered Surveyors SCS  Ireland The Irish Institution of Surveyors IIS Israel ALSI x x x  Italy Consiglio Nazionale Geometri e Geometri Laureati CNGeGL x x x  Japan Nippon Sokuryosha Renmei (Japan Federation of Surveyors Association of Jamaica LSAJ  Japan Nippon Sokuryosha Renmei (Japan Federation of Surveyors of Kenya ISK x x x  Korea, Republic of Korea Confederation of Surveyors x  Kosovo Kosova Association of Surveyors LMB  Lebanon Ordre des Géomètres-Topographes du Liban x x x  Liberia Cadastral Surveyors Association of Liberia CASUAL  Lithuania Lithuanian Association of Surveyors LMA x x  Lithuania Lithuanian Association of Property Valuers LTVA x x x  Luxembourg Ordre Luxembourg des Géomètres OLG  Malaysia Association of Authorised Land Surveyors Malaysia AALSM x x  Mali Ordre des Geometres Experts du Mali OGE x x x  Mali Ordre des Geometres Experts du Mali OGE x x x  Mali Ordre des Geometres Experts du Mali OGE x x x  Mali The Malta Institution of Surveyors x  Nepal Nepal Institution of Chartered Surveyors NZIS x x  Nepal Nepal Institution of Chartered Surveyors NZIS x x  ***) Niger Association des Géomètres Experts du Niger AGEN		X	X
****) Hong Kong SAR, China The Hong Kong Institution of Engineering Surveyors HKInstES  Hungary Hungarian Society of Surveying, Mapping and Remote Sensing MFTTT  ***  Indonesia Ikatan Surveyor Indonesia ISI  ****) Iran, Islamic Republic Iranian Society of Surveyors ISS  ****) Iran, Islamic Republic Iranian Society of Surveyors ISS  ****) Ireland The Society of Chartered Surveyors SCS  Ireland The Irrish Institution of Surveyors IIS Israel Association of Licensed Surveyors in Israel ALSI  *** Italy Consiglio Nazionale Geometri e Geometri Laureati CNGeGL  *** X  Japan Nippon Sokuryosha Renmei (Japan Federation of Surveyors JFS)  ** Kenya Institution of Surveyors of Kenya ISK  *** Korea, Republic of Korea Confederation of Surveyors  *** X  *** Korea, Republic of Korea Confederation of Surveyors  *** Latvia Latvian Associations of Surveyors LMB  Lebanon Ordre des Géomètres-Topographes du Liban  Liberia Cadastral Surveyors Association of Liberia CASUAL  Lithuania Lithuanian Association of Surveyors LMA  ** Lithuania Lithuanian Association of Property Valuers LTVA  ** Luxembourg Ordre Luxembourg des Géomètres OLG  ** Mali Ordre des Geometres Experts du Mali OGE  ** Mali Ordre des Geometres Experts du Mali OGE  ** Mali Ordre National des Ingénieurs Géometres-Topographes ONIGT  ** X  ** Nepal Nepal Institution of Chartered Surveyors  ** Nepal Nepal Institution of Chartered Surveyors  ** Nepal Nepal Institution of Chartered Surveyors  ** New Zealand New Zealand Institute of Surveyors NZIS  ** New Zealand New Zealand Institute of Surveyors NZIS  ** Niger Association des Géomètres Experts du Niger AGEN	Hong Kong SAR, China The Hong Kong Institute of Surveyors HKIS	X	
Surveyors HKInstES  Hungary Hungarian Society of Surveying, Mapping and Remote Sensing MFTTT  *** Indonesia Ikatan Surveyor Indonesia ISI  ****) Iran, Islamic Republic Iranian Society of Surveyors ISS  ****) Ireland The Society of Chartered Surveyors SCS  Ireland The Irish Institution of Surveyors IIS  Israel Association of Licensed Surveyors in Israel ALSI  Israel Association of Licensed Surveyors in Israel ALSI  *** Italy Consiglio Nazionale Geometri e Geometri Laureati CNGeGL  *** X  Italy Consiglio Nazionale Geometri e Geometri Laureati CNGeGL  *** X  *** X  Italy Consiglio Nazionale Geometri Geometri Laureati CNGeGL  *** X  *** X  *** X  *** Kenya Institution of Surveyors Association of Jamaica LSAJ  Japan Nippon Sokuryosha Renmei  (Japan Federation of Surveyors JFS)  *** X  *** Kenya Institution of Surveyors of Kenya ISK  *** X  *** Korea, Republic of Korea Confederation of Surveyors  *** X  *** Korea, Republic of Korea Confederation of Surveyors  *** Latvia Latvian Association of Surveyors LMB  Lebanon Ordre des Géomètres-Topographes du Liban  *** X  *** Lithuania Lithuanian Association of Surveyors LMA  ** Lithuania Lithuanian Association of Property Valuers LTVA  ** Luxembourg Ordre Luxembourg des Géomètres OLG  ** Malaysia Association of Authorised Land Surveyors Malaysia AALSM  ** A  ** Mali Ordre des Geometres Experts du Mali OGE  ** A  ** A  ** Mali Ordre des Geometres Experts du Mali OGE  ** A  ** A  ** Mali Ordre des Geometres Experts du Mali OGE  ** A  ** A  ** A  ** Nengolia Mongolian Association of Geodesy and Cartography MAGaC  ** Morocco Ordre National des Ingénieurs Géometres-Topographes ONIGT  ** A  ** Nepal Nepal Institution of Chartered Surveyors  ** A  ** Neber Zealand New Zealand Institute of Surveyors NZIS  ** New Zealand New Zealand Institute of Surveyors NZIS  ** New Zealand New Zealand Institute of Surveyors NZIS			
Hungary Hungarian Society of Surveying, Mapping and Remote Sensing MFTTT  *** Indonesia Ikatan Surveyor Indonesia ISI  ****) Iran, Islamic Republic Iranian Society of Surveyors ISS  ****) Ireland The Society of Chartered Surveyors SCS  Ireland The Irish Institution of Surveyors IIS  Israel Association of Licensed Surveyors in Israel ALSI  Israel Association of Surveyors Association of Jamaica LSAJ  Japan Nippon Sokuryosha Renmei  (Japan Federation of Surveyors JFS)  ***  Kenya Institution of Surveyors of Kenya ISK  Korea, Republic of Korea Confederation of Surveyors  ***  Kosovo Kosova Association of Surveyors  ***  Istavia Latvian Association of Surveyors LMB  Lebanon Ordre des Géomètres-Topographes du Liban  Lithuania Lithuanian Association of Surveyors LMA  Lithuania Lithuanian Association of Surveyors LMA  Lithuania Lithuanian Association of Property Valuers LTVA  Luxembourg Ordre Luxembourg des Géomètres OLG  Malaysia Association of Authorised Land Surveyors Malaysia AALSM  Mali Ordre des Geometres Experts du Mali OGE  Malaysia Association of Surveyors  Mongolia Mongolian Association of Geodesy and Cartography MAGaC  Morocco Ordre National des Ingénieurs Géometres-Topographes ONIGT  Nepal Nepal Institution of Chartered Surveyors  Netherlands Geo-informatic Nederland GIN  **  New Zealand New Zealand Institute of Surveyors NZIS  **  New Zealand New Zealand Institute of Surveyors NZIS  **  New Zealand New Zealand Institute of Surveyors NZIS  **  Niger Association des Géomètres Experts du Niger AGEN			
MFTTT  Indonesia Ikatan Surveyor Indonesia ISI  ****) Iran, Islamic Republic Iranian Society of Surveyors ISS  ***) Ireland The Society of Chartered Surveyors SCS  Ireland The Irish Institution of Surveyors IIS  Israel Association of Licensed Surveyors in Israel ALSI  Israel			
***) Iran, Islamic Republic Iranian Society of Surveyors ISS  ****) Ireland The Society of Chartered Surveyors SCS  Ireland The Irish Institution of Surveyors IIS  Israel Association of Licensed Surveyors in Israel ALSI  Italy Consiglio Nazionale Geometri e Geometri Laureati CNGeGL  ***  Italy Consiglio Nazionale Geometri e Geometri Laureati CNGeGL  **  **  **  Italy Consiglio Nazionale Geometri e Geometri Laureati CNGeGL  **  **  **  Italy Consiglio Nazionale Geometri e Geometri Laureati CNGeGL  **  **  **  **  **  **  **  **  **		X	X
***) Iran, Islamic Republic Iranian Society of Surveyors ISS  ****) Ireland The Society of Chartered Surveyors SCS  Ireland The Irish Institution of Surveyors IIS  Israel Association of Licensed Surveyors in Israel ALSI  Italy Consiglio Nazionale Geometri e Geometri Laureati CNGeGL  ***  Italy Consiglio Nazionale Geometri e Geometri Laureati CNGeGL  **  **  **  Italy Consiglio Nazionale Geometri e Geometri Laureati CNGeGL  **  **  **  Italy Consiglio Nazionale Geometri e Geometri Laureati CNGeGL  **  **  **  **  **  **  **  **  **	Indonesia Ikatan Surveyor Indonesia ISI		
Ireland The Irish Institution of Surveyors IIS  Israel Association of Licensed Surveyors in Israel ALSI x x  Italy Consiglio Nazionale Geometri e Geometri Laureati CNGeGL x x  Jamaica The Land Surveyors Association of Jamaica LSAJ  Japan Nippon Sokuryosha Renmei (Japan Federation of Surveyors JFS) x x  Kenya Institution of Surveyors of Kenya ISK x x  Korea, Republic of Korea Confederation of Surveyors x  Kosovo Kosova Association of Surveyors x  ****) Latvia Latvian Association of Surveyors LMB  Lebanon Ordre des Géomètres-Topographes du Liban x x  Liberia Cadastral Surveyors Association of Liberia CASUAL  Lithuania Lithuanian Association of Surveyors LMA  Lithuania Lithuanian Association of Property Valuers LTVA x x  Luxembourg Ordre Luxembourg des Géomètres OLG  Malaysia Association of Authorised Land Surveyors Malaysia AALSM x x  Mali Ordre des Geometres Experts du Mali OGE x x x  Mongolia Mongolian Association of Geodesy and Cartography MAGaC  Morocco Ordre National des Ingénieurs Géometres-Topographes ONIGT x x  Nepal Nepal Institution of Chartered Surveyors  Netherlands Geo-informatie Nederland GIN x x  New Zealand New Zealand Institute of Surveyors NZIS x x  * Niger Association des Géomètres Experts du Niger AGEN		X	Х
Israel Association of Licensed Surveyors in Israel ALSI x x   Italy Consiglio Nazionale Geometri e Geometri Laureati CNGeGL x x   Jamaica The Land Surveyors Association of Jamaica LSAJ   Japan Nippon Sokuryosha Renmei (Japan Federation of Surveyors JFS) x x   X   Kenya Institution of Surveyors of Kenya ISK   X   X   Korea, Republic of Korea Confederation of Surveyors   x   Kosovo Kosovo Association of Surveyors   LMB   Lebanon Ordre des Géomètres-Topographes du Liban   x   x   Liberia Cadastral Surveyors Association of Surveyors LMA   Lithuania Lithuanian Association of Surveyors LMA   x   Lithuania Lithuanian Association of Property Valuers LTVA   x   x   Luxembourg Ordre Luxembourg des Géomètres OLG   Malaysia Association of Authorised Land Surveyors Malaysia AALSM   x   x   Mali Ordre des Geometres Experts du Mali OGE   x   x   x   Malta The Malta Institution of Surveyors   x   x   x   Mongolia Mongolian Association of Geodesy and Cartography MAGaC   Morocco Ordre National des Ingénieurs Géometres-Topographes ONIGT   x   x   x   Nepal Nepal Institution of Chartered Surveyors NZIS   x   x   x   New Zealand New Zealand Institute of Surveyors NZIS   x   x   x   Niger Association des Géomètres Experts du Niger AGEN   x   x   x   x   x   x   x   x   x	***) Ireland The Society of Chartered Surveyors SCS		
Israel Association of Licensed Surveyors in Israel ALSI x x   Italy Consiglio Nazionale Geometri e Geometri Laureati CNGeGL x x   Jamaica The Land Surveyors Association of Jamaica LSAJ   Japan Nippon Sokuryosha Renmei (Japan Federation of Surveyors JFS) x x   X   Kenya Institution of Surveyors of Kenya ISK   X   X   Korea, Republic of Korea Confederation of Surveyors   x   Kosovo Kosovo Association of Surveyors   LMB   Lebanon Ordre des Géomètres-Topographes du Liban   x   x   Liberia Cadastral Surveyors Association of Surveyors LMA   Lithuania Lithuanian Association of Surveyors LMA   x   Lithuania Lithuanian Association of Property Valuers LTVA   x   x   Luxembourg Ordre Luxembourg des Géomètres OLG   Malaysia Association of Authorised Land Surveyors Malaysia AALSM   x   x   Mali Ordre des Geometres Experts du Mali OGE   x   x   x   Malta The Malta Institution of Surveyors   x   x   x   Mongolia Mongolian Association of Geodesy and Cartography MAGaC   Morocco Ordre National des Ingénieurs Géometres-Topographes ONIGT   x   x   x   Nepal Nepal Institution of Chartered Surveyors NZIS   x   x   x   New Zealand New Zealand Institute of Surveyors NZIS   x   x   x   Niger Association des Géomètres Experts du Niger AGEN   x   x   x   x   x   x   x   x   x	Ireland The Irish Institution of Surveyors IIS		
Italy Consiglio Nazionale Geometri e Geometri Laureati CNGeGL       x       x         Jamaica The Land Surveyors Association of Jamaica LSAJ       3         Japan Nippon Sokuryosha Renmei       (Japan Federation of Surveyors JFS)       x       x         Kenya Institution of Surveyors of Kenya ISK       x       x         Korea, Republic of Korea Confederation of Surveyors       x       x         Kosovo Kosova Association of Surveyors       x       x         ****) Latvia Latvian Association of Surveyors LMB       x       x         Lebanon Ordre des Géomètres-Topographes du Liban       x       x         Liberia Cadastral Surveyors Association of Surveyors LMA       x       x         Lithuania Lithuanian Association of Surveyors LMA       x       x         Lithuania Lithuanian Association of Property Valuers LTVA       x       x         Luxembourg Ordre Luxembourg des Géomètres OLG       Malaysia Association of Authorised Land Surveyors Malaysia AALSM       x       x         Mali Ordre des Geometres Experts du Mali OGE       x       x       x         Mala The Malta Institution of Surveyors       x       x       x         Mongolia Mongolian Association of Geodesy and Cartography MAGaC       Morocco Ordre National des Ingénieurs Géometres-Topographes ONIGT       x       x         Nepal Nepal Institution		X	Х
Japan Nippon Sokuryosha Renmei (Japan Federation of Surveyors JFS) x x Kenya Institution of Surveyors of Kenya ISK x x Korea, Republic of Korea Confederation of Surveyors x Kosovo Kosova Association of Surveyors x  ***) Latvia Latvian Associations of Surveyors LMB Lebanon Ordre des Géomètres-Topographes du Liban x x Liberia Cadastral Surveyors Association of Liberia CASUAL Lithuania Lithuanian Association of Surveyors LMA x Lithuania Lithuanian Association of Property Valuers LTVA x x Luxembourg Ordre Luxembourg des Géomètres OLG Malaysia Association of Authorised Land Surveyors Malaysia AALSM x Mali Ordre des Geometres Experts du Mali OGE x x Malta The Malta Institution of Surveyors x x Mongolia Mongolian Association of Geodesy and Cartography MAGaC Morocco Ordre National des Ingénieurs Géometres-Topographes ONIGT x x Nepal Nepal Institution of Chartered Surveyors x Netherlands Geo-informatie Nederland GIN x x New Zealand New Zealand Institute of Surveyors NZIS x x *) Niger Association des Géomètres Experts du Niger AGEN		X	Х
(Japan Federation of Surveyors JFS)	Jamaica The Land Surveyors Association of Jamaica LSAJ		
Kenya Institution of Surveyors of Kenya ISKxxKorea, Republic of Korea Confederation of SurveyorsxKosovo Kosova Association of Surveyorsx****) Latvia Latvian Associations of Surveyors LMBxLebanon Ordre des Géomètres-Topographes du LibanxLiberia Cadastral Surveyors Association of Liberia CASUALxLithuania Lithuanian Association of Surveyors LMAxLuxembourg Ordre Luxembourg des Géomètres OLGxMalaysia Association of Authorised Land Surveyors Malaysia AALSMxMali Ordre des Geometres Experts du Mali OGExMalta The Malta Institution of SurveyorsxMongolia Mongolian Association of Geodesy and Cartography MAGaCMorocco Ordre National des Ingénieurs Géometres-Topographes ONIGTxNepal Nepal Institution of Chartered SurveyorsxNetherlands Geo-informatie Nederland GINxxNew Zealand New Zealand Institute of Surveyors NZISxx*) Niger Association des Géomètres Experts du Niger AGEN	Japan Nippon Sokuryosha Renmei		
Korea, Republic of Korea Confederation of Surveyors  Kosovo Kosova Association of Surveyors  ***) Latvia Latvian Associations of Surveyors LMB  Lebanon Ordre des Géomètres-Topographes du Liban  Liberia Cadastral Surveyors Association of Liberia CASUAL  Lithuania Lithuanian Association of Surveyors LMA  Lithuania Lithuanian Association of Property Valuers LTVA  Luxembourg Ordre Luxembourg des Géomètres OLG  Malaysia Association of Authorised Land Surveyors Malaysia AALSM  Mali Ordre des Geometres Experts du Mali OGE  X  Malta The Malta Institution of Surveyors  X  Mongolia Mongolian Association of Geodesy and Cartography MAGaC  Morocco Ordre National des Ingénieurs Géometres-Topographes ONIGT  X  Nepal Nepal Institution of Chartered Surveyors  X  Netherlands Geo-informatie Nederland GIN  X  X  New Zealand New Zealand Institute of Surveyors NZIS  *) Niger Association des Géomètres Experts du Niger AGEN	(Japan Federation of Surveyors JFS)	X	X
Kosovo Kosova Association of Surveyors       x         ****) Latvia Latvian Associations of Surveyors LMB       x         Lebanon Ordre des Géomètres-Topographes du Liban       x         Liberia Cadastral Surveyors Association of Liberia CASUAL       x         Lithuania Lithuanian Association of Surveyors LMA       x         Lithuania Lithuanian Association of Property Valuers LTVA       x         Luxembourg Ordre Luxembourg des Géomètres OLG       x         Malaysia Association of Authorised Land Surveyors Malaysia AALSM       x         Mali Ordre des Geometres Experts du Mali OGE       x         Malta The Malta Institution of Surveyors       x         Mongolia Mongolian Association of Geodesy and Cartography MAGaC         Morocco Ordre National des Ingénieurs Géometres-Topographes ONIGT       x         Nepal Nepal Institution of Chartered Surveyors       x         Netherlands Geo-informatic Nederland GIN       x         New Zealand New Zealand Institute of Surveyors NZIS       x         *) Niger Association des Géomètres Experts du Niger AGEN	Kenya Institution of Surveyors of Kenya ISK	X	X
****) Latvia Latvian Associations of Surveyors LMB  Lebanon Ordre des Géomètres-Topographes du Liban  Liberia Cadastral Surveyors Association of Liberia CASUAL  Lithuania Lithuanian Association of Surveyors LMA  Lithuania Lithuanian Association of Property Valuers LTVA  Luxembourg Ordre Luxembourg des Géomètres OLG  Malaysia Association of Authorised Land Surveyors Malaysia AALSM  Mali Ordre des Geometres Experts du Mali OGE  X  Malta The Malta Institution of Surveyors  X  Mongolia Mongolian Association of Geodesy and Cartography MAGaC  Morocco Ordre National des Ingénieurs Géometres-Topographes ONIGT  Nepal Nepal Institution of Chartered Surveyors  X  Netherlands Geo-informatie Nederland GIN  New Zealand New Zealand Institute of Surveyors NZIS  * Niger Association des Géomètres Experts du Niger AGEN	Korea, Republic of Korea Confederation of Surveyors	X	
Lebanon Ordre des Géomètres-Topographes du LibanxxLiberia Cadastral Surveyors Association of Liberia CASUALxLithuania Lithuanian Association of Surveyors LMAxLithuania Lithuanian Association of Property Valuers LTVAxLuxembourg Ordre Luxembourg des Géomètres OLGxMalaysia Association of Authorised Land Surveyors Malaysia AALSMxMali Ordre des Geometres Experts du Mali OGExxMalta The Malta Institution of SurveyorsxxMongolia Mongolian Association of Geodesy and Cartography MAGaCMorocco Ordre National des Ingénieurs Géometres-Topographes ONIGTxxNepal Nepal Institution of Chartered SurveyorsxxNetherlands Geo-informatie Nederland GINxxNew Zealand New Zealand Institute of Surveyors NZISxx*) Niger Association des Géomètres Experts du Niger AGEN	Kosovo Kosova Association of Surveyors		X
Liberia Cadastral Surveyors Association of Liberia CASUAL  Lithuania Lithuanian Association of Surveyors LMA  Lithuania Lithuanian Association of Property Valuers LTVA  Luxembourg Ordre Luxembourg des Géomètres OLG  Malaysia Association of Authorised Land Surveyors Malaysia AALSM  Mali Ordre des Geometres Experts du Mali OGE  Malta The Malta Institution of Surveyors  Mongolia Mongolian Association of Geodesy and Cartography MAGaC  Morocco Ordre National des Ingénieurs Géometres-Topographes ONIGT  Nepal Nepal Institution of Chartered Surveyors  Netherlands Geo-informatie Nederland GIN  New Zealand New Zealand Institute of Surveyors NZIS  * Niger Association des Géomètres Experts du Niger AGEN	***) Latvia Latvian Associations of Surveyors LMB		
Lithuania Lithuanian Association of Surveyors LMA  Lithuania Lithuanian Association of Property Valuers LTVA  Luxembourg Ordre Luxembourg des Géomètres OLG  Malaysia Association of Authorised Land Surveyors Malaysia AALSM  Mali Ordre des Geometres Experts du Mali OGE  Malta The Malta Institution of Surveyors  Mongolia Mongolian Association of Geodesy and Cartography MAGaC  Morocco Ordre National des Ingénieurs Géometres-Topographes ONIGT  Nepal Nepal Institution of Chartered Surveyors  Netherlands Geo-informatie Nederland GIN  New Zealand New Zealand Institute of Surveyors NZIS  Niger Association des Géomètres Experts du Niger AGEN	Lebanon Ordre des Géomètres-Topographes du Liban	X	X
Lithuania Lithuanian Association of Property Valuers LTVA  Luxembourg Ordre Luxembourg des Géomètres OLG  Malaysia Association of Authorised Land Surveyors Malaysia AALSM  Mali Ordre des Geometres Experts du Mali OGE  Malta The Malta Institution of Surveyors  Mongolia Mongolian Association of Geodesy and Cartography MAGaC  Morocco Ordre National des Ingénieurs Géometres-Topographes ONIGT  Nepal Nepal Institution of Chartered Surveyors  Netherlands Geo-informatie Nederland GIN  New Zealand New Zealand Institute of Surveyors NZIS  Niger Association des Géomètres Experts du Niger AGEN	Liberia Cadastral Surveyors Association of Liberia CASUAL		
Luxembourg Ordre Luxembourg des Géomètres OLGMalaysia Association of Authorised Land Surveyors Malaysia AALSMxMali Ordre des Geometres Experts du Mali OGExxMalta The Malta Institution of SurveyorsxxMongolia Mongolian Association of Geodesy and Cartography MAGaCxxMorocco Ordre National des Ingénieurs Géometres-Topographes ONIGTxxNepal Nepal Institution of Chartered SurveyorsxxNetherlands Geo-informatie Nederland GINxxNew Zealand New Zealand Institute of Surveyors NZISxx*) Niger Association des Géomètres Experts du Niger AGEN	Lithuania Lithuanian Association of Surveyors LMA	X	
Malaysia Association of Authorised Land Surveyors Malaysia AALSMxxMali Ordre des Geometres Experts du Mali OGExxMalta The Malta Institution of SurveyorsxxMongolia Mongolian Association of Geodesy and Cartography MAGaCMorocco Ordre National des Ingénieurs Géometres-Topographes ONIGTxxNepal Nepal Institution of Chartered SurveyorsxxNetherlands Geo-informatie Nederland GINxxNew Zealand New Zealand Institute of Surveyors NZISxx*) Niger Association des Géomètres Experts du Niger AGEN	Lithuania Lithuanian Association of Property Valuers LTVA	X	X
Mali Ordre des Geometres Experts du Mali OGE       x       x         Malta The Malta Institution of Surveyors       x       x         Mongolia Mongolian Association of Geodesy and Cartography MAGaC       x       x         Morocco Ordre National des Ingénieurs Géometres-Topographes ONIGT       x       x         Nepal Nepal Institution of Chartered Surveyors       x       x         Netherlands Geo-informatie Nederland GIN       x       x         New Zealand New Zealand Institute of Surveyors NZIS       x       x         *) Niger Association des Géomètres Experts du Niger AGEN       x       x	Luxembourg Ordre Luxembourg des Géomètres OLG		
Malta The Malta Institution of SurveyorsxxMongolia Mongolian Association of Geodesy and Cartography MAGaCxxMorocco Ordre National des Ingénieurs Géometres-Topographes ONIGTxxNepal Nepal Institution of Chartered SurveyorsxxNetherlands Geo-informatie Nederland GINxxNew Zealand New Zealand Institute of Surveyors NZISxx*) Niger Association des Géomètres Experts du Niger AGENx	Malaysia Association of Authorised Land Surveyors Malaysia AALSM	X	X
Mongolia Mongolian Association of Geodesy and Cartography MAGaC         Morocco Ordre National des Ingénieurs Géometres-Topographes ONIGT       x       x         Nepal Nepal Institution of Chartered Surveyors       x       x         Netherlands Geo-informatie Nederland GIN       x       x         New Zealand New Zealand Institute of Surveyors NZIS       x       x         *) Niger Association des Géomètres Experts du Niger AGEN	Mali Ordre des Geometres Experts du Mali OGE	X	X
Morocco Ordre National des Ingénieurs Géometres-Topographes ONIGT       x       x         Nepal Nepal Institution of Chartered Surveyors       x         Netherlands Geo-informatie Nederland GIN       x       x         New Zealand New Zealand Institute of Surveyors NZIS       x       x         *) Niger Association des Géomètres Experts du Niger AGEN	·	X	X
Nepal Nepal Institution of Chartered Surveyors       x         Netherlands Geo-informatie Nederland GIN       x       x         New Zealand New Zealand Institute of Surveyors NZIS       x       x         *) Niger Association des Géomètres Experts du Niger AGEN			
Netherlands Geo-informatie Nederland GIN       x       x         New Zealand New Zealand Institute of Surveyors NZIS       x       x         *) Niger Association des Géomètres Experts du Niger AGEN		X	X
New Zealand New Zealand Institute of Surveyors NZIS       x       x         *) Niger Association des Géomètres Experts du Niger AGEN		X	
*) Niger Association des Géomètres Experts du Niger AGEN		X	X
		X	X
Nigerian Institution of Surveyors NIS x x			
	Nigeria Nigerian Institution of Surveyors NIS	X	X

Nigeria The Nigerian Institute of Quantity Surveyors NIQS		X
Nigeria Nigerian Institution of Estate Surveyors and Valuers NIESV		
Norway Norges Jordskiftekandidatforening NJKF, faglig gruppe af Tekna		
and GeoForum	X	X
Palestinian Authority Licensed Surveyors Association in Palestine		
Papua New Guinea Association of Surveyors of Papua New Guinea		
ASPGN		
***) <b>Philippines</b> Geodetic Engineers of the Philippines, Inc.		
Poland Stowarzyszenie Geodetow Polskich SGP		
Association of Polish Surveyors	X	
Portugal Ordem dos Engenheiros, Colégio de Engenharia Geografica		
ORDENG		
Order of Engineers - College of Geographical Engineering	X	X
***) <b>Puerto Rico, USA</b> Colegio de Ingenieros y Agrimensores de Puerto Rico		
CIAPR		
College of Engineers and Land Surveyors of Puerto Rico		
Romania Union of Romanian Geodesy	X	X
Romania Romanian Association of Private Surveyors APCGCR	X	X
Russian Federation Federal Service of State Registration, Cadastre and		
Cartography (Rosreestr)	X	
**) Russian Federation NP Cadastral Engineers	X	X
Senegal Ordre National des Geomètrés Experts du Senegal (ONGES)	X	X
Serbia Union of Surveying Engineers of Serbia	X	Х
Slovak Republic Slovak Union of Surveyors and Cartographers		
Slovak Republic Chamber of Surveyors and Cartographers KGK	X	X
Slovenia Association of Surveyors of Slovenia ZGS		
South Africa South African Council for Professional and Technical		
Surveyors PLATO	X	X
Spain Colegio Oficial de Ingenieros Técnicos en Topografía	X	X
***) Sri Lanka Surveyors' Institute of Sri Lanka	X	
Sweden Association for Chartered Surveying, Property Evaluation and		
Transactions – ASPECT	X	X
Switzerland geosuisse - Swiss Society of Geomatics and		
Landmanagement	X	X
***) Syria Order of Syrian Engineers and Architects OSEA		
Togo Ordre des Géomètres du Togo OGT		
Trinidad and Tobago Institute of Surveyors of Trinidad and Tobago	X	X
Tunisia Association Nationale des Ingenieurs Géomètres-Experts		
Tunisiens ANIGET		
***) Turkey TMMOB Chamber of Surveying Engineers of Turkey	X	X
***) Ukraine Ukrainian Society of Geodesy and Cartography		
United Kingdom The Royal Institution of Chartered Surveyors RICS	X	X
United Kingdom Chartered Institution of Civil Engineering Surveyors		
ICES	X	X
United States of America. American Congress on Surveying and		
Mapping ACSM	X	X
United States of America The Appraisal Institute AI		

Uruguay Asociacion de Agrimensores del Uruguay	X	X
Vietnam Association of Geodesy, Cartography and Remote Sensing		
VGCR		
Zimbabwe Survey Institute of Zimbabwe SIZ		
*) expelled 6 May 2012		
**) membership approved 6 May 2012		
***) no voting right 10 May 2012		
71 different associations present either 6 or 10 May. 58 able to vote during the	66/107	65/104
elections.  AFFILIATES	66/107	65/104
Afghanistan (Afghan Land Consulting Organization, ALCO)		
Afghanistan (Afghanistan Information Management Services, AIMS)		
Australia and New Zealand (ANZLIC)		
<b>Belgium</b> (General Administration of the Patrimonial Documentation)	X	X
Brunei Darussalam (Survey Department)		
Cambodia (Ministry of Land Management, Urban Planning and		
Construction)		
Chile (Servicio Hidrográfico y Oceanográfico de la Armada de Chile)	X	X
China P. R. (China Land Surveying and Planning Institute)	X	X
Colombia (Instituto Geográfico Agustin Codazzi, IGAC)		
Colombia (Alcaldia Mayor de Bogotá DC)		
Croatia (State Geodetic Administration of Republic of Croatia, DGU)	X	X
Cyprus (Lands and Surveys Department)	X	X
<b>Denmark</b> (National Survey and Cadastre, Denmark)	A	21
Fiji (Ministry of Lands and Mineral Resources)		
Finland (National Land Survey of Finland)		
Hungary (Institute of Geodesy, Cartography and Remote Sensing, FÖMI)	X	X
Iceland (The Land Registry of Iceland)		X
Iran (National Cartographic Center)		
	X	X
Iraq, Republic of (General Directorate for Surveying, Ministry of Water		
Resources)		
Israel (Survey of Israel)		X
Italy (Italian Society of Photogrammetry and Topography, SIFET)	X	
Jordan (Department of Lands & Survey)		
Lao People's Democratic Republic (National Geographic Department)		X
Macedonia (FYROM) (State Authority for Geodetic Works)		
Mexico (National Institute of Statistics, Geography and Informatics,		
INEGI)		
Moldova (Agency for Land Administration and Cadastre of Republic of		
Moldova)		X
Mongolia (Administration of Land Affairs, Geodesy & Cartography)		
Namibia (Office of the Surveyor General)	X	
Nepal (Survey Department, Government of Nepal)	X	
Netherlands (Cadastre, Land Registry and Mapping Agency)	X	X
Norway (Norwegian Mapping and Cadastre Authority)	X	43.
Romania (National Agency for Cadastre and Land Administration)	Λ	
Russian Federation (Siberian State Academy of Geodesy)		
Nussian Federation (Stochan State Academy of Geodesy)		

Rwanda (Ministry of Lands, Resettlement and Environment)		
Saudi Arabia, Kingdom of (Ministry of Municipal and Rural Affairs)		
Sri Lanka (Survey Department, Sri Lanka)	X	
Sweden (Lantmäteriet)	X	X
Switzerland (Swiss Federal Office of Topography, swisstopo)	X	X
United Arab Emirates (Surveying Department, Dubai)		
USA (NOAA, National Geodetic Survey)	X	
USA (Cadastral Survey Bureau of Land Management, Dept. of the Interior,		
BLM)		
	16/41	14/41
<u>CORRESPONDENTS</u>		
Bahrain		
Bhutan		
Eritrea		
Gabon		
India		
Lesotho		
Madagascar		
Peru		
Saint Lucia, WI		
Tanzania (Zanzibar)		
Thailand		
Tonga		
Tunisia		
Tuvalu		
	0/14	0/14
ACADEMIC MEMBERS		
Australia The University of Melbourne	X	X
Australia RMIT University		
Australia University of New South Wales		
Australia University of Southern Queensland		
Australia University of Technology Sydney	X	х
Austria BOKU, Vienna	Α	A
Bahrain Arabian Gulf University		
Belgium University of Applied Sciences Kaho Sint-Lieven		
Belgium ECAM - Haute Ecole Leonard de Vinci, Département		
Construction		
Belgium University of Liege, Unit of Geomatics		
**) <b>Belgium</b> Hogere Zeevaartschool, Institute for Hydrography	v	v
Botswana University of Botswana	X	X
Brazil UNISINOS		
Canada University of Calgary  Canada University of New Proposity	X	X
Canada Universitý of New Brunswick		
Canada Université Laval	X	X
Chile Universidad de Concepcion  Chine Require University of Chine School of Public Administration		
China Renmin University of China, School of Public Administration		
China The University of Nottingham Ningbo China		X

Colombia Universidad Distrital, Facultad de Ingenieria		
Colombia Universidad Distrital, Facultad del Medio Ambiente y Recursos		
Naturales		
Croatia University of Zagreb		
Cyprus Neapolis University Pafos	X	X
Czech Republic Brno University of Technology		
Denmark Aalborg University	X	X
Egypt National Water Research Center	X	Х
Egypt National Research Institute of Astronomy & Geophysics		
<b>Ethiopia</b> Institute of Land Administration, Bahir Dar University		
Finland Aalto University School of Science and Technology	X	Х
Finland Helsinki Metropolia University of Applied Sciences		
France Ecole Supérieure des Géomètres et Topographes		
Germany Technische Universität München		
Germany Anhalt University of Applied Sciences		
Germany Technische Universität Berlin	X	X
Germany Center for Soil Protection and Land Use Policy		
Ghana University of Mines and Technology (UMaT)	X	X
Greece National Technical University of Athens NTUA	X	X
Hong Kong SAR, China The Hong Kong Polytechnic University		
Hungary University of West Hungary	X	
Ireland Dublin Institute of Technology		
Israel Technion – Israel Institute of Technology	X	X
Jamaica University of Technology Jamaica		74
<b>Kazakhstan</b> East Kazakhstan State Technical University		
**) <b>Kazakhstan</b> Kazakh National Technical University after K. I. Satpaev		
Kosovo University of Prishtina		
Latvia Riga Technical University		
**) <b>Lebanon</b> Lebanese Canadian University	X	X
Malaysia Universiti Teknologi Malaysia, Department of Geomatics		A
Engineering	X	
Mexico Universidad Autónoma de Nuevo León		
Morocco IAV, Institut Agronomique et Vétérinaire Hassan II	X	X
Nepal Land Management Training Centre	A	Λ
Netherlands ITC International Institute for Geo-Information Science and		
Earth Observation	v	v
Netherlands, UNIGIS International Association	X	X
New Zealand University of Otago	X	v
Nigeria University of Lagos	X	X
Nigeria Nnamdi Azkiwe University		X
Nigeria Abia State Polytechnic		X
Norway Norwegian University of Life Sciences, Department of	X	X
Mathematical Sciences and Technology		
Norway Bergen University College		
	X	X
Oceania University of the South Pacific  Palestine Authority Palestine Polytechnic University		
Palestine Authority Palestine Polytechnic University  Poland Agricultural University of Krakovy		
Poland Agricultural University of Krakow		

Puerto Rico, USA Universidad de Puerto Rico		
Puerto Rico, USA Universidad de Puerto Rico  Puerto Rico, USA Polytechnic University of Puerto Rico		
Romania 1 Decembrie 1918 University of Alba Iulia		
Russian Federation Moscow State University of Geodesy and		
Cartography, Economic and Land Management		
Russian Federation State University of Land Use Planning		
Saudi Arabia "TECRS" The Environmental Center of Remote Sensing	X	X
Serbia University of Novi Sad, Faculty of Technical Sciences	_	
Singapore National University of Singapore	_	
Slovenia University of Ljubljana		
South Africa University of Cape Town		
Spain Universidad Politécnica de Madrid	_	
*) Spain Universidade de Santiago de Compostela		
**) Spain Universidad de Jaen	X	X
Sweden Lund University LTH		
Sweden Royal Institute of Technology		
Switzerland University of Applied Sciences Northwestern Switzerland		
Turkey Istanbul Technical University		
Turkey Zonguldak Karaelmas University		
Uganda Makerere University	X	X
United Kingdom Kingston University		
*) United Kingdom Newcastle University		
United Kingdom The University of Nottingham	X	X
United Kingdom Oxford Brookes University		
United Kingdom Reading University		
United Kingdom Sheffield Hallam University		
United Kingdom University of the West of England		
USA New Mexico State University	X	X
USA Texas A&M University – Corpus Christi		
USA University of Houston		
West Indies University of the West Indies		
	27/89	27/90
CORPORATE MEMBERS		
Platinum level		
Bentley Systems		
Environmental Systems Research Institute, Inc. (ESRI)	X	X
Leica Geosystems AG		
Trimble Navigation Ltd.	X	X
Silver level		
Ashtech		
COWI A/S		
FARO	X	X
Geoweb S.p.A.	X	X
•		
Grontmij nv		l .
Grontmij nv Hi-Target Survey Instruments Company Ltd		

Bronze level  AED-SICAD Aktiengesellschaft  GIM International – Geomares Publishing  X  IGN France International  KQ Geo Technologies  X  Mason Land Surveys Limited  SEPRET (Société des Etudes de Projets et Réalisation des Travaux)  Basic level  Derinsu Underwater Engineering Ltd.  Global Survey  Thomson-Reuters  Regional level  Cameroon Engineering  X  Concord Surveying Works Co.  Coordinates Magazines  Geo:connexion  Institut Cartogràfic de Catalunya  ORBITS Engineering Firm	X X X
GIM International – Geomares Publishing  IGN France International  KQ Geo Technologies  Mason Land Surveys Limited  SEPRET (Société des Etudes de Projets et Réalisation des Travaux)  Basic level  Derinsu Underwater Engineering Ltd.  Global Survey  Thomson-Reuters  Regional level  Cameroon Engineering  x  Concord Surveying Works Co.  Coordinates Magazines  Geo:connexion  Institut Cartogràfic de Catalunya  ORBITS Engineering Firm	X
IGN France International  KQ Geo Technologies  X  Mason Land Surveys Limited  SEPRET (Société des Etudes de Projets et Réalisation des Travaux)  Basic level  Derinsu Underwater Engineering Ltd.  Global Survey  Thomson-Reuters  Regional level  Cameroon Engineering  x  Concord Surveying Works Co.  Coordinates Magazines  Geo:connexion  Institut Cartogràfic de Catalunya  ORBITS Engineering Firm  8/25	X
KQ Geo Technologies x  Mason Land Surveys Limited  SEPRET (Société des Etudes de Projets et Réalisation des Travaux)  Basic level  Derinsu Underwater Engineering Ltd.  Global Survey  Thomson-Reuters  Regional level  Cameroon Engineering x  Concord Surveying Works Co.  Coordinates Magazines  Geo:connexion  Institut Cartogràfic de Catalunya  ORBITS Engineering Firm	
Mason Land Surveys Limited  SEPRET (Société des Etudes de Projets et Réalisation des Travaux)  Basic level  Derinsu Underwater Engineering Ltd.  Global Survey  Thomson-Reuters  Regional level  Cameroon Engineering x  Concord Surveying Works Co.  Coordinates Magazines  Geo:connexion  Institut Cartogràfic de Catalunya  ORBITS Engineering Firm	
Basic level  Derinsu Underwater Engineering Ltd. Global Survey Thomson-Reuters Regional level  Cameroon Engineering & x Concord Surveying Works Co.  Coordinates Magazines Geo:connexion Institut Cartogràfic de Catalunya ORBITS Engineering Firm	X
Basic level  Derinsu Underwater Engineering Ltd. Global Survey  Thomson-Reuters  Regional level  Cameroon Engineering x  Concord Surveying Works Co.  Coordinates Magazines  Geo:connexion  Institut Cartogràfic de Catalunya  ORBITS Engineering Firm	X
Derinsu Underwater Engineering Ltd.  Global Survey Thomson-Reuters  Regional level Cameroon Engineering x  Concord Surveying Works Co.  Coordinates Magazines Geo:connexion Institut Cartogràfic de Catalunya  ORBITS Engineering Firm	X
Global Survey Thomson-Reuters  Regional level  Cameroon Engineering x  Concord Surveying Works Co.  Coordinates Magazines  Geo:connexion  Institut Cartogràfic de Catalunya  ORBITS Engineering Firm  8/25	X
Thomson-Reuters  Regional level  Cameroon Engineering x  Concord Surveying Works Co.  Coordinates Magazines  Geo:connexion  Institut Cartogràfic de Catalunya  ORBITS Engineering Firm  8/25	X
Regional level  Cameroon Engineering x  Concord Surveying Works Co.  Coordinates Magazines  Geo:connexion  Institut Cartogràfic de Catalunya  ORBITS Engineering Firm	X
Cameroon Engineering x Concord Surveying Works Co. Coordinates Magazines Geo:connexion Institut Cartogràfic de Catalunya ORBITS Engineering Firm	X
Concord Surveying Works Co. Coordinates Magazines Geo:connexion Institut Cartogràfic de Catalunya ORBITS Engineering Firm	X
Coordinates Magazines Geo:connexion Institut Cartogràfic de Catalunya ORBITS Engineering Firm  8/25	
Geo:connexion Institut Cartogràfic de Catalunya ORBITS Engineering Firm  8/25	
Institut Cartogràfic de Catalunya ORBITS Engineering Firm  8/25	
ORBITS Engineering Firm  8/25	
8/25	
	-
TOMOD A DAY DDECIDENTEC	8/25
HONORARY PRESIDENTS	
Juha Talvitie x	X
Robert W. Foster x	X
Stig Enemark x	X
HONORARY MEMBERS	
Jerome Ives x	X
Jürg Kaufmann x	X
Paul van der Molen x	X
Helge Onsrud x	X
COMMISSION CHAIRS 2011-2014	
Commission 1 – Leonie Newnham x	X
Commission 2 – Steven Frank x	X
Commission 3 – Yerach Doytsher x	X
Commission 4 – Michael Sutherland x	X
Commission 5 – Mikael Lilje x	X
Commission 6 – Gethin W. Roberts x	X
Commission 7 – Daniel Roberge x	X
Commission 8 – Wafula Nabutola x	X
Commission 9 – Frances Plimmer x	X
Commission 10 – Robert Šinkner x	Х
PERMANENT INSTITUTIONS	
International Office of Cadastre and Land Records (OICRF) – Christiaan	
Lemmen	X
International Institution for the History of Surveying and Measurement,	
Permanent Institution of FIG – Jan de Graeve x	X

FIG FOUNDATION – President John Hohol	X	X
FIG COUNCIL		
President CheeHai Teo	X	Х
Vice President Dalal S. Alnaggar	X	X
Vice President Iain Greenway	X	Х
Vice President Chryssy A. Potsiou	X	X
Vice President Rudolf Staiger	X	X

# Member associations having unpaid membership fees for 2011 and earlier and that are not allowed to vote at the General Assembly in Rome in May 2012 unless these arrears will be paid

# Situation 10 May 2012

Country	Member association	2011	2010	2009	Totally owed
Albania	Albania Association of Geodesy	645,00	313,50		958,50
Algeria	Ordre des Géomètres-Experts Fonciers	1.625,40	1.580,04		3.205,44
Argentina	Federación Argentina de Agrimensores	302,52			302,52
Benin	Ordre des Geometres Experts du Benin	129,00			129,00
Botswana	Botswana Surveying and Mapping Association	98,90	96,14	350,00	545,04
Brazil	Sociedade Brasileira de Cartografia, Geodésia, Fotogrametria e Sensoriamento Remoto	498,80	484,88		983,68
Costa Rica	Colegio de Ingenieros Topógrafos de Costa Rica	129,01	50,52		179,53
Ethiopia	Ethiopian Surveying Professionals Association (ESPA)	1.120,15	512,05		1.632,20
France	Association Française de Topographie AFT	1.274,90			1.274,90
Ghana	Ghana Institution of Surveyors	1.225,50	1.191,30		2.416,80
Greece	Technical Chamber of Greece	13.213,90			13.213,90
Greece	Hellenic Association of Rural and Surveying Engineers	2.021,00			2.021,00
Hong Kong SAR, China	The Hong Kong Institution of Engineering Surveyors	1.655,28	44,36		1.699,64
Iran	Iranian Society of Surveyors (ISS)	4.300,00	2.125,00		6.425,00
Ireland	The Society of Chartered Surveyors	8.997,75			8.997,75
Latvia	Latvian Association of Surveyors LMB	344,00	569,95		913,95
Niger	AGEN Association des Géomètres- Experts du Niger	107,50	104,50	104,50	316,50
Phillippines	Geodetic Engineers of the Philippines, Inc.	1.100,36			1.100,36
Puerto Rico	Colegio de Ingenieros y Agrimensores de Puerto Rico	2.198,96			2.198,96
Sri Lanka	Surveyors' Inst. of Sri Lanka	434,30	422,18	13,38	869,86
Syria	Order of Syrian Engineers and Architects / OSEA	430,00	26,68		456,68
Turkey	Chamber of Surveying Engineers of Turkey	5.376,00			5.376,00
Ukraine	Ukrainian Society of Geodesy and Cartography	449,35			449,35



 $35^{\rm th}$  GENERAL ASSEMBLY  $6^{\rm th}$  &  $10^{\rm th}$  May 2012 Salone dei Cavalieri 3 & 4, Rome Cavalieri, Rome, Italy

Knowing to

Manage the territory
Protect the environment
Evaluate the cultural heritage



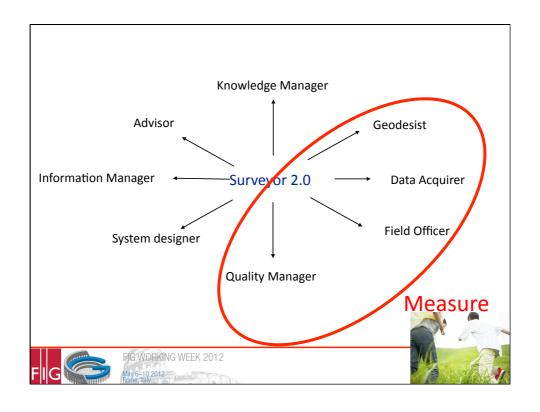
Informed & Sustainable Decisions & Actions

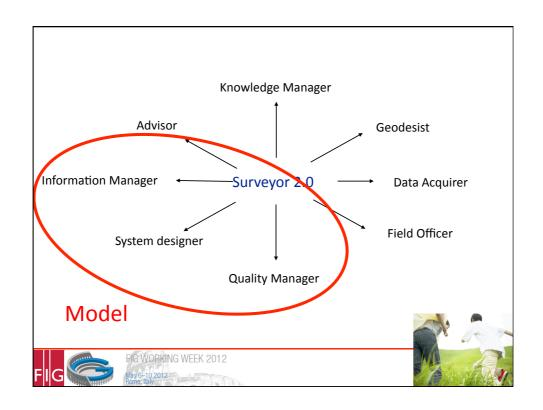
"Like water, this rising tide of data can be viewed as an abundant, vital and necessary resource. With enough preparation, we should be able to tap into that reservoir and ride the wave - by utilising new ways to channel raw data into meaningful information. That information, in turn, can then become the knowledge"

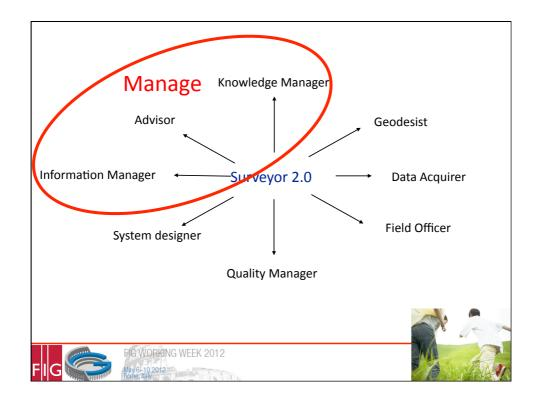
(Les Alberthal [alb95])


















GGIM has a vision to migrate to a paradigm of managing all information spatially

- 5. International geospatial information societies at the Forum affirmed their commitment, and together with the academia, pledged to use their collective professional expertise, research and development capacities to help realize the vision and goal of UN-GGIM of building sustainable geospatial information infrastructure at national, regional, and global levels and of enhanced cooperation in the generation, dissemination and sharing of geospatial information.
- 6. The Forum recognized the important role of international geospatial information societies and standards setting organizations and welcomed their contributions. Countries voiced their support and desire to fully collaborate with these societies and organizations. In this context, UN-GGIM could play an important role to act as a coordinating body providing overall guidance and direction.
- 7. The Forum recognized that the geospatial industry is a key partner in global geospatial information community. The dialogue with industry partners noted the importance of continuing the dialogue between governments and industry under the umbrella of UN-GGIM. The private sector could respond faster to the market place and identify appropriate technological solutions, as we moved from a paradigm of management of geospatial information to the management of all kinds of information geospatially.



FIG WORKING WEEK 2012







#### UNRCC-PCGIAF

Kuala Lumpur Declaration on Spatially Enabled Government and Society, 2012

Resolve to fully support the initiative of the United Nations to implement global mechanisms to foster geospatial information management among the Member States, international organizations, and the private sector, and in this regard to make every effort to:

- enhance national efforts including investments towards the managing of all information spatially and the realizing of spatially enabled governments and societies with a focus on citizens and users;
- confirm the importance of governance and legislative frameworks and the need for legislative interoperability;
- confirm the importance of authoritative and assured data and information, encourage the incorporation of volunteered information, develop enabling platforms by locating, connecting and delivering information from different scales, purposes and origins;









#### UNRCC-PCGIAP

Kuala Lumpur Declaration on Spatially Enabled Government and Society, 2012

- confirm the importance of common geodetic reference frameworks, positioning and network infrastructures;
- avail resources to invest, manage and sustain the capture, collection and collation of fundamental data and information and to reduce duplication in these efforts;
- build and use common standards and frameworks to ensure interoperability;
- enhance institutional arrangements and stakeholder collaborations; and
- improve returns on investment through better coordination, use and reuse of data, information and systems and to enhance innovation and productivity.



FIG WORKING WEEK 2012





#### **VOLUNTARY GUIDELINES**

CFS-LED INTERGOVERNMENTAL NEGOTIATIONS

The Final Draft of the Voluntary Guidelines is now available in: English I español I français I русский I 中国的

Final Letter by the Chair of the Open-Ended Working Group: English

The Voluntary Guidelines will be considered for endorsement during the 38th Special Session of CFS in Rome on 11 May.

The intergovernmental negotiations on the Voluntary Guidelines on the Governance of Tenure of Land, Fisheries and Forests in the context of National Food Security have been successfully finalized on Friday 9 March 2012. About 96 member countries along with civil society organizations, UN agencies and other international organizations, farmers associations, and private sector representatives took part in three rounds of negotiations led by an Open Ended Working Group of the Committee on World Food Security (CFS). The final round of negotiations was held at FAO's headquarters in Rome 5-9 March. The negotiations took place in a positive, constructive and inclusive atmosphere and a great sense of ownership was felt by all participants.

As a next step the Voluntary Guidelines will be considered for final endorsement during the 38th Special Session of CFS in Rome on 11 May. Upon the endorsement, the focus will shift to the implementation of the Voluntary Guidelines.







#### **VOLUNTARY GUIDELINES**

CFS-LED INTERGOVERNMENTAL NEGOTIATIONS

The Final Draft of the Voluntary Guidelines is now available in: English I español I français I русский I 中国的

Final Letter by the Chair of the Open-Ended Working Group: English

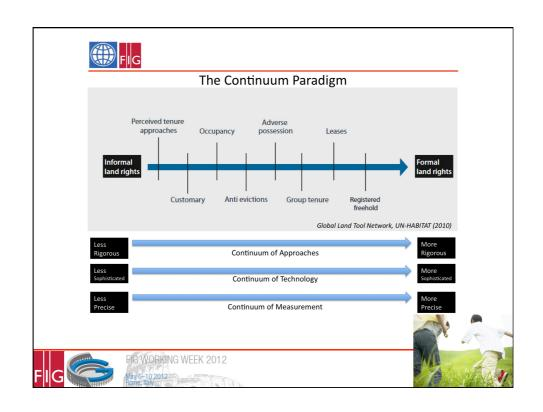
The Voluntary Guidelines will be considered for endorsement during the 38th Special Session of CFS in Rome on 11 May.

The intergovernmental negotiations on the Voluntary Guidelines on the Governance of Tenure of Land, Fisheries and Forests in the context of National Food Security have been successfully finalized on Friday 9 March 2012. About 96 member countries along with civil society organizations, UN agencies and other international organizations, farmers associations, and private sector representatives took part in three rounds of negotiations led by an Open Ended Working Group of the committee on world Food Security (CFS). The final round of negotiations was held at FAO's headquarters in Rome 5-9 March. The negotiations took place in a positive, constructive and inclusive atmosphere and a great sense of ownership was felt by all participants.

As a next step the Voluntary Guidelines will be considered for final endorsement during the 38th Special Session of CFS in Rome on 11 May Upon the endorsement, the focus will shift to the implementation of the Voluntary Guidelines.











#### The Next Paradigm

#### Spatially enabled Governments and Societies for Sustainable Land Administration and Management

This will require structural changes in the institutional, legislative and professional domains to allow this next paradigm to be successfully and quickly implemented.

In addition, this will require embracing Open Standards; Interoperability (systems, institutional and legislative); culture of collaboration and sharing; avoiding duplication (map once – use multiple times); encourage the incorporation of volunteered information; develop enabling platforms by locating, connecting and delivering information from different scales, purposes and origins.



FIG WORKING WEEK 2012

#### Land Administration Domain Model

#### Components

- Parties (green)
- RRRs (yellow)
- Spatial Units (blue)
- Surveying (pink)
- Mapping (violet)

RRR may include all land rights

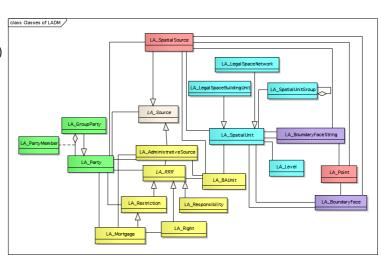
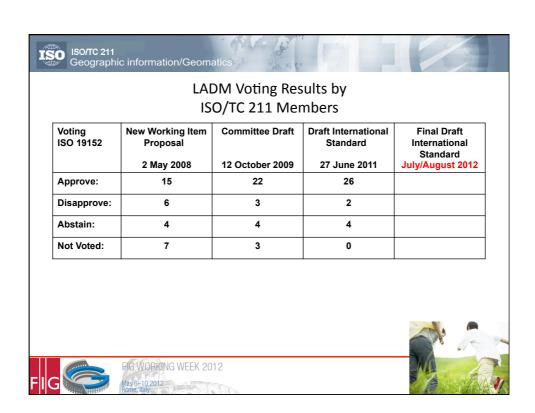
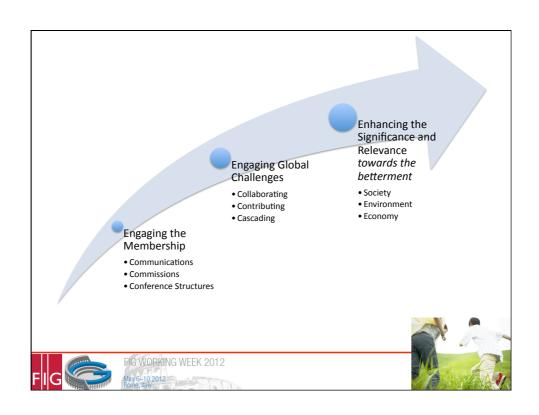




FIG WORKING WEEK 2012



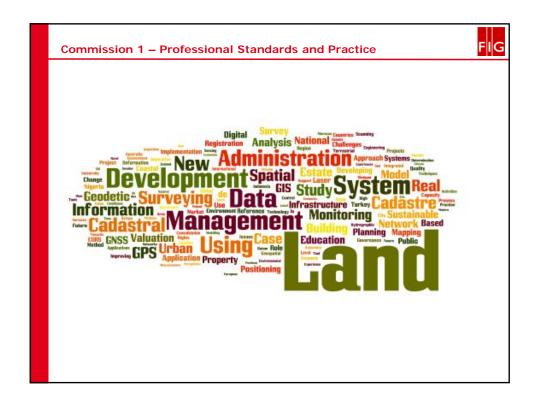


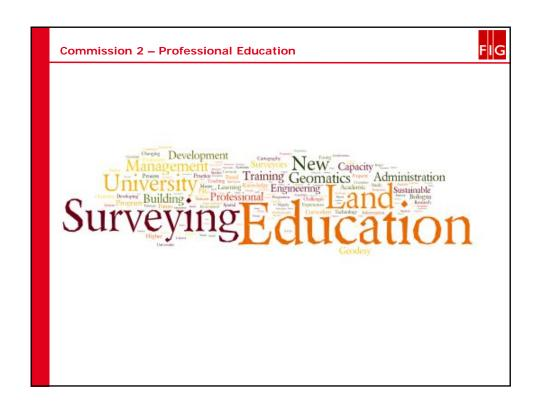


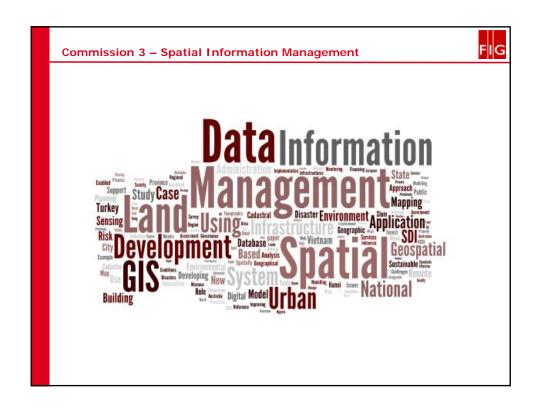
# **Commission-Overview**


Working Week 2012

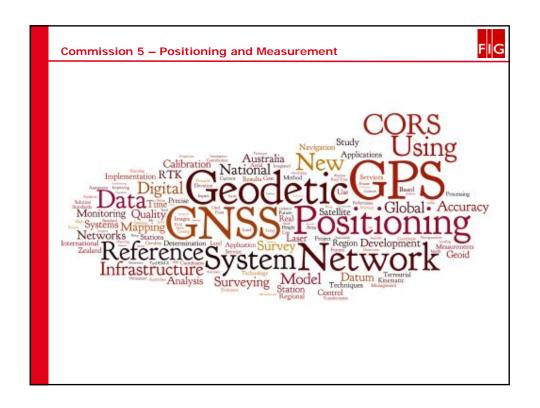
Rome




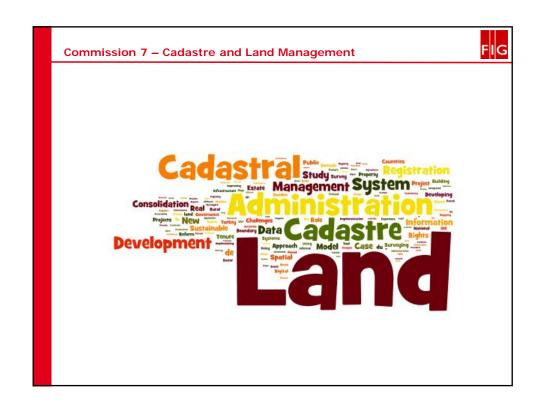





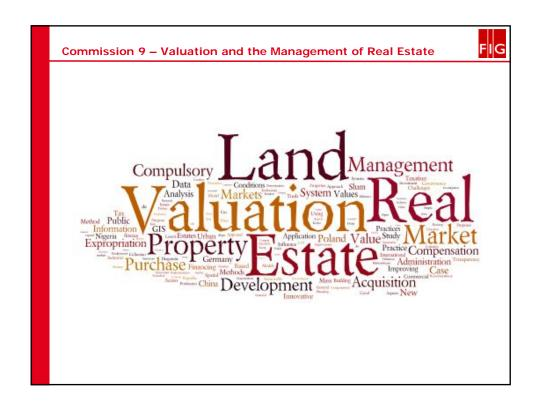





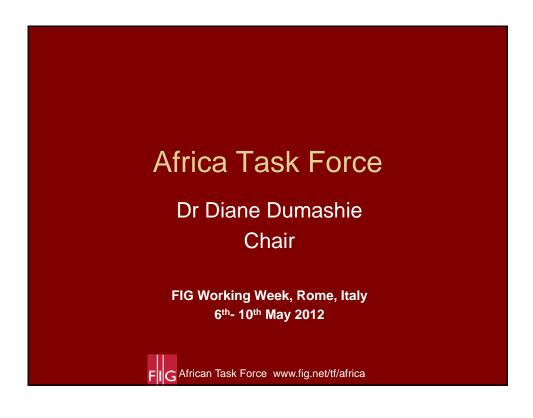


















# **Why- Engage & Attract**



Key Focus 2011:

#### For:

 Sub-Saharan Africa Land Professional Institutions

#### By

 Devising innovative ways to engage with, and attract Young people and Women into the Survey Profession

#### How?

- Do our Associations demonstrate societal contribution? and
- Can we make our profession a first Choice Career?



# What - We Have Done



- Workshop 60 attendees over 2 days
- Focus: Resilience of our profession,
- Documented: Briefing, PPT, Ideas, Tool drafting, Proceedings, Review & Design, Engagement, and
- Tool Box to be launched at Roundtable during this WW

FIGAfrican Task Force www.fig.net/tf/africa





# 2012 Roundtable

- When: Monday @ 09.00 (S.Giorgio)
- What: View, critique the Cape Town tool box
- Why: To finalise & circulate to African members associations (hard copy and download from web)
- Strategic Alliance: GLTN/ATF Cape Town Training at 8am- breakfast snack meeting (S Stefanc)
   African Task Force www.fig.net/tf/africa

# Futures: Environment Strategic Foresight

Year Ahead- 22<sup>nd</sup>/ 23<sup>rd</sup> October 2012

- Venue: Accra, Ghana West Africa
- Liaising with:
  - Ghana Institute of Surveyors (GhIS),
     President Daniel Kyere
- Participants, up to 60 & will need to state their interest end June 2012
- 3<sup>rd</sup> Tool Launch: Abuja 2013



# Keeping in Touch

- WWW.fig.net/tf/africa
  - Email alerts
- Chair: Dr D Dumashie
- ddd@dumashie.co.uk





International Federation of Surveyors Fédération Internationale des Géomètres International Vereinigung der Vermessungsingenieure

# FIG Task Force on Property and Housing





FIG WW, 6-10 May 2012, Rome

Knowing to Manage the territory, Protect the environment, Evaluate the cultural heritage

#### **Objectives**

- Perspectives on the real estate economy
- Sustainable real estate markets
- Sustainable housing and housing rights
- Affordable planning
- Affordable housing





#### FIG WW Rome

TS03J Task Force on Property and Housing I Monday, 7 May 16:00-17:30

#### Speakers:

Raymond Chan, Winrich Voss, Collins Kowuor, Junping (Patric) Liao, Bruno Razza

TS09K Task Force on Property and Housing II Wednesday, 9 May 16:00-17:30

#### **Speakers:**

Helge Onsrud, Chryssy Potsiou/ Ifigenie Bulaka, Panos Lolonis, Kestutis Sabaliauskas, Yaacoub Saade, Aliona Scutelnic

#### **Future Action Plan**

➤ Joint FIG Task Force/ Com3/UNECE WPLA Conference on the topic:



# Informal Development, Property and Housing: Legalization and Progress

10 – 14 December 2012

- Supported by UN ECE CHLM & FIG Com10, Com9
- The Workshop will be hosted by the Technical Chamber of Greece, Syntagma Square, **Athens**, Greece.







#### **Documents**

- The Agenda of the General Assembly contains the report from the WG on Voting Rights at Item 13.
- It consists of:
  - the report of the Chair summarising the input of the WG members
  - an abbreviated report on the history of the statutes (Henning Elmstrøm)
    - · full version available on the FIG website
  - a report on participation in FIG GAs (Maria João Henriques, Portugal)

Platinum sponsors:



Trimble.





#### **Recommendation from the Working Group**

- · There are strongly held views amongst the members;
- · these views are divergent;
- this divergence is likely to reflect the views of the wider membership.
- Any solution to the question will necessarily involve compromise.
- In the discussions so far a willingness to compromise has not been evident.
- Therefore there is has no recommendation from the WG.

Platinum sponsors:









### The Chair's report summarises options identified by the WG:

- One member one vote (the current method)
- One country one vote (the previous method)
- Weighted voting based on member membership numbers
  - there are a number of possibilities within this option e.g. 2, 3 or 5 levels
- World zones
- Population-based voting (implies voting by countries)

Platinum sponsors:



Trimble.





#### A solution?

- Any conclusion to this debate that involves a change must be for the greater good of FIG,
- · it must benefit its administration, management and/or work,
- any proposal for change should clearly demonstrate the benefits that will accrue to the Federation,
- and must be relatively simple to understand and to operate.

Platinum sponsors:







#### There appear to be two issues:

- 1. whether voting is by members or by countries.
- 2. whether FIG should adopt a weighted or proportional system of allocating the number of votes to those entitled to vote.
- It seems that these can be taken as two separate issues.
- Taking them separately may expedite the process.

Platinum sponsors:



Trimble.





#### Secondary issues

- It has been suggested (but not debated) that the duty of allocating Working Weeks and Congresses should be transferred from the General Assembly to the Council.
  - this does not require amendment of the statutes.
- It has been suggested that the 2<sup>nd</sup> session of the GA not be held at the very end
  of the Working Week when some delegates have to leave before the end of the
  session to meet international flight connections.
  - this also does not need amendment of the statutes, but a resolution of the GA

Platinum sponsors:











# Number of votes

One per Country / Organization ? or Sliding scale





Henning Elmstrøm

# If a sliding scale is preferred



Many options:

Number of members

0-999 1

1000-1999 2

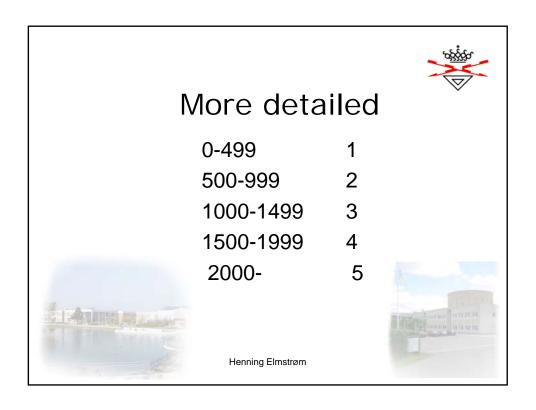
2000-2999 3

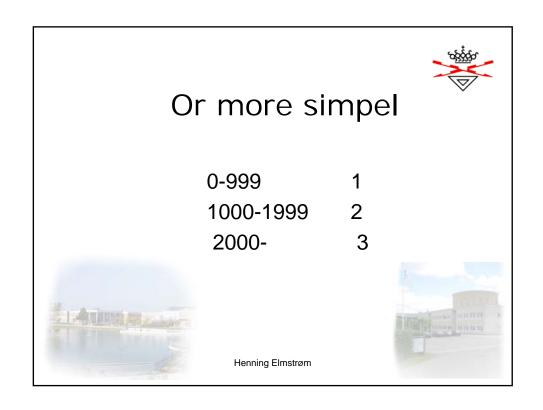
3000- 4

Hennir



Henning Elmstrøm









# **Finance Report**

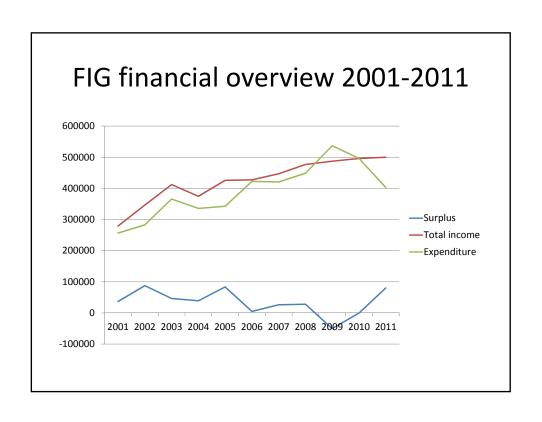
#### Iain Greenway, Vice President

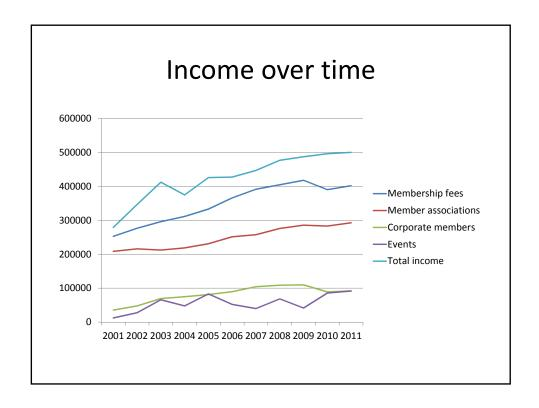
FIG General Assembly 6 May 2012, Rome, Italy

# This presentation

- Overall financial situation in 2011
  - Adopt audited accounts (16 A)
- Membership Association subscriptions 2014 (17)
- Budgets for 2012-15 (16 C)

# Overall situation and trends





# Financial performance 2011 (1)

- Subs income largely in line with budget but increased write offs (expulsions/ resignations)
- Additional income from handling WW registrations (but additional costs also)
- Admin costs in line with budget and €15k
   below 2010 office restructuring
- Council costs also tightly controlled, esp.
   Travel
- Surplus on regular activity €55k more than budgeted

# Financial performance 2011 (2)

- Financially successful WW
- Increased support to Commissions/ TFs
- Annex B to GA finance paper summary 2010 and 2011 results.xls

# 2011 Accounts

Annex A - FIG 2011.pdf

# 2011 accounts

- Annex 16A
- Auditors' opinion true and fair view
- Surplus for the year on ordinary activity of €80,020
- Subscription arrears at year end of €98,185
   (2010 €110,224) hard work by staff members can help
- Motion: that the GA adopts the audited accounts for 2011

Subscriptions – item 17

### **Subscriptions**

- Maximum level from 2010 5,500 members
- Minimum level from 2010 the greater of 20 members and €50
- 2014 no change proposed

### Proposed 2014 subscriptions

<u>Year</u>	Per capita fee	Minimum fee	Maximum fee
2013	4.48 €per member up to a maximum of 5,500 members.  Member associations from countries listed by the World Bank as lowincome economies or lower-middleincome economies shall pay 2.15 € per member up to a maximum of 5,500 members.	20 members or 50 € (whichever is greater)	5,500 members (24,640 €)
2014	4.48 €per member up to a maximum of 5,500 members  Member associations from countries listed by the World Bank as lowincome economies or lower-middleincome economies shall pay 2.24 € member up to a maximum of 5,500 members.	20 members or 50 € (whichever is greater)	5,500 members (24,640 €)

# Motion: that the GA approves the member association subscription rates for 2014

FIG budget 2012-15

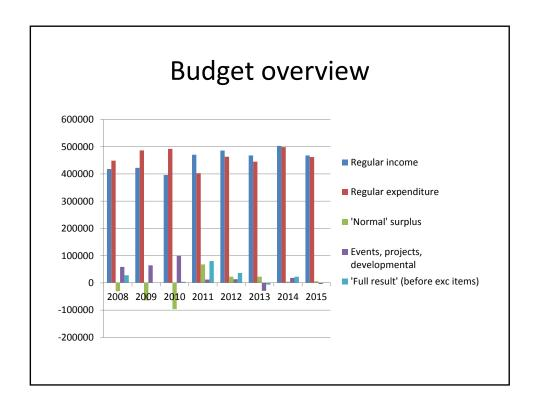
Annex C to GA finance paper - 2012-15 budgets.xls

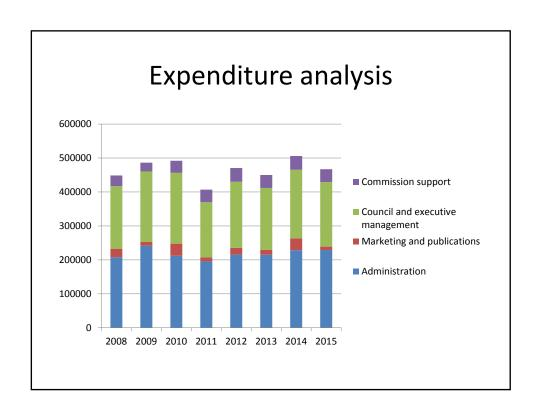
### Key measures

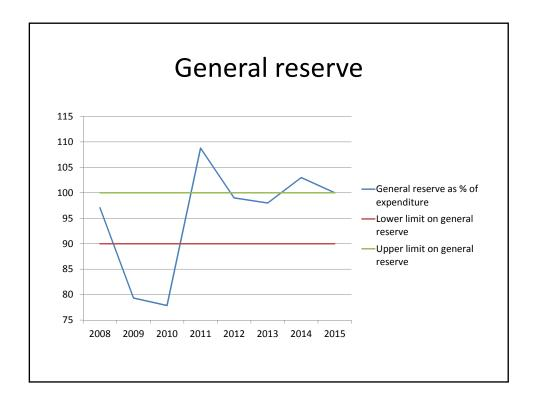
- Regular income exceeds regular expenditure each year
- An overall surplus is returned over the 4-year period
- General reserve is 90-100% of regular annual expenditure [using 4-year averaging of expenditure]

### Key issues 2012-15

- Membership assumed generally stable (some withdrawals, some new – not without risk)
- Office staffing and activities remaining stable (continuing need for bookkeeping activity)
- Developmental expenditure only committed when it is clear that it is available
- Income from events a vital element
- Web site developments will be required
- Collection of subscription arrears/ write offs







### **Key points**

- Prudent budgeting and very tight financial controls in 2011
- Returned a surplus despite global financial situation
- Returned the reserves to (and slightly above) the agreed range
- The forward budget
  - Is realistic
  - Continues the financial stability of FIG
  - Maintains reserves back into the approved range
    - Whilst enabling developmental expenditure

Motion: that the GA endorses the FIG budget for 2012-2015







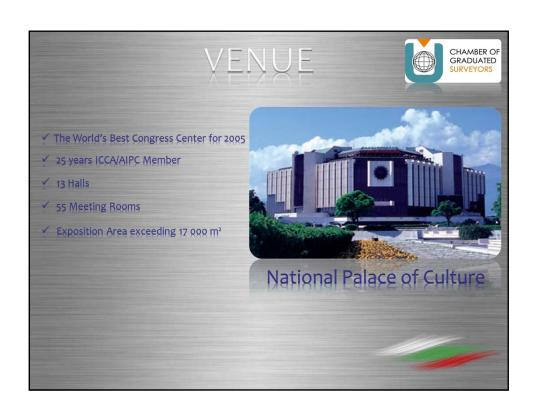






















### **CHRISTCHURCH**

## IS A VERSATILE CITY IN A BEAUTIFUL SURROUNDING

- from ocean to alps
- our people are the perfect hosts
- re-building a city after recent events

OPPORTUNITY FROM DISASTER
- SURVEYING THE CHALLENGES



## OPPORTUNITY FROM DISASTER - SURVEYING THE CHALLENGES

Commission	Area of interest in Christchurch 2016
1	Professionals responding to a major public emergency
2	Professional Education
3	<ul> <li>Dynamic modelling of spatial data (incl. cadastre)</li> <li>GIS role in spatial planning</li> <li>Role of imagery in response &amp; recovery</li> </ul>
4	<ul> <li>Sea floor &amp; tidal zone changes (uplift)</li> <li>Impact on tidal records</li> </ul>
5	Geodetic network rebuild     Determination of deformation     Dynamic modelling
6	<ul> <li>Location of affected services</li> <li>Design &amp; set-out of utilities, buildings, earthquake protection</li> <li>Geotechnical assessment of site hazards</li> </ul>



# OPPORTUNITY FROM DISASTER - SURVEYING THE CHALLENGES

Commission	Area of interest in Christchurch 2016
7	Definition of moved and distorted boundaries     Maintenance & update of the spatial cadastre     Crown acquisition of damaged properties
8	<ul> <li>Emergency rebuild planning for the city</li> <li>Re-housing of affected populations</li> <li>Planning for a more resilient city</li> </ul>
9	<ul> <li>Large scale impact on property valuations</li> <li>Sensitivity to building &amp; ground hazards</li> <li>Portfolio of Crown-acquired residential property</li> </ul>
10	<ul> <li>Rebuild of the city</li> <li>Earthquake protection for buildings</li> <li>Site hazard mitigation</li> <li>Reinsurance</li> </ul>

### CHRISTCHURCH CONVENTION CENTRE

**Proposed Venue** 

- Brand new \$120 million reconstruction
- State of the art, green building and landscape design
- Flexible floor space for up to 2,500 delegates
- Conferences, exhibition and tradeshows




### CHRISTCHURCH CBS ARENA

Alternative Venue

- Simple design with flexible conference areas
- Plenary, Breakout areas and Exhibition space
- 4000sqm flat floor space with excellent catering facilities
- Just 10 minutes from the central business district










### **ACCOMMODATION**

Christchurch offers a wide range of options



- all within 15 minutes of venues
- average 4 or 3 star hotels EURO 95.00 NZ\$150 per night
- 5 star Millennium Hotel EURO 185.00 NZ\$300 per night



# APRIL 2016 OPPORTUNITY FROM DISASTER - SURVEYING THE CHALLENGES

- FIG General Assembly
- A full technical programme covering the broad spectrum of FIG Commissions
- Technical tours of
  - Earthquake affected areas
  - Innovative and sustainable CBD rebuild programme
  - World class Urban Design examples
  - Residential rebuild/land development projects
  - Upgraded port and infrastructure facilities



### FINANCES FIG 2016

- Registered delegates (600, 700, 800) conservative estimate
- Budget returns a surplus to NZIS & FIG
- New Zealand economy financially secure
- Our risk is minimal



# FULL SOCIAL PROGRAMME

Fabulous New Zealand Experiences

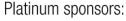
- Conference Dinner
- FIG Foundation Dinner
- Comprehensive Partners Programme
  - Restaurant & vineyard tours
  - Thermal pools & spa treatments
  - Whale watching & swimming with dolphins
  - Maori cultural experiences





### The Presidents Meeting (Item 21) recommends that:


- 1) the voting system be changed;
- 2) that the right to vote remains with members associations;
- 3) that a sliding scale of voting, relative to association's membership numbers, be adopted;
- 4) that Council prepare a proposal (and after consultation with the members) to be adopted no later than at the 1<sup>st</sup> session and to be used at the 2<sup>nd</sup> session of the General Assembly at Kuala Lumpur in 2014.













### **URUGUAY**

<u>Location:</u> in the Southern Cone of South America – neighboring countries: Brazil to the North and Northeast - Argentina to the West - the River Plate and Atlantic Ocean in the South and South East, with 300 km of golden beaches coastline.



<u>Nice country of Latin America</u>: Political stability, development and investment opportunities have enabled this.









### **ACCESS**

#### **BY AIR**

Major airlines - American Airlines, Iberia, COPA, Lan, Pluna, Tam, Gol, TACA, Aerolineas Argentinas serve Montevideo International Airport (named Carrasco).

#### **BY SEA**

Ferries travel daily between Buenos Aires and Colonia (50' plus 2 hrs by bus to Montevideo bus terminal centrally located in town). Direct port to port ferries run also daily between Buenos Aires and Montevideo (2hrs 45')











### **GENERAL INFORMATION**

Population: 3.360.000 inhabitants.

*Area*: 176.212 km2

• A SMALL SCALE COUNTRY - no mountains and free of natural disasters

• A WELL CONNECTED COUNTRY – internet broad band ("one laptop per child" program and other facilities implemented for population)

• A HEALTHY COUNTRY - no special vaccinations required – no epidemics



- •Inter American Development Bank
- •ALADI (Latin American Association for Integration)
- •ICCA America's Office (International Conference and Congress Association)

•lbero-American Postal Union and many others





### GENERAL INFORMATION











#### - POLITICAL SYSTEM

Democratic political system with presidential and parliamentary elections every five years.

- LANGUAGE: Spanish being the official language, but English is widely spoken, being taught at schools as a second language.

- OFFICIAL TIME: GMT -4

- ELECTRICITY: CA 220 v 50 Hertz

- WEATHER IN NOVEMBER – SPRING SEASON Temperature ranges between 15 C and 25 C

- CREDIT CARDS Visa, Mastercard, AMEX are accepted at most hotels, restaurants and shops.

### **OUR CULTURE**

#### **OUR MUSIC:**

- TANGO
- CANDOMBE AFRO-AMERICAN MUSIC
- FOLK MUSIC











### **PLACES TO VISIT**

- COLONIA: First city founded in Uruguay by the Portuguese in 1630 and Declared of World Heritage by UNESCO in 1986, west of Montevideo and just one hour away from Buenos Aires by ferry.
- PUNTA DEL ESTE: main touristic resort in South America on the Atlantic coast to the east of Montevideo, on the Atlantic coastline.
- **FARMS:** typical farms featuring the gaucho style and farm production.













### **INFORMATION:**

### FIG OFFICE



### Visit the website for info on:

- Agenda
- Registration costs
- Social activities
- Sponsorship Opportunities

www.fig.net/uruguay

